MINUTES OF MEETING OF BOARD OF DIRECTORS FEBRUARY 20, 2020

THE STATE OF TEXAS	§
COUNTY OF HARRIS	§
HARRIS COUNTY MUNICIPAL UTILITY DISTRICT NO. 132	§

The Board of Directors (the "Board") of Harris County Municipal Utility District No. 132 (the "District") met in regular session, open to the public, at the Atascocita Fire Department, 18425 Timber Forest Dr., Humble, Texas 77346, on February 20, 2020 at 6:00 p.m.; whereupon the roll was called of the Board, to-wit:

Tim Stine, President
Don House, Vice President
Jerrel Holder, Secretary
Michael Whitaker, Assistant Secretary
Gregg Mielke, Assistant Secretary

All members of the Board were present, except Director Holder. Also attending all or parts of the meeting were Mr. Nick Bailey of BGE, Inc. ("BGE"), engineers for the District; Ms. Lina Loaiza of Bob Leared Interests, Tax Assessor and Collector for the District; Ms. Karrie Kay of Myrtle Cruz, Inc. ("MCI"), bookkeepers for the District; Mr. Allen Jenkins and Mr. Todd Burrer of Inframark ("Inframark"), operator of the District's facilities; Mr. Bob Thomas of ROW Management, LLC; Mr. Shane Stuckey and Mr. Dillion Fulvio of Stuckey's LLC ("Stuckey's"); and Ms. Kathleen Ellison and Ms. Jane Maher of Norton Rose Fulbright US LLP ("NRF"), attorneys for the District.

Call to Order. The President called the meeting to order in accordance with notice posted pursuant to law, copies of certificates of posting of which are attached hereto as *Exhibit "A"*, and the following business was transacted:

- 1. **Public Comments**. There were no comments.
- 2. **Minutes.** Proposed minutes of the regular meeting of January 16, 2020, previously distributed to the Board, were presented for approval. Upon motion by Director House, seconded by Director Whitaker, after full discussion and the question being put to the Board, the Board voted unanimously to approve the minutes of the meeting of January 16, 2020.
- 3. **Review Tax Collector's Report and authorize payment of certain bills.** The President recognized Ms. Loaiza, who presented the Tax Assessor and Collector's Report, previously distributed to the Board, a copy of which is attached hereto as *Exhibit B.* She reported that 94.7% of the District's 2019 taxes has been collected to date.

Upon motion by Director House, seconded by Director Mielke, after full discussion and the question being put to the Board, the Board voted unanimously to approve the Tax Assessor and Collector's Report and to authorize payment of check numbers 1500 through 1514 from the Tax Account to the persons, in the amounts, and for the purposes stated in the report.

4. **Review Bookkeeper's Report, authorize payment of bills and approve Investment Report.** The President recognized Ms. Kay, who reviewed the Bookkeeper's Report as of February 20, 2020, the Investment Report, and the Deposit Collateral Report, previously distributed to the Board and attached as *Exhibit C*.

Upon motion by Director House, seconded by Director Whitaker, after full discussion and the question being put to the Board, the Board voted unanimously to accept the Bookkeeper's Report and to authorize payment of check numbers 10600, 10625 through 10654 from the Operating Account to the persons, in the amounts, and for the purposes stated therein.

5. Review Operations Report and authorize District maintenance and termination of delinquent account. The President recognized Mr. Jenkins, who reviewed the Operations Reports for January 2020, a copy of which is attached as *Exhibit D*. He reported a 88.3% accountability for the period December 27, 2019 through January 24, 2020. Mr. Jenkins reviewed the Major Maintenance Summary for January 2020.

Mr. Jenkins reported that the Texas Commission on Environmental Quality ("TCEQ") is currently requesting proof that it approved various interconnects the District has with other districts. He said that information may not be available and he is waiting on a letter from the TCEQ regarding next steps.

Mr. Jenkins said he received some electronic meters. He presented a sample mailer regarding switching to smart meters, a copy of which is attached hereto as *Exhibit E*. He noted that Inframark will distribute door hangers along with mailers and that the cost is approximately \$500. Discussion ensued. It was consensus of the Board to authorize Inframark to distribute door hangers and mailers.

Mr. Jenkins reviewed the delinquent list. He reported that 98 letters were mailed, 30 delinquent tags were hung, and four accounts were disconnected for non-payment. He requested authorization to turn one account over to Collections Unlimited of Texas in the total of \$124.62.

The President presented and reviewed an email packet from a customer regarding a disruption in water service, a copy of which is attached hereto as *Exhibit F*. Mr. Burrer stated that the disruption in service was due to a collection of failures, including the fact that Inframark did not attend the preconstruction meeting for the interconnect project with Harris County Municipal Utility District No. 151 ("HCMUD No. 151"), miscommunication between the contractor, DL Elliot, and Inframark during the construction, and turning off the wrong valve. Discussion ensued. The President proposed that Inframark identify all valves and survey them quarterly. The Board discussed Inframark sending a letter to the residents that were affected by the disruption. Mr. Burrer stated that he would draft a letter and send to NRF for review before distribution.

Upon motion by Director Whitaker, seconded by Director House, after full discussion and the question being put to the Board, the Board voted unanimously: (1) to approve the Operations Report; (2) to approve termination of the delinquent accounts in accordance with the terms of the District's Rate Order; and (3) to turn one account totaling \$124.62 over to Collections Unlimited of Texas for collection.

6. Review Engineer's Report, authorize necessary capital projects and authorize capacity commitments. The President recognized Mr. Bailey, who presented to and reviewed with the Board the Engineer's Report, a copy of which is attached hereto as *Exhibit G*.

Mr. Bailey reviewed the Capital Improvement Plan ("CIP"), a copy of which is attached hereto as *Exhibit H*. He stated that the CIP provided last year shows the rehabilitation of Lift Stations No. 2 and No. 3 as projects for the fiscal years ending 2020 and 2021. He stated that BGE recommends combining them both into one project. He noted that BGE will provide a

proposal at the next meeting.

Mr. Bailey reported that for the Water Plant No. 2 West Discharge Line, the construction is complete and all punchlist items from the final inspection have been taken care of. He recommended payment of Pay Estimate No. 3 & Final in the amount of \$26,151.90. He noted that the approval from the City of Houston was contingent upon dedication of water line easements and release of existing 14' UE/AEs on the adjacent Rowland/Ballard tract, along with a replat of the tract to show the new easements. He stated that the replat of the Rowland/Ballard tract cannot be accomplished without replatting the District's water plant tract, a copy of which is attached hereto as *Exhibit H*, to include the southwest and southeast parcels that were added after the original site was platted. He presented a proposal for the replating of the water plant for \$19,000.

The President presented maps of the proposed waterline replacement phase II, a copy of which is attached hereto as *Exhibit I*. Discussion ensued. The President said that phase II of the project should be more compact and logical. Mr. Bailey said he would bring a new scope of work for the phase II waterline replacement to the next meeting.

The President recognized Mr. Stuckey, who presented to and reviewed with the Board the mowing and detention maintenance services report, a copy of which is attached hereto as *Exhibit J*. He presented a proposal in the amount of \$6,250 for the ditch rehab at South Rebawood and Atascocita Shores. Mr. Bailey also recommended payment of the invoice from Stuckey's in the amount of \$48,000 for the Point #5 pipe additions.

Upon motion by Director Mielke, seconded by Director Whitaker, after full discussion and the question being put to the Board, the Board voted unanimously to: (1) approve the Engineer's Report; (2) approve Pay Estimate No. 3 & Final to Android Construction Services in the amount of \$26,151.90 for the Water Plant No. 2 West Discharge Line; (3) approve the proposal from BGE for the replat of Water Plant No. 2 tract in the amount of \$19,000; (4) approve the proposal from Stuckey's for the ditch rehab at South Rebawood and Atascocita Shores in the amount of \$6,250; and (6) to approve the invoice from Stuckey's in the amount of \$48,000 for the Point #5 pipe additions.

- 7. Consider FM 1960 Widening issues, including payment for easement and agreements with Texas Department of Transportation. The President recognized Mr. Thomas, who provided an update on the easement acquisition for the widening of FM 1960. He stated that easements have been obtained from two property owners and payment for the easements had been included in the Bookkeeper's Report.
- Mr. Thomas asked for additional negotiating authority when negotiating with property owners to acquire easements. Mr. Thomas also recommended the Board retain CBRE Group, Inc. to appraise parcels where he cannot get a response from the owner. He said the appraisals were necessary to commence the condemnation process and the cost is \$3,500 per tract.

Ms. Ellison asked the Board to authorize execution of the Standard Utility Agreement with Texas Department of Transportation. She said the details of the exhibits were still being finalized but the body would not change. Discussion ensued. Ms. Ellison said that the TxDOT contractor would install the District's utilities.

Upon motion by Director House, seconded by Director Whitaker, after full discussion and the question being put to the Board, the Board voted unanimously to increase ROW

Management's negotiating authority, as discussed, to approve an agreement with CBRE Group, Inc., and to authorize execution of the Standard Utility Agreement with TxDOT.

- 8. **Report on AWBD winter conference.** There was no report.
- 9. Discuss and take action in connection with District communications and website and such other matters as may properly come before it. There was no report.
- 10. Discuss meeting location and take appropriate action, and such other matters as may properly come before it. The Board discussed the meeting location. The President proposed meeting at 3 p.m. at the Atascocita Fire Department. He stated that he would contact Director Holder regarding the meeting time.

THERE BEING NO FURTHER BUSINESS TO COME BEFORE THE BOARD, the meeting was adjourned.

* *

The above and foregoing minutes were passed and approved by the Board of Directors on March 19, 2020.

President, Board of Directors

ATTEST:

Secretary, Board of Directors

(DISTRICT SEAL)





HARRIS COUNTY MUNICIPAL UTILITY DISTRICT NO. 132

NOTICE

In accordance with chapter 551, Texas Government Code, and Section 49.063, Texas Water Code, both as amended, take notice that the Board of Directors of Harris County Municipal Utility District No. 132 will meet in regular session, open to the public, at the **Atascocita Fire Department**, 18425 Timber Forest Dr., Humble, TX 77346, at 6:00 p.m., on Thursday, February 20, 2020. At this meeting, the Board will consider the following matters:

- 1. Receive comments from the public (3 minutes maximum per person);
- 2. Approve minutes of meeting of January 16, 2020;
- 3. Approve Tax Assessor and Collector's Report and authorize payment of bills;
- 4. Approve Bookkeeper's Report, authorize payment of bills and any other District operating matters;
- 5. Approve Operations Report and authorize District maintenance and termination of delinquent accounts;
- 6. Approve Engineer's Report, authorize necessary capital projects, and authorize capacity commitments;
- 7. Consider FM 1960 Widening issues, including payment for easements and agreements with Texas Department of Transportation and contract with appraiser;
- 8. Report on AWBD winter conference;
- 9. Discuss and take action in connection with District communications and website;
- 10. Discuss meeting location and take appropriate action, and such other matters as may properly come before it.

(DISTRICT SEAL)

Attorneys for District

Norton Rose Fulbright US LLP

2000 FEB III PH 2: 17

If, during the course of the meeting covered by this Notice, the Board should determine that a closed or executive session of the Board should be held or is required in relation to any agenda item included in this Notice, then such closed or executive meeting or session, as authorized by the Texas Open Meetings Act, will be held by the Board at the date, hour, and place given in this Notice concerning any and all subjects for any and all purposes permitted by Sections 551.071-551.084 of the Texas Government Code and the Texas Open Meetings Act, including, but not limited to, Section 551.071 - for the purpose of a private consultation with the Board's attorney on any or all subjects or matters authorized by law.

CERTIFICATE OF POSTING NOTICE OF MEETING OF BOARD OF DIRECTORS

THE STATE OF TEXAS
COUNTY OF HARRIS
HARRIS COUNTY MUNICIPAL UTILITY DISTRICT NO. 132

80000

EXECUTED this // day of February, 2020.

50355440

TAX COLLECTOR'S OATH

STATE OF TEXAS

COUNTY OF Harris
BOB LEARED, BEING duly sworn, states that he is the Tax Collector for the above named taxing unit and that the foregoing contains a true and correct report, accounting for all taxes collected on behalf of said taxing unit during the month therein stated.
Bon Leanel
BOB LEARED
SWORN TO AND SUBSCRIBED BEFORE ME, this
(SEAL) DEBRA MICHELLE GUERRERC Notary Public, State of T. as Comm. Expires 04-10-2012 Notary Pt. 1179075
Submitted to Taxing Unit's Governing Body on 2-20-20.

HARRIS COUNTY M.U.D. #132 TAX ASSESSOR/COLLECTOR'S REPORT

1/31/2020

Taxes Receivable: 8/31/2019	\$	48,810.52		
Reserve for Uncollectables	(32,032.44)		
Adjustments		1,223.13	\$	18,001.21
Original 2019 Tax Levy	\$	490,789.25		
Adjustments		85,146.12	_	575,935.37
				,
Total Taxes Receivable			\$	593,936.58
Prior Years Taxes Collected	\$	2,831.44		
2019 Taxes Collected (94.7	'%)	545,728.93		548,560.37
Taxes Receivable at: 1/31/2020	Namadanan mangan da Najiri Mad dad adaman ana (100 ta		\$	45,376.21
2019 Receivables:				
Debt Service				
Maintenance		30,206.44		

bob leared interests

11111 Katy Freeway, Suite 725 Phone: (713) 932-9011 Houston, Texas 77079-2197 Fax: (713) 932-1150

		Month of 1/2020	Fiscal to Date 6/01/2019 - 1/31/2020
Beginning Cash Balance	\$	246,079.68	47,562.68
Receipts:			
Current & Prior Years Taxes Penalty & Interest Additional Collection Penalty Stale Dated Checks Tax Certificates Overpayments Deposit Error		266,222.93 48.27 52.69 80.08	544,809.74 1,630.32 1,483.29 555.90 50.00 178.55
Funds Pending Certification Refund - due to adjustments Substantial Error Penalty		1.44- 661.52	3.38- 9,795.76 16.30
Rendition Penalty TOTAL RECEIPTS	- \$	25.81	178.29 558,694.78
	٧	2077247200	330,031.70
Disbursements:			
Atty's Fees, Delq. collection CAD Quarterly Assessment Publications, Legal Notice Refund - due to adjustments Refund - due to overpayments Tax A/C Bond Premium Transfer to General Fund Tax Assessor/Collector Fee Rendition Penalty Computer Cost Postage Tax Certificates Audit Preparation Records Maintenance Copies Supp/Corr/Name Chgs Envelopes Envelopes - May Del Stmts Tax Lien Transfers		442.83 120.27 400.00 205,000.00 2,234.05 33.25 143.37 10.00	1,570.39 2,961.00 850.90 9,865.24 120.27 400.00 265,000.00 17,746.05 8.65 33.25 1,212.77 70.00 200.00 90.00 431.38 200.70 46.50 25.00
Check Cost Delinquent Report Assistance Delinquent Data Transfer File Required Worksheets (SB2)		155.00	101.85 465.00 100.00 100.00
TOTAL DISBURSEMENTS	(\$	208,568.77)	(301,598.95)
CASH BALANCE AT: 1/31/2020	\$	304,658.51	304,658.51

or month of February, 2020

Disk	or month of February,	2020	
Check	Ayee	Description	Amount
1500 1501 1502 1503 1504 150 1506 1507 1508 1509 1510 1511 1512 1513	PBFCM KNS Properties LLC HS Tejas LTD Lodge At Westlake Apartments L Atascocita Shores Venture LLC Conley Steven & Lorita Angelich Alexandria L Poindexter Roy W & Beverly J Sanders Shawn S & Gina C Neal Kenneth Ray Crumpton Richard E Urbina Roger & Martha Three J Development 2ML Atascocita LLC Bob Leared	Transfer to General Fund Atty's Fees, Delq. collection Refund - due to adjustments Refund - due to overpayments Tax Assessor/Collector Fee	225,000.00 273.35 34.38 61.97 25.81 8.16 92.02 32.68 109.72 37.74 36.00 99.32 75.44 48.28 56.89 3,065.32
TOTAL DISBU	URSEMENTS	\$ \$	229,057.08
Remaining (Cash Balance	\$ _	75,601.43

Wells Fargo Bank, N.A.

HARRIS COUNTY M.U.D. #132

HISTORICAL COLLECTIONS DATA

ar	Collections Month Of 1/2020	Adjustments To Collections 1/2020	Total Tax Collections at 1/31/2020	Total Taxes Receivable at 1/31/2020	P. On
19	266,669.30	353.69-	545,728.93	30,206.44	ge
18	215.15	244.23-	531,072.38	2,274.55	95
17		63.60-	566,279.47	1,170.17	99
116			567,679.67	1,128.66	99.
)15		. (577,186.33	828.39	99.8
)14			596,268.19	585.08	99.90
013			592,701.33	424.29	99.921
012			698,937.26	401.07	99.943
011			987,519.33	576.75	99.942
010			1,454,093.59	862.60	99.941
009			1,522,906.66	812.42	99.947
800			1,474,164.14	794.53	99.946
007			1,439,191.03	619.95	99.957
006			1,280,418.91	618.59	99.952
005			1,774,756.21	688.28	99.961
004			2,007,456.15	164.64	99.992
003			1,898,821.26	786.24	99.959
002			1,765,848.46	170.52	99.990
001			1,702,889.94	176.40	99.990
000			1,606,559.30	191.10	99.988
999			1,508,261.67	199.19	99.987
998			1,418,394.68	202.86	99.986
997			1,439,047.38	211.83	99.985
996			1,404,559.60	219.32	99.984
995			1,351,231.35	223.73	99.983
994			1,272,691.77	214.91	99.983
993			1,190,627.58	212.39	99.982
992			1,118,809.31	211.68	99.981
991			1,064,724.10	199.63	99.981
990			1,010,235.99		100.000
989			1,038,281.57		100.000
988			1,084,280.96		100.000
987			1,084,794.90	•	100.000
986			1,157,367.54		100.000
985			1,158,289.16		100.000
984			970,629.19		100.000

(Percentage of collections same period last year

95.561)

HISTORICAL TAX DATA

Year	Taxable Value	SR/CR	Tax Rate	Adjustments	Reserve for Uncollectibles	Adjusted Levy
2019	639,928,284	05 / 05	.090000	85,146.12		575,935.37
2018	592,611,144	16/16	.090000	36,977.27	3.24	533,346.93
2017	601,749,436	27/27	.094300	21,551.71		567,449.64
2016	591,891,997	34 / 34	.096100	24,007.48		568,808.33
2015	564,467,611	45 / 45	.102400	50,466.59		578,014.72
2014	523,571,842	51/51	.114000	68,403.31	18.65	596,853.27
2013	474,682,503	63 / 63	.125000	44,328.86	228.69	593,125.62
2012	451,286,318	56 / 56	.155000	40,300.52	155.58	699,338.33
2011	449,659,888	78 / 78	.220000	131,465.45	1,155.94	988,096.08
2010	434,510,941	01/56	.335000	114,475.12	655.83	1,454,956.19
2009	454,980,097	01/51	.335000	132,656.05	464.49	1,523,719.08
2008	440,463,925	02/67	.335000	165,583.65	595.67	1,474,958.67
2007	411,626,399	01/10	.350000	137,381.75	882.02	1,439,810.98
2006	366,374,335	01/82	.350000	186,042.05	1,273.32	1,281,037.50
2005	386,345,294	01 / 73	.460000	149,733.52	1,744.16	1,775,444.49
2004	358,713,310	01/39	.560000	196,911.56	1,173.77	2,007,620.79
2003	339,570,610	04/35	.560000	257,924.17	1,987.94	1,899,607.50
2002	304,739,010	07/35	.580000	238,424.45	1,467.17	1,766,018.98
2001	284,211,440	16/39	.600000	137,823.36	2,202.30	1,703,066.34
2000	247,644,090	15 / 40	.650000	137,047.67	2,936.99	1,606,750.40
L999	223,008,520	11/34	.677500	157,458.98	2,457.95	1,508,460.86
L998	206,110,430	32/32	.690000	111,247.62	3,564.55	1,418,597.54
L997	199,883,920	00/00	.720520	68,339.32	944.39	1,439,259.21
1996	188,360,160	00/00	.746000	99,171.01	387.62	1,404,778.92
L995	177,642,980	00/00	.761000	66,551.99	408.58	1,351,455.08
L994	174,220,060	00/00	.731000	18,255.63	634.49	1,272,906.68
L 9 93	165,026,400	00/00	.722400	1,074.65	1,261.79	1,190,839.97
L992	155,553,340	00/00	.720000	197.21	962.10	1,119,020.99
991	157,621,010	00/00	.679000	199.63	1,608.93	1,064,923.73
L990	155,659,125	00/00	.650000		1,547.84	1,010,235.99
989	159,958,894	16/16	.650000	498.61-	952.63	1,038,281.57
988	155,029,730	18 / 18	.700000	620.55-	306.60	1,084,280.96
987	155,113,920	00/00	.700000	953.33-	49.21	1,084,794.90
986	165,338,220	00/00	.700000	200.00		1,157,367.54
1985	165,469,880	00/00	.700000			1,158,289.16
984	138,661,313	00/00	.700000			970,629.19

TAX RATE COMPONENTS

Year	Debt Service Rate	Debt Service Levy	Maintenance Rate	Maintenance Levy
2019			.090000	575,935.37
2018			.090000	533,346.93
2017	.009100	54,759.17	.085200	512,690.47
2016	009600	56,821.62	.086500 ^	511,986.71
2015	.015900	89,750.31	.086500	488,264.41
2014	.027500	143,977.78	.086500	452,875.49
2013	.030000	142,350.15	.095000	450,775.47
2012	.060000	270,711.63	.095000	428,626.70
2011	.125000	561,418.21	.095000	426,677.87
2010	.240000	1,042,356.66	.095000	412,599.53
2009	.240000	1,091,619.62	.095000	432,099.46
2008	.240000	1,056,686.79	.095000	418,271.88
2007	.250000	1,028,436.39	.100000	411,374.59
2006	.250000	915,026.77	.100000	366,010.73
2005	.360000	1,389,478.30	.100000	385,966.19
2004	.400000	1,434,014.82	.160000	573,605.97
2003	.400000	1,356,862.47	.160000	542,745.03
2002	.400000	1,217,944.17	.180000	548,074.81
2001	.510000	1,447,606.39	.090000	255,459.95
2000	.610000	1,507,873.39	.04000	98,877.01
1999	.637500	1,419,400.43	.040000	89,060.43
1998	.650000	1,336,360.02	.040000	82,237.52
1997	.680000	1,358,319.30	.040520	80,939.91
1996	.710000	1,336,987.94	.036000	67,790.98
1995	.727000	1,291,074.63	.034000	60,380.45
1994	.697000	1,213,701.75	.034000	59,204.93
1993	.690000	1,137,430.20	.032400	53,409.77
1992	.690000	1,072,395.08	.030000	46,625.91
1991	.649000	1,017,872.63	.030000	47,051.10
1990	.620000	963,609.76	.030000	46,626.23
1989	.620000	990,360.93	.030000	47,920.64
1988	.670000	1,037,811.82	.030000	46,469.14
1987	.670000	1,038,303.74	.030000	46,491.16
1986	.670000	1,107,766.12	.030000	49,601.42
1985	670000	1,108,648.25	.030000	49,640.91
1984	.670000	929,030.84	.030000	41,598.35

Notes:

\$661.52 - REPORTED AS TAXES COLLECTED ON PREVIOUS REPORTS.

TRANSFERRED TO REFUND OF ADJUSTMENTS DUE TO CAD
C/R #27, 16, 5. VARIOUS ACCOUNTS.
2017 63.60
2018 244.23
2019 353.69

\$.85 - OVERPAYMENTS TO BE REFUNDED UPON TAXPAYER REQUEST.

0195-002-0006 .02 9900-070-3297 .71 9900-212-2034 .12

\$ 80.08 - STALE DATED CHECKS #1422 AND #1449.

0401-001-0140 36.00 0121-001-0016 44.08

Tax Exemptions:	2019	2018	2017
Homestead	.200	.200	.200
Over 65	40,000	40,000	40,000
Disabled	100,000	40,000	40,000

Last Bond Premium Paid:

Payee	Date of Check	Amount
McDonald & Wessendorff	1/14/2020	400.00
1/24/2020 - 1/24/2021	,	

Adjustment Summary:	2019	
10/2019	/ CORR 002	66,978.34
11/2019	/ CORR 003	11,412.24
12/2019	/ CORR 004	3,113.62
1/2020	/ CORR 005	3,641.92
TOTAL		85,146.12

HARRIS COUNTY M.U.D. #132 Homestead Payment Plans

Account	no.	Tax Year	Last Payment <u>Amount</u>	Payment Date	Balance <u>Due</u>
*Total	Count 0				
(I) - BLI	Contract	(A)	- Delinquent	Attorney	Contract

Standard Payment Plans

Account no.	Tax Year	Last Payment Amount	Last Payment Date	Balance <u>Due</u>	
*Total Count 0					



Summary for Cash Report of February 20, 2020

	Debt Service Fund	Capital Projects Fund	General Operating Fund
PREVIOUS CASH BALANCE		0.00	358,543.53
CASH RECEIPTS			336,068.40
INTEREST		0.00	99.93
TRANSFERS		0.00	0.00
DISBURSEMENTS	0.00	0.00	(397,244.31)
ENDING CASH BALANCE	0.00	0.00	297,467.55
PREVIOUS INVESTMENTS	0.00	0.00	10,550,678.13
DEPOSITS	0.00	0.00	204,982.00
INTEREST	0.00	0.00	25,277.67
TRANSFERS	0.00	0.00	0.00
ENDING INVESTMENTS	0.00	0.00	10,780,937.80
CURRENT BALANCE	0.00	0.00	11,078,405.35
	Customer Deposits		190,083.38
	Operating Reserve		2,000,000.00
	Capital Projects Reserve)	6,000,000.00
	Debt Service Reserve		0.00
	Net Funds Available		2,888,321.97



Myrtle Cruz, Inc.

3401 Louisiana St, STE 400 . Houston, Tx 77002-9552 . (713)759-1368 . fax 759-1264 . email first_last@mcruz.com

HARRIS CO. MUD # 132

Cash Report for Meeting of February 20th, 2020

GENERAL OPERATING FUND (1620P) : BBVA BANK XXX3314 (:

Previous cash balance, January 16th, 2020	358,543.53
plus: 1150: water & sewer revenue plus: 2161: customer meter deposits. plus: 4202: inspection fees. plus: 4300: reg wtr auth revenue. plus: 4330: penalties & interest-svc accts. plus: 01/02 interest. plus: 01/13 City of Houston SPA Oct 2019. plus: VOID CK 10576 replaced this report/Ballard. plus: 01/17 taps plus: 01/23 HC153 LS exp ck 8694. plus: 02/11 HC151 LS1 ck 11310. Total Deposits:	110,644.78 685.00 2,373.92 64,742.53 7,394.38 99.93 137,557.60 3,128.43 350.00 7,677.05 1,514.71
Total Deposits :	336,168.33
less: 01/03 dep ret	1,996.43 18.00 722.50
less checks completed at or after last meeting: 10598 TCEQ; holding	0.00 7,644.28
10625 West Harris County Regional Water Authority; Dec billing 10626 Cavallo Energy; 5 acts 12/20-1/23	78,467.05 15,256.24
10627 Centerpoint Energy; 5 acts 12/20-1/24	147.98
10628 VOID CK 10628 not used	0.00 3,128.43
Beginning cash balance, February 20th, 2020	587,330.95
less checks to be presented at this meeting: 10630 Tim Stine; 01/16 director fees/expenses	1,631.42
10631 Don House; 01/16 director fees/expenses	1,616.58
10632 Jerrel Holder; 01/16 director fees/expenses	1,323.42

HARRIS CO. MUD # 132

Cash Report for Meeting	of February 20th, 202	0 Page: 2	
6310 6514 6310 6354 6354 6354 6354 6354 6354 6354 6354 6354 6354 6354 6354 6354 6354 6354 6354 6354 6354 6354 6354 6354 6354 6354 6354 6354 6354 6354 6354 6354 6354 6354 6354 6354 6354 6354 6354 6354 6354 6354 6354 6354 6354 6354 6354 6354 6354 6354 6354 6354 6354 6354 6354 6354 6354 6354 6354 6354 6354 6354 6354 6354 6354 6354 6354 6354 6354 6354 6354 6354 6354 6354 6354 6354 6354 6354 6354 6354 6354 6354 6354 6354 6354 6354 6354 6354 6354 6354 6354 6354 6354 6354 6354 6354 6354 6354 6354 6354 6354 6354 6354 6354 6354 6354 6354 6354 6354 6354 6354 6354 6354 6354 6354 6354 6354 6354 6354 6354 6354 6354 6354 6354 6354 6354 6354 6354 6354 6354 6354 6354 6354 6354 6354 6354 6354 6354 6354 6354 6354 6354 6354 6354 6354 6354 6354 6354 6354 6354 6354 6354 6354 6354 6354 6354 6354 6354 6354 6354 6354 6354 6354 6354 6354 6354 6354 6354 6354 6354 6354 6354 6354 6354 6354 6354 6354 6354 6354 6354 6354 6354 6354 6354 6354 6354 6354 6354 6354 6354 6354 6354 6354 6354 6354 6354 6354 6354 6354 6354 6354 6354 6354 6354 6354 6354 6354 6354 6354 6354 6354 6354 6354 6354 6354 6354 6354 6354 6354 6354 6354 6354 6354 6354 6354 6354 6354 6354 6354 6354 6354 6354 6354 6354 6354 6354 6354 6354 6354 6354 6354 6354 6354 6354 6354 6354 6354 6354 6354 6354 6354 6354 6354 6354 6354 6354 6354 6354 6354 6354 6354 6354 6354 6354 6354 6354 6354 6354 6354 6354 6354 6354 6354 6354 6354 6354 6354 6354 6354 6354 6354 6354 6354 6354 6354 6354 6354 6354 6354 6354 6354 6354 63	regular meeting Dayroll taxes AWBD wntr conf AWBD expenses	150.00 45.90- 450.00 769.32	
10633 Michael Whitaker	; 01/16 director fees/ regular meeting payroll taxes	expenses	138.53
10634 Grega Mielke: 01	/16 director fees/expedirector fees payroll taxes	enses	138.53
10635 Myrtle Cruz, Inc	.; Jan 2020 bookkeepir bookkeeping fees office expenses	ng/exp	2,250.60
10636 Norton Rose Fulb		26/5727 thru 01/31	7,898.82
10637 Inframark IIC. 4	8814 Oper. Jan 2020 residen eq 2879 commerl eq 584 office expenses WT plants Lift stations		14,902.25
10020 Tarfannonk 1101 1	.128863 billing operati r&m - lift sation #1 r&m - lift stations r&m - sewer r&m - water r&m - water inspections administrative	onc	63,405.89
10639 Atascocita Joint	Operations Board; Febschedule B cost schedule B cost schedule C cost) Sch B & C	30,224.36
10640 BCE The: 1200447	7/38/39/40/588/589 1200447 gen eng fee 1200438 WP2 wdschln 1200439 wtrln rplc1 1200440 WP2hydtnkad 1200588 1960 UTreloc 1200589 1960 UTreloc		34,316.91
106/11 Stuckay's 11C' i	nv 1758/1759/1760/1761 repair & maint-gener channel trim/qtrinsp tree removal herbicide/cleanhdwal drainage imprvmts	1/1773	81,389.84
10642 AWBD; act-23600 6354	inv 184307stine-Smmr conf	375.00	375.00
10644 Android Construc	tion Services LLC; Pay	orinting yEst 3/final WP2 W disc 65.00 56.00-	82.95 26,151.90 9.00
		75.00 59.20-	15.80
10647 Chris Johnson/Ka		ef	9.00
10648 Anastasia Aourik 2161 1150	c; dep ref	65.00 56.00-	9.00
10649 Carrols Corporat 2161	cion; dep ref customer meter depos less final bill	624.00 4.00	628.00
10650 Carrols Corporat			35.60
10651 West Harris Cour	nty Regional Water Aut	hority; billing	

HARRIS CO. MUD # 132

Cash Report for Meeting of February 20th, 2020 Page: 3	
10653 CenterPoint Energy; act @ 5 locations	23,310.00
previous cash balance 358,543.53 01/02-01/31 133 receipts 336,168.33 25 current checks < 289,863.40 > other disbursements < 107,380.91 > ending cash balance	297,467.55
TIME DEPOSIT INVESTMENTS: Texas Exchange Bank; 8/26/19 due 2/24/20 @2.26%. Wallis State Bank; 3/8/19 due 3/8/20 @2.8% Cadence Bank; 4/26/19 due 4/26/20 @2.45% Third Coast Bank; 05/18/19 due 05/18/20 @2.60% ICON Bank; 7/2/19 due 7/2/20 @2.75% Allegiance Bank; 7/10/19 due 7/10/20 @2.25% Central Bank; 09/04/19 due 09/04/20 @2.10% Austin Capital was Libertad; 9/9/19 due 9/9/20 @2.05%. Business Bank of Tx; 2/20/20 due 2/20/21 @1.80% purchase CD 240,000.00 Spirit of Texas; 2/20/20 due 2/20/2021 @1.80 purchase CD 240,000.00 Veritex Bank; 2/20/2020 due 2/20/2021 @1.80% purchase CD 240,000.00	246,072.27 240,000.00 240,000.00 246,267.74 240,000.00 240,000.00 240,000.00 240,000.00 240,000.00 240,000.00
DEMAND DEPOSIT INVESTMENTS: BBVA Bank; MMS xxxxx0486 previous balance 295,672.96 12/01 interest 99.43 12/15 service charge 18.00- 11/01 corr int 127.80- 01/17 tax transfer 205,000.00 01/01 interest 58.15 01/15 service charge 18.00- trf frm LogicTxstar 380,000.00 11/15 corr sc 18.00 purch Bus Bank CD 240,000.00- purch Spirit TX CD 240,000.00- purch Veritex CD 240,000.00- purch Veritex CD 240,000.00- purch Veritex CD 240,000.00- Logic (Texstar); xxxxxxx2001. previous balance 8,322,665.16 trf to OP MMS 380,000.00- 12/31 interest 12,521.68 01/31 interest 12,726.21	160,684.74 7,967,913.05
previous investments 10,550,678.13	10,780,937.80
GENERAL OPERATING FUNDS AVAILABLE February 20th, 2020	\$11,078,405.35

Operating Budget for Fiscal Year Ending 5/31/2020 Comparison as of 2/20/20 Recap of Revenues and Expenditures

Feb 20, 2020 report

Jan 2020

		211 2020			8 months					
	Cu	rrent Period		Annual	Fiscal	Year-to-Date				
REVENUES	Actual	Budget	Variance	Budget	Actual	Budget	Variance			
Operating Revenue	532,096.32	465,500	66,596	4,572,000	3,094,950.80	3,019,500	75,451			
Water Revenue	54,736.95	50,000	4,737	700,000	473,893.46	505,000	(31,107)			
Sewer Revenue	53,473.10	55,000	(1,527)	650,000	434,453.20	440,000	(5,547)			
Surface Water Conversion	64,742.53	56,000	8,743	918,000	681,318.92	676,000	5,319			
Shared LS(#1)	9,191.76	2,500	6,692	30,000	60,295.23	20,000	40,295			
Penalty & Interest	7,394.38	2,000	5,394	24,000	25,405.03	16,000	9,405			
Maintenance Taxes	205,000.00	145,000	60,000	500,000	265,000.00	200,000	65,000			
Strategic Partnership Rev	137,557.60	155,000	(17,442)	1,750,000	1,154,584.96	1,162,500	(7,915)			
Miscellaneous	0.00	0	0	0	0.00	0	0			
Non-Operating Revenue	28,101.52	18,500	9,602	222,000	184,720.75	148,000	36,721			
Taps & Inspections	2,723.92	3,500	(776)	42,000	21,159.77	28,000	(6,840)			
Interest Income	25,377.60	15,000	10,378	180,000	163,560.98	120,000	43,561			
Miscellaneous	0.00	0	0	0	0.00	0	0			
TOTAL REVENUES	560,197.84	484,000	76,198	4,794,000	3,279,671.55	3,167,500	112,172			
		rrent Period		Annual	Fiscal	Year-to-Date				
EXPENDITURES	Actual	Budget	Variance	Budget	Actual	Budget	Variance			
Operating	313,474.10	505,133	191,659	2,886,557	2,397,440.33	4,536,671	(439,869)			
District Management	5,223.48	4,810	(413)	70,631	56,448.76	56,787	338			
District Consultants	29,007.22	26,435	(2,572)	334,220	240,198.08	228,480	(11,718)			
District Operations	279,243.40	191,388	(87,855)	2,481,706	2,100,793.49	1,672,304	(428,489)			
Non-Operating	77,234.45	282,500	205,266	3,675,371	789,657.14	2,579,100	1,789,443			
TOTAL EXPENDITURES	390,708.55	505,133	114,424	6,561,928	3,187,097.47	4,536,671	1,349,574			
SURPLUS OR (DEFICIT)	169,489.29	(21,133)	190,622	(1,767,928)	92,574.08	(1,369,171)	1,461,745			
Net Operating Income	218,622.22	(39,633)	258,255	1,685,443	697,510.47	(1,517,171)	(364,419)			
Net Non-Operating Income	(49,132.93)	(264,000)		(3,453,371)	(604,936.39)	(2,431,100)	1,826,164			
		0	indicates an unfa	vorable variance						
Beginning Balance	10,909,221.66				10,976,085.12					
Net Surplus or (Deficit)	169,489.29				92,574.08					
Deposits Received	685.00				10,015.00					
Deposits Refunded	(990.60)				(6,873.60)					
Annual Escheat Funds	0.00									
Correct fees/exp to 2020					699.47					
,	0.00				5,905.28					
Transfer to Debt Service	0.00			_	0.00					
Ending Balance	11,078,405.35				11,078,405.35					
Cash Report Balance	11,078,405.35									
Customer Deposits	190,083.38				0.00					
Operating Reserve	2,000,000.00				3.30					
Capital Projects Reserve	6,000,000.00									
Debt Service Reserve	0.00									
Net Funds Available	2,888,321.97									

Operating Budget for Fiscal Year Ending 5/31/2020 Comparison as of 2/20/20 Breakout of Expenditures

						8 months	
	Cur	rent Period		Annual		Fiscal `	Year-to-Dat∈
	Actual	Budget	Variance	Budget	Actual	Budget	Variance
EXPENDITURES							
DISTRICT MANAGEMENT	5.223.48	4,810.00	(413)	70,631	56,448.76	56,787	338
Director Fees	2,250.00	2,550.00	300	19,050	10,950.00	13,500	2,550
Payroll Tax	-172.12	-240.00	(68)	1,401	882.15	457	(425)
Election Expense	0.00	0.00	0	3,000	0.00	0	0
Travel Expenses/Registration	3,145.60	2,500.00	(646)	14,500	10,092.61	10,150	57
Membership Dues	0.00	0.00	0	680	675.00	680	5
Insurance & Bonds	0.00	0.00	0	32,000	33,849.00	32,000	(1,849)
DISTRICT CONSULTANTS	29,007.22	26,435.00	(2,572)	334,220	240,198.08	228,480	(11,718)
Legal Fees	6,761.32	6,000.00	(761)	72,000	59,556.07	48,000	(11,556)
Auditing Fees	0.00	0.00	0	17,000	17,000.00	17,000	0
Engineering - General	9,403.40	7,000.00	(2,403)	84,000	56,615.76	56,000	(616)
Financial Advisor Fees	0.00	0.00	0	0	0.00	0	0
Accounting Fees	1,935.00	1,935.00	0	23,220	15,496.25	15,480	(16)
Operator	10,907.50	11,500.00	593	138,000	91,530.00	92,000.00	470
Operator Fees - General	10,907.50	11,500.00	593	138,000	91,530.00	92,000	470
Operator Fees - Special	0.00	0.00	0	0	0.00	0	0
DISTRICT OPERATIONS	279,243.40	191,388.00	(87,855)	2,481,706	2,100,793.49	1,672,304	(428,489)
Repairs and Maintenance	61,684.35	70,000.00	8,316	840,000	809,514.71	560,000	(249,515)
R&M - Water Plant	6,312.72	15,000.00	8,687	180,000	64,611.91	120,000	55,388
R&M - Water Distribution	30,895.94	25,000.00	(5,896)	300,000	318,156.04	200,000	(118,156)
R&M - Sanitary Waste Water Collection	24,475.69	20,000.00	(4,476)	240,000	326,899.95	160,000	(166,900)
R&M - Storm Water Collection	0.00	10,000.00	10,000	120,000	99,846.81	80,000	(19,847)
R&M - General	0.00	0.00	0	0	0.00	0	0
Atascocita Central Plant	30,224.36	29,838.00	(386)	343,056	219,897.68	223,704	3,806
Purchased Sewer Service "B"	13,574.81	12,818.00	(757)	153,816	108,598.48	102,544	(6,054)
Purchased Sewer Service "C"	16,649.55	17,020.00	370	204,240	133,961.54	136,160	2,198
Major Repairs / Adjustments	0.00	0.00	0	-15,000	-22,662.34	(15,000)	7,662
R&M - Shared Lift Stations LS 3,4	. 0.00	2,500.00	2,500	30,000	7,529.34	20,000	12,471
Bulk Water Purchased (HC153)	0.00	0.00	0	0	0.00	0	0
Laboratory Fees	0.00 0.00	400.00 3,000.00	400	4,800 36,000	4,238.83 19,687.64	3,200 24,000	(1,039)
Chemicals Permits & Assessments	0.00	6,400.00	3,000 6,400	13,400	6,911.45	13,400	4,312 6,489
WHCRWA	78,467.05	67,000.00		1,013,000	807,302.90	687,000	
Utilities	23,048.50	6,800.00	(11,467) (16,249)	100,300	78,265.08	69,400	(120,303) (8,865)
Office Expense, Postage	4,429.30	3,500.00		42,000	38,495.52	28,000	(0,003) (10,496)
District Communications	0.00	250.00	(929) 250	3,750	0.00	2,000	2,000
Drainage Channel Maintenenace(Stuckey)	81,389.84	1,700.00	(79,690)	55,400	108,950.34	41,600	(67,350)
Miscellaneous	0.00	0.00	(79,090)	0	0.00	0	0
NON-OPERATING	77,234.45	282,500	224,627	3,675,371	789,657	2,579,100	1,789,443
Cost of Taps and Inspections	1,721.54	2,500.00	778	30,000	12,126.61	20,000	7,873
Major Repairs	49,461.90	250,000.00	223,848	3,251,371	421,483.49	2,197,600	1,858,827
132-151 Interconnects	0.00	0.00	0	220,500	0.00	220,500	220,500
WP#2 West Discharge Line	26,151.90	0.00	(26,152)	240,000	200,802.99	240,000	39,197
WP#2 HPT Addition	0.00	0.00	Ó	237,100	137,970.50	237,100	99,130
Waterline Replacement Ph. 1	0.00	250,000.00	250,000	1,700,000	0.00	1,500,000	1,500,000
FM 1960 Utility Relocation	23,310.00	0.00	(23,310)	853,771	82,710.00	0	(82,710)
Smart Meters	0.00	0.00	0	0	0.00	0	0
Engineering on Major Projects	26,051.01	30,000.00	3,949	394,000	356,047.04	361,500	5,453
132-151 Interconnects	0.00	0.00	0	10,000	34,946.36	10,000	(24,946)
WP#2 West Discharge Line	2,200.64	0.00	(2,201)	16,000	31,012.00	16,000	(15,012)
WP#2 HPT Addition	2,096.93	0.00	(2,097)	13,000	30,473.11	13,000	(17,473)
Waterline Replacement Ph. 1	3,084.00	10,000.00		100,000	18,423.86	92,500	74,076
FM 1960 Utility Relocation	17,531.94	20,000.00		255,000	232,979.21	230,000	(2,979)
Legal Fees-FM 1960 Utility Reloc	1,137.50	0.00	(1,138)	0	8,212.50	0	(8,213)
TOTAL EXPENDITURES	390,708.55	505,133.00	133,785	6,561,928	3,187,097.47	4,536,671	1,349,574

HARRIS COUNTY M.U.D. # 132 Total Actuals for year end 5/31/2020 Recap of Revenues and Expenditures

REVENUES	Actuals June	Actuals July	Actuals August	Actuals September	Actuals October	Actuals November	Actuals December	Actuals January	Actuals February	Actuals March	Actuals April	Actuals May	Total Actuals
Operating Revenue	330,731	368,965	359,808	406,904	366,085	337,970	392,392	532,096	0	0	0	0	3,094,952
Water Revenue	43,392	72,336	55,696	67,150	60,402	58,566	61,615	54,737	0	0	0	0	473,894
Sewer Revenue	51,944	54,776	55,066	57,672	55,249	53,673	52,600	53,473	0	0	0	0	434,453
Surface Water Conversion	65,475	96,313	87,085	118,779	100,608	79,240	69,076	64,743	0	0	0	0	681,319
Shared Lift Station (#1)	11,778	0	16,182	877	11,020	8,990	2,256	9,192	0	0	0	0	60,295
Penalty & Interest	1,125	1,049	2,036	1,322	2,387	3,709	6,383	7,394	0	0	0	0	25,405
Maintenance Taxes	5,000	5,000	5,000	0	0	0	45,000	205,000	0	0	0	0	265,000
Strategic Partnership Rev	152,018	139,491	138,742	161,104	136,419	133,793	155,462	137,558	0	0	0	0	1,154,585
Miscellaneous	0	0	0	0	0	0	0	0	0	0	0	0	0
Non-Operating Revenue	22,576	23,395	41,159	16,072	18,173	14,345	20,901	28,102	0	0	0	0	184,721
Taps & Inspections	1,860	2,326	2,599	2,031	4,633	2,470	2,517	2,724	0	0	0	0	21,160
Interest Income	20,716	21,068.66	38,559	14,041	13,539	11,875	18,383	25,378	0	0	0	0	163,561
Miscellaneous	0	0	0	0	0	0	0	0	0	0	0	0	0
TOTAL REVENUES	353,307	392,359	400,967	422,976	384,258	352,315	413,293	560,198	0	0	0	0	3,279,673
TOTAL EXPENDITURES	341,993	291,534	531,799	467,270	502,472	401,426	259,895	390,709	0	0	0	0	3,187,097
Beginning Balance	10,976,086	10,993,535	11,095,318	10,964,496	10,921,472	10,804,466	10,755,560	10,909,223	11,078,407	11,078,407	11,078,407	11,078,407	10,976,086
SURPLUS OR (DEFICIT)	11,314	100,825	(130,832)	(44,294)	(118,214)	-49,111	153,398	169,489	0	0	0	0	92,575
Deposits Received	855	1,540	1,100	1,830	1,980	1,275	750	685	0	0	0	0	10,015
Deposits Refunded	-625	-582	-1,090	-560	-1,471	-1,070	-485	-991	0	0	0	0	-6,874
Annual Escheat Funds	0	0	0	0	699	. 0	0	0	0	0	0	0	699
Correct fees/exp to 2020	5,905	0	0	0	0	0	0	0	0	0	0	0	5,905
Transfer from Debt Service	0	0	0	0	0	0	0	0	0	0	0	0	0
Ending Cash Report Balance	10,993,535	11,095,318	10,964,496	10,921,472	10,804,466	10,755,560	10,909,223	11,078,407	11,078,407	11,078,407	11,078,407	11,078,407	11,078,407
Cash Report Balance						10,755,560			11,078,407	11,078,407	11,078,407	11,078,407	11,078,407
Customer Deposits On File	190,083	190,083	190,083	190,083	190,083	190,083	190,083	190,083	190,083	190,083	190,083	190,083	190,083
Operating Reserve	2,000,000	2,000,000	2,000,000	2,000,000	2,000,000	2,000,000	2,000,000	2,000,000	2,000,000	2,000,000	2,000,000	2,000,000	2,000,000
Capital Projects Reserve	6,000,000	6,000,000	6,000,000	6,000,000	6,000,000	6,000,000	6,000,000	6,000,000	6,000,000	6,000,000	6,000,000	6,000,000	6,000,000
Debt Service Reserve	0	0	0	0	0	0	0	0	0	0	0	0	0
Net Funds Available	2,803,452	2,905,235	2,774,413	2,731,389	2,614,383	2,565,477	2,719,140	2,888,324	2,888,324	2,888,324	2,888,324	2,888,324	2,888,324

	Actuals	Actuals	Actuals	Actuals	Actuals	Actuals	Actuals	Actuals	Actuals	Forecast	Forecast	Forecast	Total
EXPENDITURES	June	July	August	September	October	November	December	January	February	March	April	May	Actuals
DISTRICT MANAGEMENT	9,348	2,071	1,371	693	970	36,080	693	5,223	0	0	0	0	56,449
Director Fees	3,150	900	900	750	1,050	1,200	750	2,250	0	0	0	0	10,950
Payroll Tax	491	(69)	471	(57)	(80)	356	(57)	(172)	0	0	0	0	882
Election Expense	0	0	0	0	0	0	0	0	0	0	0	0	0
Travel Expenses/Registration	5,707	1,240	0	0	0	0	0	3,146	0	0	0	0	10,093
Membership Dues	0	0	0	0	0	675	0	0	0	0	0	0	675
Insurance & Bonds	0	0	0	0	0	33,849	0	0	0	0	0	0	33,849
DISTRICT CONSULTANTS	23,780	33,470	24,632	22,500	46,618	26,512	33,679	29,007	0	0	0	00	240,198
Legal Fees	5,935	7,551	4,140	8,953	10,085	6,951	9,180	6,761	0	0	0	0	59,556
Auditing Fees	0	12,500	0	0	0	0	4,500	0	0	0	0	0	17,000
Engineering Fees	4,203	0	6,630	0	23,067	6,401	6,912	9,403	0	0	0	0	56,616 0
Financial Advisor Fees	0	0	0	0	0	0	0	0	0	0	0	0	-
Accounting Fees	1,935	1,951	1,935	1,935	1,935	1,935	1,935	1,935	0	0	0	0 0	15,496
Operator	11,708	11,468	11,928	11,613	11,530	11,225	11,153	10,908	0	0	0 0	0	91,530 91,530
Operator Fees - General	11,708	11,468	11,928	11,613	11,530	11,225	11,153	10,908	0	0	0	0	91,530
Operator Fees - Special	0	0	0	0	0	0	0	0	U	U	U	U	U
DISTRICT OPERATIONS	275,805	239,387	368,790	277,481	329,493	164,503	166,092	279,243	0	0	0	0	2,100,793
Repairs and Maintenance	121,471	80,058	117,852	145,608	204,714	29,326	48,802	61,684	0	0	0	0	809,515
R&M - Water Plant	9,891	7,602	8,615	7,681	16,543	5,450	2,517	6,313	0	0	0	0	64,612
R&M - Water Distribution	31,999	62,663	41,164	54,482	59,090	17,783	20,079	30,896	0	0	0	0	318,156
R&M - Wastewater Collection	74,592	9,793	68,072	74,735	42,932	6,093	26,206	24,476	0	0	0	0	326,900
R&M - Storm Water Collection	4,989	0	0	8,710	86,148	0	0	0	0	0	0	0	99,847
R&M - General	0	0	0	0	0	0	0	0	0	0	0	0	0
Atascocita Central Plant	30,128	30,128	30,273	30,486	8,027	30,336	30,297	30,224	0	0	0	0	219,898
Purchased Sewer Service "B"	13,575	13,575	13,575	13,575	13,575	13,575	13,575	13,575	0	0	0	0	108,598
Purchased Sewer Service "C"	16,553	16,553	16,698	16,911	17,114	16,761	16,722	16,650	0	0	0	0	133,962
Major Repairs / Adjustments	0	0	0	0	(22,662)	0	0	0	0	0	0	0	-22,662 7,530
Shared Lift Stations Operations	1,280	0	3,963	0	602	0	1,684	0	0	0	0	0	7,529 0
Bulk Water Purchased	0	0	0	0	0	0	0	0	0	0	0	0	4,239
Laboratory Fees	1,191	347	347	835	0	827	693	0	0	0	0	0	19,688
Chemicals	2,772	4,321	0	6,298	2,764	0	3,532 0	0	0	0	0	0	6,911
Permits & Assessments	0	0	0	0	0	6,911	-	78,467	0	0	0	0	807,303
WHCRWA	92,919	99,822	114,782	131,809	115,038	98,568	75,898	23,049	0	0	0	0	78,265
Utilities	8,833	9,013	9,172	10,332	9,216	8,505	145	•	0	0	0	0	38,496
Office Expense, Postage	5,533	4,862	5,256	4,124 0	4,808 0	4,442 0	5,041 0	4,429 0	0	0	0	0	00,450
District Communications	0	0	07.447	•	•	-7.000	0	81,390	0	0	0	ő	108,950
Drainage Channel Maintenenace	11,678	10,836	87,147 0	(52,011) 0	(23,089) 7,412	-7,412	0	01,590	0	0	o	ő	0
Miscellaneous*	0	0	U	U	7,412	-7,412	U	U	U	Ū	Ū	Ū	0
NON-OPERATING	33,060	16,607	137.005	166,596	125,392	174,332	59,431	77,234	0	0	0	0	789,657
Cost of Taps and Inspections	2,212	1,412	1,755	261	3,286	1,373	106	1,722	0	0	0	0	12,127
Major Repairs	2,212	1,412	103,343	148,757	47,542	67,932	4,449	49,462	0	0	0	0	421,483
132-151 Interconnects	ō	ő	0	0	0	0	0	0	0	0	0	0	
WP#2 West Discharge Line	0	Ö	Ô	116,119	47.542	8,532	2,459	26,152	0	0	0	0	200,803
WP#2 HPT Addition	0	0	103,343	32,638	0	0	1,990	. 0	0	0	0	0	137,971
Waterline Replacement PH1	0	ő	0	0_,000	0	0	0	0	0	0	0	0	0
FM 1960 Utility Relocation	ő	ŏ	ő	ō	0	59,400	0	23,310	0	0	0	0	82,710
Smart Meters	Ö	0	ő	ō	0	0	0	. 0	0	0	0	0	0
Engineering on Major Repairs	30,848	15,196	31,907	17,577	74,564	105,028	54,877	26,051	0	0	0	0	356,047
132-151 Interconnects	15,618	5,116	2,461	1,087	6,347	2,247	2,070	2,201	0	0	0	0	37,147
WP#2 West Discharge Line	1,683	0,1.0	4,454	0	13,507	6,477	2,691	2,097	0	0	0	0	30,908
WP#2 HPT Addition	0	0	5,882	0	17,280	2,568	2,648	3,084	0	0	0	0	31,460
Waterline Replacement PH1	5,987	ō	3,005	0	3,643	940	1,765	17,532	0	0	0	0	32,872
FM 1960 Utility Relocation	7,560	10,080	12,606	16,490	33,787	89,871	45,053	1,138	0	0	0	0	216,585
Legal-FM 1960 Utility Reloc	0	0	3,500	0	. 0	2,925	650	0	0	0	0	0	7,075
			,						_		-	_	0
TOTAL EXPENDITURES	341,993	291,534	531,799	467,270	502,472	401,426	259,895	390,709	0	0	0	0	3,187,097



Water District Bookkeeping

12/27/2019

Billing NOVEMBER 2019

HARRIS COUNTY MUNICIPAL UTILITY DISTRICT # 132

PRORATA SHARE OF COSTS FOR 8411 FM 1960 E LIFT STATION #1

Billing for invoices pa	aid through cash reports for:	HC #132	HC #151	HC #153	Total	
NOVEMBER 2019	.	1				7
End of Fiscal Year 5	/31/20	2,058	380	1,292	3,729	Connections
		55.18%	10.18%	34.64%	100.00%	
	<u>UTILITIES</u>					CK#
10/21-11/19/19	Cavallo Energy @8411 FM1960E 5216000551	1,242.88	229.30	780.23	2,252.41	10574
10/23-11/20/19	CenterPoint @8411 FM1960E 6989363-4	18.42	3.40	11.56	33.38	10575
	<u>OPERATIONS</u>					
10/1-10/31/19	Repairs and Maintenance LS1/ST	615.28	113.51	386.25	1,115.05	10586
10/2/2019	Mowing LS1 Stuckeys inv 1655	77.25	14.25	48.50	140.00	10462
11/2/2019	Mowing LS1 Stuckeys inv 1656	77.25	14.25	48.50	140.00	10462
	INSURANCE					
1/24/2020	McDonald & Wessendorff	2,727.53	503.19	1,712.24	4,942.97	10577
	CURRENT BALANCE DUE	4,758.62	877.90	2,987.29	8,623.81	-
	PRIOR BALANCE DUE	0.00	0.00	0.00		:
	PRIOR BALANCE DUE	0.00	0.00	0.00		
	TOTAL BALANCE DUE		877.90	2,987.29		
			pd			

Please make your check payable to: Harris County MUD #132 c/o Myrtle Cruz, Inc 3401 Louisiana Street Ste 400 Houston, TX 77002-9552

If you have any questions, please don't hesitate to call or email: Karrie Kay, bookkeeper for the district 713-759-1368 x125 kay@mcruz.com

HC MUD 132 - City of Houston SPA Revenue

2013-2014	\$1,474,848.66
2014-2015	\$1,371,303.15
2015-2016	\$1,662,643.30

2016-2017				2018-2019			
Report date	Chck date	SPA date	<u>Amount</u>	Report date	Chck date	SPA date	<u>Amount</u>
7/20/2016	6/13/16	Mar 2016	166,773.16	7/19/2018	6/7/18	Mar 2018	177,157.32
8/18/2016	7/8/16	Apr 2016	126,497.80	8/16/2018	7/6/18	Apr 2018	132,507.43
9/15/2016	8/10/2016	May 2016	131,766.75	9/20/2018	8/14/18	May 2018	144,374.99
10/27/2016	9/9/16	June 2016	166,843.87	10/18/2018	9/7/18	Jun 2018	158,981.06
11/17/2016	10/7/16	July 2016	124,050.49	11/15/2018	10/10/18	Jul 2018	132,991.92
12/15/2016	11/7/16	Aug 2016	137,855.92	12/13/2018	11/9/18	Aug 2018	132,986.54
1/19/2017	12/12/16	Sept 2016	146,534.68	1/17/2019	12/10/18	Sept 2018	147,739.96
2/16/2017	1/6/17	Oct 2016	125,836.23	2/21/2019	1/9/19	Oct 2018	145,314.89
3/16/2017	2/10/17	Nov 2016	138,872.29	3/21/2019	2/7/19	Nov 2018	129,390.52
4/20/2017	3/13/17	Dec 2016	182,546.77	4/18/2019	3/7/19	Dec 2018	196,350.53
5/18/2017	4/6/17	Jan 2017	119,889.40	5/16/2019	4/4/19	Jan 2019	113,547.83
6/15/2017	5/15/17	Feb 2017	122,469.91	6/20/2019	5/10/19	Feb 2019	132,871.83
	Total		\$1,689,937.27		Total		\$1,744,214.82

2017-2018				2019-2020			
Report date	Chck date	SPA date	<u>Amount</u>	Report date	Chck date	SPA date	<u>Amount</u>
7/20/2017	6/8/17	Mar 2017	152,294.51	7/18/2019	6/7/19	Mar 2019	152,017.84
8/17/2017	7/7/17	Apr 2017	123,242.98	8/15/2019	7/15/19	Apr 2019	139,490.52
9/21/2017	8/11/17	May 2017	132,056.36	9/19/2019	8/8/19	May 2019	138,741.56
10/19/2017	9/15/17	June 2017	156,096.53	10/17/2019	9/16/19	June 2019	161,104.01
11/16/2017	10/9/17	July 2017	116,929.97	11/21/2019	10/10/19	July 2019	136,418.68
12/20/2017	11/14/17	Aug 2017	119,006.13	12/19/2019	11/13/19	Aug 2019	133,792.89
1/18/2018	12/12/17	Sept 2017	189,003.42	1/16/2020	12/6/19	Sep 2019	155,461.86
2/15/2018	1/8/18	Oct 2017	148,148.07	2/20/2020	1/13/20	Oct 2019	137,557.60
3/15/2018	1/31/18	Nov 2017	164,394.60				
4/19/2018	3/9/18	Dec 2017	227,333.88				
5/17/2018	4/9/18	Jan 2018	131,206.03				
6/14/2018	5/10/18	Feb 2018	129,615.83				
	Total		\$1,789,328.31		Total		\$1,154,584.96

Total Collected \$10,88	36,860.47
-------------------------	-----------

HC MUD 132 TexStar Logic Rate Sheet

1	\sim	~	0	\sim	m	\sim
L.	U	U	IC.	U	К	G

LOGIC.ORG						
Report date	Rate	Net.Asset.Value.	<u>Deposits</u>	<u>Withdrawals</u>	Account Balance	Market Balance
5/31/2016	0.5496	1.000086	\$0.00	\$0.00	\$0.00	\$0.00
6/30/2016	0.5640	1.000142	\$0.00	\$0.00	\$0.00	\$0.00
7/31/2016	0.5740	1.000380	\$2,150,000.00	\$0.00	\$2,150,000.00	\$2,150,817.00
8/31/2016	0.6218	1.000350	\$1,504.84	\$0.00	\$2,151,504.84	\$2,152,257.87
9/30/2016	0.7248	1.000310	\$1,281.69	\$0.00	\$2,152,786.53	\$2,153,453.89
10/31/2016	0.8112	1.000469	\$0.00	\$0.00	\$2,152,786.53	\$2,153,796.19
11/30/2016	0.8364	1.000251	\$1,483.21	-\$377,981.89	\$1,776,287.85	\$1,776,733.70
12/31/2016	0.8791	1.000251	\$2,757.88	\$0.00	\$1,779,045.73	\$1,779,492.27
1/31/2017	0.9642	1.000225	\$0.00	\$0.00	\$1,779,045.73	\$1,779,446.02
2/28/2017	0.9716	1.000157	\$401,456.79	\$0.00	\$2,180,502.52	\$2,180,844.86
3/31/2017	1.0089	1.000063	\$3,324.68	\$0.00	\$2,183,827.20	\$2,183,964.78
4/30/2017	1.0739	1.000059	\$0.00	\$0.00	\$2,183,827.20	\$2,183,956.05
5/31/2017	1.0761	1.000019	\$3,925.22	\$0.00	\$2,187,752.42	\$2,187,793.99
6/30/2017	1.1333	1.000000	\$2,037.89	\$0.00	\$2,189,790.31	\$2,189,790.31
7/31/2017	1.2408	1.000000	\$0.00	\$0.00	\$2,189,790.31	\$2,189,790.31
8/31/2017	1.2660	1.000850	\$402,307.54	\$0.00	\$2,592,097.85	\$2,594,301.13
9/30/2017	1.2827	1.000030	\$2,495.69	\$0.00	\$2,594,593.54	\$2,594,671.38
10/31/2017	1.2845	1.000011	\$722,735.38	\$0.00	\$3,317,328.92	\$3,317,365.41
11/30/2017	1.2913	1.069500	\$5,873.02	\$0.00	\$3,323,201.94	\$3,554,164.47
12/31/2017	1.3784	1.176200	\$0.00	\$0.00	\$3,323,201.94	\$3,908,750.12
1/31/2018	1.5224	1.177000	\$1,203,890.35	\$0.00	\$4,527,092.29	\$5,328,387.63
2/28/2018	1.5898	1.170000	\$4,963.47	\$0.00	\$4,532,055.76	\$5,302,505.24
3/31/2018	1.7228	1.290000	\$5,527.08	\$0.00	\$4,537,582.84	\$5,853,481.86
4/30/2018	1.9293	1.280000	\$6,639.38	\$0.00	\$4,544,222.22	\$5,816,604.44
5/31/2018	2.0273	1.290000	\$7,205.52	\$0.00	\$4,551,427.74	\$5,871,341.78
6/30/2018	2.1078	1.300000	\$15,735.01	\$0.00	\$4,567,162.75	\$5,937,311.58
7/31/2018	2.1750	1.300000	\$1,000,000.00	\$0.00	\$5,567,162.75	\$7,237,311.58
8/31/2018	2.1843	1.300000	\$16,925.13	\$0.00	\$5,584,087.88	\$7,259,314.24
9/30/2018	2.2112	1.300000	\$8,517.48	\$0.00	\$5,592,605.36	\$7,270,386.97
10/31/2018	2.3320	1.300000	\$11,076.96	\$0.00	\$5,603,682.32	\$7,284,787.02
11/30/2018	2.4072	1.300000	\$0.00	\$0.00	\$5,603,682.32	\$7,284,787.02
12/31/2018	2.4805	1.300000	\$22,914.14	\$0.00	\$5,626,596.46	\$7,314,575.40
1/31/2019	2.5949	1.300000	\$12,399.38	\$0.00	\$5,638,995.84	\$7,330,694.59
2/28/2019	2.6090	1.300000	\$11,285.84	\$1,300,000.00	\$6,950,281.68	\$9,035,366.18
3/31/2019	2.6015	1.300000	\$13,621.30	\$246,381.64	\$7,210,284.62	\$9,373,370.01
4/30/2019	2.5838	1.300000	\$0.00	\$0.00	\$7,210,284.62	\$9,373,370.01
5/31/2019	2.5410	1.300000	\$30,905.73	\$0.00	\$7,241,190.35	\$9,413,547.46
6/30/2019	2.4927	1.300000	\$14,833.27	\$0.00	\$7,256,023.62	\$9,432,830.71
7/31/2019	2.4550	1.300000	\$15,129.11	\$0.00	\$7,271,152.73	\$9,452,498.55
8/31/2019	2.2952	1.300000	\$263,331.27	\$0.00	\$7,534,484.00	\$9,794,829.20
9/30/2019	2.1733	1.300000	\$13,907.47	\$0.00	\$7,548,391.47	\$9,812,908.91
10/31/2019	2.0578	1.300000	\$13,192.73	\$0.00	\$7,545,591.47 \$7,561,584.20	\$9,830,059.46
11/30/2019	1.8429	1.300000	\$498,433.72	\$0.00	\$8,060,017.92	\$10,478,023.30
12/31/2019	1.8173	1.300000	\$262,647.24	\$0.00	\$8,322,665.16	\$10,478,023.30
1/31/2020	1.7978	1.300000	\$25,247.89	-\$380,000.00	\$7,967,913.05	\$10,358,286.97
110 112020	1.7070	1.000000	Ψ <u>2</u> 0,241.03	-φυσυ,υυυ.υυ	φ1,501,813.03	φ10,336,266.97

INVESTMENT REPORT, AUTHORIZATION AND REVIEW

Report for

Harris County MUD #132 AAAm Prepared for the reporting period ("Period") from

1/1/2020

to

1/31/2020

Investment Pools	Rate	Beginni	ng Value for	Period	Gain (Loss) to	Deposits or	Endin	g Value for F	eriod eriod
fund		Book	N.A.V.	Market	Market Value	(Withdrawals)	Book	N.A.V.	Market
OP Logic (TexStar)	1.7978%	8,322,665.16	1.30000	10,819,464.71	0.00	(354,752.11)	7,967,913.05	1.30000	10,358,286.97
	1.7978%	8.322.665.16		10.819.464.71	0.00	(354,752,11)	7.967.913.05		10,358,286.97

Certificates of Deposits		Purchase	Term in	Begin Value	Interest accrued	Deposits or	Ending Value	Date of	Date of
fund		Value	Days	for Period	this period	(Withdrawals)	for Period	Purchase	Maturity
OA Texas Exchange Bank	2.26%	246,072.27	182	248,022.51	472.32	0.00	248,494.83	8/26/2019	2/24/2020
OA Central Bank	2.10%	240,000.00	366	241,643.18	428.05	0.00	242,071.23	9/4/2019	9/4/2020
OA Austin Capital was Libertab	2.05%	240,000.00	366	241,536.66	417.86	0.00	241,954.52	9/9/2019	9/9/2020
OA Cadence Bank	2.45%	240,000.00	366	244,027.40	499.40	0.00	244,526.79	4/26/2019	4/26/2020
OA Third Coast Bank	2.60%	246,267.74	366	250,267.40	543.81	0.00	250,811.21	5/18/2019	5/18/2020
OA ICON Bank	2.75%	240,000.00	366	243,309.04	563.13	0.00	243,872.17	7/2/2019	7/2/2020
OA Allegiance Bank	2.25%	240,000.00	366	242,589.04	458.63	0.00	243,047.67	7/10/2019	7/10/2020
	2.3520%	1,692,340.01	366	1,711,395.22	3,383.21	0.00	1,714,778.43		138
total investments	1.8756%	10,015,005.17	366	12,530,859.93	3,383.21	(354,752.11)	9,682,691.48	wam:	26

Compliance Statement.

The investments (reported on above) for the Period are in compliance with the investment strategy expressed

in the District's Investment Policy and the Public Funds Investment Act.

Review.

This report and the District's Investment Policy are submitted to the Board for its review and to make any changes thereto as determined by the Board to be necessary and prudent for the management of District funds.

Signatures.

Myrtle Cruz, Inc. Vinvest.xls version 2.4

Investment Officer

(places sign & data)

Karrie Kay - Recent PFIA/Training Date: 10/2017

Bookkeeper (Myrtle Cruz Ar

Karrie Kay - Recent PF Training Date: 10/2017





Harris County MUD 132
Operations Report for the month of
January-20
2/20/2020

Allen Jenkins

Senior Account Manager

alla Jahis

Executive Summary

Previous Meeting Action Item Status

Item	Location	Description	Status		
MR meter change out	Dist. Area		Meters have been ordered		

Current Items Requiring Board Approval

Request	Location	Description	Est. Cost
None			

Compliance Summary

- Water Distribution -- Monthly Bacteriological Samples were taken throughout the district. All came back compliant (no coliform found, no E. coli found).
- Current Annual Avg. CL2 Res. 1.96 Mg/l
- Wastewater Collection All Compliant

Operations Summary:

- Potable Water Production
- Total water Billed for the month 18,231,000
- Total water Pumped for the month 21,056,000
- Accountability 88.3%
- Potable Water Distribution
- Repaired 4 Tap line leaks
- Repaired 2 Main Breaks
- Performed 1 Level and sods
- Performed TCEQ Inspection

- Repaired the Lights at WP # 1
- Sanitary Sewer Collection
- There were 3 sewer stoppages in the district
- Builder Services / Inspection
- Customer Care
- Delinquent letters mailed 98
- Delinquent Tags Hung 30
- Disconnects for non-Payment 4
- No write offs this month
- 1 account for Consideration to send to Collections totaling \$124.62



OPERATIONS EXPENSES:			January 2020	8 MONTHS YTD
BASIC OPERATIONS			\$10,907.50	\$91,530.00
POSTAGE, MAILING, COPIES, ETC.			3,994.75	34,840.64
WATER TAPS NO.	0 RESIDENTIAL, 0 0	COMMERCIAL	0.00	1,355.00
SEWER TAPS NO.	0 RESIDENTIAL, 0		0.00	500.00
WATER PLANT MAINTENANCE	O NEOIDENTINE, O	OOMMEN (OI) (E	6,412.72	84,399.55
WATER LINE MAINTENANCE			31,121.66	307,828.46
SEWER LINE MAINTENANCE/DRAIN	NAGE DITCH		23,727.39	257,638.43
TEMPORARY METER	WIGE BITOIT		0.00	0.00
BUILDER LOT INSPECTION			35.00	70.00
LIFT STATION MAINTENANCE			2,054.84	93,294.05
ADMINISTRATIVE			54.28	1,303.63
CREDIT MEMO			0.00	188.09
CREDIT WEWO			0.00	100.03
TOTAL AMOUNT INVOICED			\$78,308.14	\$872,571.67
MAINTENANCE COSTS FOR LIFT S	TATION NUMBER 1		\$1,319.86	\$69,015.99
BUILDER DAMAGES	CURRENT	30-60 DAYS	60-90 DAYS	OVER 90 DY
CITY OF HOUSTON	\$0.00	\$0.00	\$0.00	\$16,369.06
SHAW DRILLING	\$0.00	\$6,518.49	\$0.00	\$0.00
	\$0.00	\$0.00	\$0.00	\$0.00
	\$0.00	\$0.00	\$0.00	\$0.00
	\$0.00	\$0.00	\$0.00	\$0.00
TAP ACTIVITES				
WATER TAP FEES	0 RESIDENTIAL,	0 COMMERC	\$0.00	\$1,050.00
SEWER TAP FEES	0 RESIDENTIAL,	0 COMMERC	0.00	\$100.00
OTHER FEES/TEMP MTR	0 RESIDENTIAL,	2 COMMERC	350.00	\$425.00
ASSESSMENT FEES/BUILDER DEF	POSIT		0.00	\$6,594.00
ENDING NUMBER OF WATER CON		ENTIAL		1744
ENDING NUMBER OF WATER CON				197
ENDING NUMBER OF SEWER CON				1822
WATER BILL RECEIVABLES				
30 DAY				\$10,418.05
60 DAY				1,211.42
90 DAY				1,504.27

WATER PLANT OPERATIONS:

	BEGINNING	ENDING	GALLONS	GALLONS
TOTAL WATER PUMPED	12/27/2019	1/24/2020	21,056,000	241,169,000
AMOUNT FLUSHED & WATER BREA	KS & 151 Intercon	nect	365,600	4,976,151
AMOUNT BILLED			18,231,000	210,076,000
ESTIMATED INTERCONNECTION US	AGE THIS PERIC	D FROM 152	0	0
PERCENT BILLED VS. PUMPED (INC	LUDES INTERCO	NN) 4	88.32%	89.17%
GALLONS COMMERCIAL, APARTME	NTS, IRRIGATION	1	8,645,000	85,872,000
GALLONS RESIDENTAIL			9,586,000	137,430,000

HARRIS COUNTY MUNICIPAL UTILITY DISTRICT NO. 132 MAJOR MAINTENANCE SUMMARY January 2020



LIFT STATION MAINTENANCE

1. There are no major maintenance items to report this month.

SEWER LINE MAINTENANCE

1. Jet and cleaned sewer overflow at 7719 Hurst Forest on December 31, 2019.

Cost: \$2,265.47

2. Jet the sewer main to remove the sewer stoppage at 8118 Seventeenth Green on December 31, 2019.

Cost: \$1,066.09

3. Purchased degreaser for the sanitary sewer mains on January 6, 2020.

Cost: \$908.59

4. Investigated possible sewer stoppage at 19615 Pine Cluster on January 26, 2020. Sewer main was clear, notified customer.

Cost: \$527.41



WATER LINE MAINTENANCE

1. Isolated, exposed and repaired the leaking water main at 20914 Atascocita Point on December 30, 2019. Backfilled and cleaned the area.

Cost: \$3,507.10

2. Isolated, exposed, removed and replaced the long service line at 8423 Atascocita Lake Way on January 2, 2020. Replaced the meter box, backfilled and cleaned the area.

Cost: \$2,922.87

3. Exposed, removed and replaced the leaking service line at 20415 Woodsong Court on January 21, 2020. Backfilled and cleaned the area.

Cost: \$2,375.39

4. Isolated, exposed, removed and replaced the leaking service line at 8318 Bunker Bend on January 20, 2020. Backfilled and cleaned the area.

Cost: \$1,471.84

5. Isolated, exposed and repaired the leaking water main at 8727 Pines Place on January 9, 2020. Backfilled and cleaned the area.

Cost: \$2,578.32

6. Isolated and exposed the water main at 7503 Kings River Drive on January 17, 2020. Reset the 2" valve on the main. Leveled the area and replaced the sod on January 30, 2020.

Cost: \$3,475.19

7. Exposed and repaired the leaking water line at 7702 Pinehurst Shadow on January 17, 2020. Backfilled, cleaned, leveled the area and replaced the sod on January 30, 2020.

Cost: \$5.211.67



WATER PLANT MAINTENANCE

1. Performed TCEQ inspection of district water plant facilities on January 15, 2020.

Cost: \$509.82

2. Purchased materials and repaired the lights and security system at Water Plant 2 on January 10, 2020.

Cost: \$840.04



ADMINISTRATIVE MAINTENANCE

1. There are no major maintenance items to report this month.



REQUEST BEING PRESENTED



PENDING

HARRIS COUNTY MUNICIPAL UTILITY DISTRICT NO. 132 HISTORICAL MAJOR MAINTENANCE SUMMARY Jan-20

	WATER PLANT #1	
REPAIR DATE	DESCRIPTION	COST
	INSTALLED SECURITY SYSTEM	\$1,680 12
Feb-15	REPAIR LEAK ON PO4 PUMP	\$685.36
	REPLACED BP3 OVERLOAD RELAT	
	REPLACED MERCOID SWITCH	\$975 87
	REPLACED AIR LINE	\$600 49
	INSTALLED WELL LOANER MOTOR REPAIRED WELL I	\$1,320 23 \$53 468 64
	WASHED AND CLEANED HPT	\$1 007 26
Fah.16	INSTALLED WRELESS PHONE SERVICE	\$741.03
	WIRED IN BOOSTER PLMP 1	\$549.83
	INSTALLED ALTITUDE GAUGE	\$591 72
	REPLACED 12" CHECK VALVE	\$3,424 14
	INSTALL AUTO DIALER LOANER	\$942.36
	CLEAN GST 1	\$15 892 56
	REPAIRED ATS	\$4,949.32
	ANNUAL WELL TEST	3550 00
	REPAIRED AUTO DIALER	\$1 615 31
	REPLACED SOIL AND SEED	\$1 354 62
	REMOVED MANWAY	\$546 88
	CLEANED THE GST AND HPT	\$2,254 55
	REPAIRED BLEACH TANK DISPLAY	\$727.59
	CONNECTED AIR COMPRESSOR TO HPY REMOVED MANWAY	\$1 504 71 \$559.50
	REPAIRED BLEACH LINE	\$667.10
	CLEANED THE GST	\$4,770.49
	REINSTALLED MANWAY	\$769.91
	CLEANED GST AND HPT	\$6 234 49
	REPLACED BP CONTACTS 8 VAP 2	\$6 923 54
	REMOVED MANNAY	\$671.69
	CLEANED THE GST	\$1,782.73
Sep-17	REPLACED WELL MOTOR	\$42 445 70
Dec-17	REMOVED MANWAY	\$559.83
Dec-17	CLEANED GST 1, HPT 1 AND 3	\$3,054.39
	CLEANED WELL CONTACT	\$908.26
	REPAIRED HOA BP3	\$624.88
	REINSTALLED MANWAY	\$873.74
	REPLACED GASKET, REINSTALLED MAN	\$1,357 94
	REPLACED BATTERIES	\$585.43
	REINSTALLED MANWAY	5891 83
	REPLACED MANWAY GASKET	\$858.36
	REMOVED MANWAY GST 2	\$836.69
	CLEANED GST 2 REINSTALLED MANWAY	\$5 101 70
	REPLACED AIR CONDITIONER	\$582.67 \$1,117.29
Aug. 18	REPLACED AIR COMPRESSOR BELT	\$2,257.20
Aug. 18	REPLACED BP2 PACKING	\$647.68
	REPAIRED LEAKING AIR RELEASE VALVI	
	REPLACED SOFT START	\$10,621.03
	REPLACED AIR RELEASE VALVE	\$579 3
	REPAIRED WELL MOTOR	\$29 801 20
	REPLACED HOA SWITCH	\$877.35
	REPLACED BLEACH PUMP	\$2,400,00
Jun-19	REPLACED AC PRESSURE SWITCH	\$1,031.91
Jul-19	INSTALLED BACKUP BLEACH PUMP	\$2,400.00
Aug-19	REPLACED SOIL FROM BLEACH LEAK	\$2,453.99
Oct-19	ADJUST A.C BELT	\$732.37
	CALIBRATE PLC	52.878 74
	REPLACE A.C BELT	\$1 274 35
Oct-19	WELL TESTING	\$1 210 00
	TOTAL	5238,080,13

MATERIA DI ANTE CO	
WATER PLANT #2	
REPAIR DATE DESCRIPTION	
DATE DESCRIPTION	COST
Jan-15 INSTALLED SECURITY SYSTEM	\$1 321 60
Jan-15 INSTALLED SECURITY SYSTEM Jan-15 REPLACED HPT PRESSURE SWITCH Feb-15 REPLACE VENT SCREEN ON GST 2	\$716.84
Feb-15 REPLACE VENT SCREEN ON GST 2	5523 32
Apr-15 TIGHTENED WELL PHASE CONNECTION	
Jun-15 RESET SOFT START	\$1,287.40
Jun-15 REPLACED BOOSTER PUMP 2 BREAKER	\$5.977.91
Aug-15 REPLACED WELL MOTOR	\$32,302.60
Sep-15 REMOVED MANWAY	\$538.65
Oct-15 REPAIRED WELL METER	\$4,364.80
Oct 15 CLEANED HPT Feb-16 REPAIRED BOOSTER PUMP MOTOR 1 Nov-15 REPLACED GENERATOR TRANSFER SWITC Apr-16 REPLACED OVERLOAD BLOCK	\$815 35
Feb-16 REPAIRED BOOSTER PUMP MOTOR 1	\$4 199 53
Nov-15 REPLACED GENERATOR TRANSFER SWITC	\$18.063.27
	\$1,039 57 \$550 00
Nov-16 ANNUAL WELL TEST Nov-16 PULLED BOOSTER PUMP MOTOR 3	\$517 22
Dec-16 DEWIRED AND WIRE D BP MOTOR 3	31,493 65
Dec-16 REPAIRED BP MOTOR 3	\$5,696 21
Dec-16 REPLACED HPT PROBES	\$967.55
Jan-17 PULLED BP2 MOTOR	\$1,196.50
Feb-17 REINSTALLED BP MOTOR I	\$3,631 57
May-17 INVESTIGATED GENERATOR TRANSFER	\$559 17
Aug-17 CHECKED IN WATER PLANT 1 AND 2	\$509.73
Sep-17 REINSTALLED MANWAY	\$615.16
Nov-17 CLEANED AND REINSTALL MANWAY GS	
Sep-17 VACTORED AND CLEANED GST	\$3.995 07
Feb-18 INSTALLREMOVE TEMP WIRING	\$577 68
Feb-18 REPLACE CHEMICAL ROOM BREAKER	5716 34
Anr-18 INSTALLED LOANER BREAKER	\$1.742.50
April 8 955, and across our section to write on a	\$846.72
Apr-18 REPLACED BOUTS ON SECURITY LIGHT FOLE May-18 PUCHASED CONTROL TRANSFORMER May-18 REPLACED BOOSTER PUMP 3 STARTER	54.790 72
May-18 REPLACED BOOSTER PUMP 3 STARTER	54.232 10
Aug-18 REPLACED SITE GLASS AND SUPPORTS	\$736.20
Sep-18 REPLACED BP MOTOR 1	\$5 992 59
Sep-18 REPAIR BP2	\$5 041 69
Nov-18 REPLACED 12" GATE VALVE	\$3 749 19
Dec-16 INSTALLED LEVEL TRANSDUCER	\$1 146 42
Jan-19 REINSTALLED MANWAY	51.063 43
Feb-19 SET GST CONTROLS	\$612 69
Fab-19 REPLACED WELL MOTOR CONTACTS	\$1,637.41
Feb-19 PURCHASED AIR RELEASE VALVE	\$2,490.40
Mar-19 REINSTALLED GST 2 MANWAY	\$859 65
Mar-19 GLEANED GST 2	\$4 950 00
Apr-19 CLEANED AIR RELEASE VALVE	\$951 30
May-19 REPLACED TIMER	\$1.015.88
Jun-19 REPLACED BLEACH PUMP	\$2 400 00
Jun-19 REPLACED LEAKING BLEACH PIPE	\$617.12
Jun-19 REPLACED LEAKING BLEACH PIPE Jul-19 INSTALLED BACKUP BLEACH PUMP	\$2 400 00
Jul-19 INSTALLED BACKUP BLEACH PUMP	\$2,400.00
Jun-19 ADJUSTED MILTRONICS	\$1,123.22
Nov-19 REPAIR AIR RELEASE VALVE	\$543 16
Jan-20 REPAIRED LIGHTS SECURITY	\$840.04
TOTAL	\$146 029 07
IVIAL	3140 023 07

REPAIR DATE	DESCRIPTION	COST
	NSTAUGO BECUAITY BYSTEM	\$1 288 0
	REPLACED WENERATOR PATTER ES	\$667 C
	RESET BENERATOR ANNUALINA	\$610.5
	RESET UPT POMP :	\$1 482 4
	MOTATORED LIFT STATION	\$3,005 9
	FABRICATED FAME.	\$830 6
	NSTALLED BATTERY 3-ARGER	\$555 1
	DERAGRED LATIPUVPS	\$2 080 8
	REPLACEDINATURAL DADING	\$1,130 4
	MCO-FIED CHECK VALUE REINSTALLED LP3	\$1 629 1
	ME NOTAL SEMILARS SLEANED LAT STATICS.	528 429 5
	CLEANED LET	\$1,402.6
	StEANED BOTH LPS	\$2,012.4
	FURCHASE ST FUMES	\$85 987 9
	Published Cupanic 77 Pumps	\$1 903 7
	NSTALL D 3	\$1 280 7
	REPURCED BREAKERS AND OVER DADS	\$6,292.4
	Published CLEAN UP 1 AND 3	5918 1
	CLEANED OFF STATION AFTER HURA CANA	\$9,682.8
	REPLACED RELAYS	3601 4
	REFLACED VENZ	\$2,133.5
	REPLACED SEMBRATOR BATTER ES	\$1 091 7
	PULLED AND CLEANED LET PLARE	\$1.112.3
	PULLED AND CLEANED LET PUMPS	5847.7
	Politica and diseased, an elimes	\$955 C
	REAPRIED SUICE RAILS	\$1.067.0
	PULL SP2	\$1,102.0
	REPLACE DAMPENER	\$916 2
	CLEASED LIFT STATICS	\$5,459.6
	REPLACED SURGE FROM 21 CM	51 088 4
	PARTALLED CONTROL PANEL EXPAUST FOR	\$2,303.9
Nov-18	REPARED RAILS	\$2 661 1
	NSTAILED SOFT START	\$2,792.4
	REPARED LIFT PUVP 2	\$17 500.5
	WARD IN AND TESTED UP2	\$566.8
	PLACED UP :	\$989 5
Dec-18	PURCHASED QUICE RAIL BRACKET	\$825 0
	REPARED LP 1	\$18,168.4
Apr-18	REPARED MIXER FUMPS	\$1,531 6
	PULL (P3	\$516.4
May-19	CLEANED LIFT STATION DUE TO GREASE	
Jun-19	REPLACED SENERATOR BATTERIES	\$643.6
	REPLACED LPS CONTACTS	\$1,722 8
	PULLUP 2	\$1.053 7
	WRE IN AND TEST LP2	\$1,071 0
	PICK UP DELIVER VINERS	\$536 0
	REPARED LPS CHECK VALVE	\$2 761 3
Dec-19	ADDITIONAL USICI, BANTAG	\$6,068 0
	TOTAL	\$255,842,9

	LIFT STATION #2	
REPAIR		
DATE	DESCRIPTION	COST
Acr. 16	DERAGGED PUMPS	\$1 392 91
	INSTALLED NEW CABLE HOLDERS	\$1 073 97
	CLEANED LIFT STATION	\$859.60
	NO POWER TRANSFER SWITCH GLITCH	\$1 463 09
	CLEANED ATS AFTER HURRICANE	\$582.88
	PULLED LP3	\$715.18
	REPLACED LP3	\$12 164 02
Jun-18	CLEANED LIFT STATION	\$2 246 24
Sep-18	REPLACED GENERATOR	\$37 950 00
	REPLACED LP2 IMPELLER	\$3 968 13
Dec-18	REPLACED LP1 IMPELLER	\$3 982 48
Jan-19	REPLACED LP 1 HANDLE	\$715 74
May-19	CLEANED LIFT STATION	\$2,020 88
Dec-19	PULL AND CLEAN LP1	\$563.98
Dec-19	UPDATE DIALER	\$537 73
	TOTAL	\$70 236 83

	LIFT STATION #3	
REPAIR		1
DATE	DESCRIPTION	COST
Jan-15	INSTALLED SECURITY SYSTEM	\$1.311.01
Feb-15	REPLACED CONTACTS ATS	\$649.23
Nov-15	REPAIRED LP1	\$5,357.65
Mar-16	REPAIRED GATE	\$534 50
Oct-16	CLE ANED LS	\$875 36
May-17	CLE ANED LIFT STATION	\$803 15
Aug-17	PULLED AND INSPECT LP3	\$550 62
Aug-17	PULLED AND CLEANED LP3	\$680 32
Sep-17	REPLACED POWER SUPPLY	\$1 224 58
	REPLACED MERCOID SWITCH	\$569 33
	BYPASSED PUMP SET POINTS	\$709.56
	REPLACED AUTO DIALER	\$2.277.96
Apr-18	REPLACED ATS	\$5,681 63
Apr-18	DEVIRED LP2 SET UP BYPASS	\$656 50
	RETURNED RENTAL BYPASS PUMP	\$811.00
	VACTORED LIFT STATION	\$1,932 74
	REPLACED GENERATOR	\$37,950.00
Jan-19	REPLACED FLOODED EQUIPMENT	\$8 500 00
Apr-19	REPLACED AIR CELL	\$733 86
May-19	CLEANED LIFT STATION	\$1 428 43
	TOTAL	\$72,637.53

WATER LINE REPAIRS PAIR ADDRESS	cost	Dec-16 7501 FM 1960 EAST - C Feb-17 20006 LUCIA - I Jan-17 20266 IVY POINT - C	52 5
1:15 3627 PINES PLACE - C	\$4 328 75	Feb-17 8102 TWELFTH FAIRWAY - C Mai-17 8319 LAUREL LEAF - C	5
15 ATASCOCITA TRACE;ATASCOCITA RI	\$1.863.59	Mar-17 20010 FAWN HOLLOW - C	
15 W LAKE HOUSTON,FM 1960	\$1.736.47	Mar-17 8739 PINES PLACE - C	
15 20350 ALLEGRO SHORES - I	\$1,148 67	Apr-17 19926 EIGHTEENTH FAIR WAY - I	
15 8338 ATASCOCITA LAKE WAY - C	\$2,408 44	Apr-17 19510 SUNCOVE -C	
5 8406 ATASCOCITA LAKE WAY · C 5 21222 ATASCOCITA PLACE · I	\$2,491,30 \$2,135,64 \$4,643,85	May-17 8619 PINES PLACE - C May-17 20335 ACAPULCO COVE - I May-17 8323 LAUREL LEAF - C	
15 PINE ECHO PINE SHORES - C 15 KINGS RIVER: ATASCOCITA SHORES	\$4,643.85 \$2,467.00 \$57,350.34	May-17 8323 LAUREL LEAF - C May-17 7815 MAGNOLIA COVE CT Jun-17 8750 FM 1960 E	
15 7803 LAKE MIST - C 15 20422 PERRYOAK - C 15 8203 MAGNOLIA GLEN - I	\$3,480 62 \$2,861 71	Jun-17 8750 FM 1950 E Jun-17 8811 PINE SHORES DR Jun-17 20411 SPOONWOOD DR	
15 20315 ARROW COVE - C	\$3,915,68	Jun-17 20411 5M 1960 E	
15 PINE ECHO, PINE SHORES - I	\$3,967,68	Jun-17 7413 FM 1960 E	
15 20339 ATASCOCITA SHORES - C	\$6,434 08	Jul-17 20323 SUNNY SHORES - I	
15 CLEANED AND OPERATED VALVES	\$10,293 06	Jul-17 REPAIRED 7 COMMERCIAL METERS	
-15 19611 PINE CLUSTER - C	\$1 263 90	Jul-17 REPAIRED 5 COMMERCIAL METERS	
-15 7903 DEATON - C	\$2,727 43	May-17 MATERIALS FOR 16 VALVES	
-15 8003 HURST FOREST - C	\$993 98	Jul-17 INSTALLED INTERCONNECT VALVE	
-15 19711 HURSTWOOD - C	\$993 98	Jul-17 7915 DEATON - I	
15 20510 SUNNY SHORES - C	\$3.199.05	Aug-17 9018 PINE CUP DR	
15 20206 ATASCOCITA LAKE	\$1,366.75	Aug-17 20310 Arrow Cove Dr	
-15 8334 BUNKER BEND - C -15 7802 HURST FOREST - C -15 8315 SHORE GROVE - C	\$7,911 10 \$1 788 86 \$514 21	Sep-17 8323 REBAWOOD - C Sep-17 8026 SEVENTEENTH GREEN - I	
15 20543 ATASCOCITA SHORES - C 15 8723 PINES PLACE - C	\$3.394 63 \$3.747 85	Sep-17 7807 CHERRY PLACE CT - C Oct-17 8930 SHORE VIEW - C Oct-17 8723 PINES PLACE - C	
15 20506 ATASCOCITA SHORES - C	\$3 661 63	Oct-17 8030 TWELFTH FAIRWAY - C	
15 20310 SPOONWOOD - C	\$11.368.97	Oct-17 20422 WOODSONG - C	
5 7065 FM 1960 - I	\$1 182 14	Oct-17 19611 PINE ECHO - C	
5 7710 HURST FOREST - C	\$4 325 73	Oct-17 20510 PERRYOAK - C	
IS 8906 SHORE VIEW - I	\$1.691.54	Jul-17 8300 FM 1960 METER	
IS 18607 AUTUMN CREEK - C	\$2.661.06	Oct-17 8610 TIMBER VIEW - C	
15 8331 LAUREL LEAF - C	\$3,068 52	Oct-17 8410 BUNKER BEND - C	
15 19523 AUTUMN CREEK - C	\$5,227.53	Nov-17 20430 PERRYOAK-C	
15 6300 FM 1960	\$5,442.06	Dec-17 KINGS PARKWAY - HYDRANT -	
15 20319 ATASCOCITA SHORES	\$9,045.70	Dec-17 ATASCA OAKS - HYDRANT	
15 19666 HURSTWOOD - C	\$2,863 62	Dec-17 ATASCA OAKS-KINGS PARKWAY - HYDRANI	
15 7807 BEAVER LAKE - C	\$6,303 04	Dec-17 8423 REBAWOOD - C	
5 3930 SHOREVIEW - C	\$1.034 92	Dec-17 20419 ATASCOCITA SHORES	
5 8218 AMBER COVE - C	\$1.171 50	Jan-18 8010 REBAWDOD - C	
5 8022 TWELFTH FAIRWAY - C	\$12 269 95	Jan-18 ATASCA OAKS HYDRANT	
5 19703 SWEET FOREST - C	\$1,919 39	Jan-18 20015 LEGEND OAKS - C	
5 20407 SUNNY SHORES - C	\$2 556 33	Jan-18 8726 TIMBER VIEW - C	
5 19515 GAMBLE OAK - C	\$1,568 42	Feb-18 8118 PINE GREEN - C	
5 20006 LEGEND OAK - C	\$4.049.35	Feb-18 8603 SUMMIT PINES - C	
5 20339 ALLEGRO SHORES - C	\$4.935.76	Mar-18 8338 ATASCOCITA LAKE WAY - C	
5 20411 PERRYOAK - I 5 20115 MAGNOLIA BEND - C	\$1,902 17 \$1,644 72	Mar-18 8731 PINES PLACE - C Apr-18 8214 SHOREGROVE - C Apr-15 20503 ATASCOCITA SHORES - C	
6 8218 AMBER COVE - I	\$1 903 00	Apr-18 20503 AFASCOCITA SHOKES - C	
5 20014 EIGHTEENTH FAIRWAY - I	\$6 256 40	Apr-18 3019 REBAWOOD - C	
5 20115 ATASCOCITA SHORES - I	\$4.903 00	Apr-18 3331 LAUREL LEAF - C	
6 8007 SEVENTEENTH GREEN - C	\$2,936.31	Apr-18 19918 EIGHTEENTH FAIRWAY - C	
6 19511 SWEETGUM FOREST - C 15 8502 PINE SHORES - I	\$2 225 98 \$2,102 69	Apr-18 20419 SPOONWOOD - C Apr-18 7814 TWELFTH FAIRWAY - C May-18 8014 PINE CUP - C	
15 20015 PINEHURST BEND - I	\$556 01	May-18 3014 PINE COP - C	
16 8230 MAGNOLIA GLEN - C	\$1 959 73	May-18 19520 PINEHURST TRAIL - C	
16 20510 RIVERSIDE PINES - C	\$6.046 17	May-18 ATASCA OAKS,FM 1960-C	
3 20010 RIVERSIDE PINES - C 3 20013 HURST FOREST - C 3 20010 EIGHTEENTH FAIRWAY - I	\$4 834 19 \$3,280 48	May-18 20502 RIVERSIDE PINES - I Jun-18 20507 PINEHURST BEND - I	
6 8014 PINE CUP - I	\$2.097.78	Jun-18 8211 LAKE SHORE VILLA - I	
6 20315A SUNNY SHORES - C	\$3.048.30	Jun-18 8710 FM 1960	
15 8300 FM 1960 EAST - C	\$2.444 52	Jun-18 20263 ATASCOCITA SHORES - I	
16 19619 GAMBLE OAK - C	\$3.442 58	Jun-18 8735 PINES PLACE - I	
16 8202 SHORE GROVE - C	\$1,601 23	Jun-18-3734 PINES PLACE - C	
16 19736 SWEET FOREST - I	\$940 57	Jun-18-8750 FM 1960 E	
6 8322 SHOREGROVE - I	\$716 40	Aug-18 20019 SWEETGUM FOREST - I	
6 ATASCA OAKS FV - C	\$2 986 82	Jul-18 8739 PINES PLACE - C	
16 20323 ATASCOCITA SHORES - C	\$3,146,90	Aug-18 8731 PINES PLACE - C	
16 20003 PINEHURST PLACE - C	\$8,421,19	Aug-18 20228 SUNNY SHORES - C	
6 21222 ATASCOCITA PINES - C	\$1.603.25	Aug-18 20607 ATASCOCITA SHORES - C	
8 8202 ARROW COVE - C	\$5.925.15	Aug-18 7806 PINE GREEN - C	
16 8015 SEVENTEENTH GREEN - C	\$2.039.37	Aug-18 ATASCOCITA SHORES	
16 18623 AUTUMN CREEK - C	\$7.138.91	Aug-18 8306 BUNKER BEND - C	
16 8722 SUMMIT PINES - !	\$664 23	Aug-18 20015 LEGEN OAKS - C	
16 19511 NEHOC - I	\$1,042 55	Sep-18 20327 ACAPULCO COVE - C	
16 7807 CHERRY PLACE CT - I	\$2,037 52	Sep-18 8222 AMBER COVE - C	
16 7815 LAKE MIST COURT - I	\$6,193.83 \$2,703.02	Sep-18 2615 SUMMIT PINES - C Oct-18 8519 REBAWOOD - C	
6 19507 AUTUMN CREEK - C 6 20347 ACAPULCO COVE - C 6 7707 PINE CUP - I	\$3,782 50 \$1,962 85	Oct-18 20320 ATASCOCITA SHORES - (Oct-18 20320 ATSCOCITA SHORES - C	
16 8906 SHORE VIEW - I	\$2.270 74	Sop-18 3203 AMBER COVE - C	
16 8319 SHORE VIEW - I	\$1.115 74	Jan-19 20323 ALLEGRO SHORES - C	
6 8523 PINES PLACE - C	\$3.078 73	Jan-19 8954 SHIREVIEW - C	
6 19619 AUTUMN CREEK - 1	\$1.015 41	Jan-19 20526 PERRYOAK - C	
16 8115 PINE GREEN - C	\$1,997 90	Jan-19 20014 EITHGEENTH FAIRWAY - C	
16 20103 MAGNOLIA BEND - C	\$3,567 03	Jan-19 20515 RIVERSIDE PINES - C	
16 8322 SHORE GROVE - I	\$2 416 66	Dec-18 18918 TOWN CENTER - C	
16 8122 TWELFT H FAIRWAY - C	\$2 382 16	Feb-19 8523 ATSCOCITA LAKE - I	
6 20018 PINEHURST PLACE - C	\$969 47	Feb-19 5909 ATASCOCITA RD -1	
6 6725 ATASCOCITA ROAD - C	\$3,655 78	Mar-19 8510 PINES PLACE - C	
16 8010 TWELFTH FAIRWAY - C	\$3 400 30	Mar-19 19511 SHORE VIEW - I	
16 19918 SWEETGUM FOREST - C	\$2 748 21	Mar-19 18915 ATASCA OAKS - C	
16 20015 MAGNOLIA BEND - I	\$1.653.26	Mar-19 7806 BEAVER LAKE - C	
16 6626 FM 1960 EAST - C	\$3.515.75	Mar-19 8247 MAGNOLIA GLEN - J	
-16 8111 PINE GREEN - C	\$2.094.02	Apr-19 8343 ATASCOCITA LAKE WAY - I	
-16 7910 SEVENTEENTH GREEN - C	\$4.720.61	Apr-19 KINGS PARKWAY,FM 1960	
16 20331 ACAPULCO COVE - C 16 20342 ALLEGRO SHORES - C	\$4 653 77 \$4 723 76 \$2 466 99	May-19 8303 ACAPULCO COVE - 1 May-19 8346 ATASCOCITA LAKE WAY - C May-19 DISTRICT AREA - METER FESTING	
17 7514 PINEHURST TRAIL - C 17 8466 ATASCOCITA LAKE WAY - C		Jun-19 7711 PINE CUP-C	
		Jun-19 8019 SEVENTEENTH GREEN - C Jun-19 20007 EIGHTEENTH FAIRWAY - I Jun-19 7211 ATASCOCITA ROAD - I	
		Jun-19 6603 ATASCOCITA ROAD - I Jun-19 8307 LAUREL LEAF - I	
		Jul-19 7525 FM 1960 - I Jul-19 8419 PINE SHORES - C	
		Jul-19 KINGS PARKWAY FV - C Aug-19 8502 FM 1960 - C	
		Aug-19 8300 FM 1960 - C Aug-19 8742 TIMBER VIEW - C	
		Aug-19 8514 PINES PLACE - C Aug-19 20111 EIGHTEENTH FAIRWAY - I	
		Sep-19 5603 PINES PLACE - C	
		Oct-19 19703 SWEETGUM FOREST - 1 Oct-19 20403 WOODSONG - 1	
		Oct-19 8026 TWEFLTH FAIRWAY - C Oct-19 20700 ATASCOCITA SHORES - I	
		Oct-19 SUNNY SHORES - C Oct-19 20230 ATASCOCITA LAKE - C	
		Oct-19 19619 PINE CLUSTER - C Oct-19 PINE ECHO - C	
	İ	Oct-19 PINES PLACE - C Nov-19 7011 FM 1960 - C	
		Dec-19 20266 IVY POINT -1 Dec-19 20123 SUNN Y SHORES -1	
		Dec-19 19514 SANDY SHORE - I Dec-19 20914 ATASCOCITA POINT - I	
	[Jan-20 8423 ATSCOCITA POINT - I Jan-20 20415 WOODSONG - I Jan-20 8318 BUNKER BEND - I	
	1	Jan-20 6318 BUNKER BEND - 1 Jan-20 8727 PINES PLACE - I Jan-20 7503 KINGS RIVER - C	
		Jan-20 7702 PINEHURST SHADOW - C	
TOTAL	5384 808 40	GRAND TOTAL	. 51

HARRIS COUNTY MUNICIPAL UTILITY DISTRICT NO. 132 HISTORICAL MAJOR MAINTENANCE SUMMARY Expenses \$2000 and Over Jan-20

	WATER PLANT #1	
REPAIR DATE	DESCRIPTION	cost
Jun- 15 927 _4	SEC MERCO/C SW/TOH	5975 87
Jul-15 REPLA	CEDIA PILIAS	\$600 49
Jun-15 HSTAL	LED WELL LOANER MOTOR	\$1,320.23
Nov-15 REPAR	SS-ASL. 1	\$53,468 64
Jun-18 ==== LA	SECITORIES KIJALIJE	\$3,424 14
Sep-16 CLEAN	981 1	\$15 892 56
Sep. 16 PEPAR	ED ATS	\$4.949 32
Aug-17 CLEAS.		\$4,770.49
Sep-17 CLEAS	55 SST 41.0 + PT	\$6.234.49
	SECIER CONTAGES & WED	\$6,923 54
	SED WELL MOTOR	\$42,445.70
	EC GST 1 HPT 1 AND 3	\$3,054.39
Jun-18 CLEAN		\$5.101.70
	DED A RIDO MEMBES DRIGEL T	\$2.257 20
Dec-18 REPUA-	DEC SOFT START	\$10 621 02
Jan-19 PEPAR	EDIMEL MOTOR	\$29,801.20
Jan-19 REPAR	SCIAEUL VOTOR	529 801 20
Jun-19 REPLA	080/8, 840-4 PU VP	\$2,400.00
Jul-19 1:57 Au	JEO BACKUP BUSACH PUMP	\$2,400.00
Aug-19 PEPLA	SED SOIL FROM BLEACH LRAK	\$2 453 95
Oct-19 CAL PR	A181.0	\$2 878 74
TOTAL		\$231,774.87

	WATER PLANT #2	
REPAIR		
DATE	DESCRIPTION	cost
	REPLACED BOOSTER PUMP 2 BREAKER	35,977 91
Aug-19	REPLACED WELL MOTOR	\$32 302 60
Oct-15	REPAIRED WELL METER	\$4.364.80
Feb-16	REPAIRED BOOSTER PUMP MOTOR 1	\$4,199.53
Nov-15	REPLACED GENERATOR TRANSFER SWIFTCH	\$18,063.27
Dec-16	REPAIRED BP MOTOR 3	\$5,696.21
Feb-17	REINSTALLED BP MOTOR 1	\$3 631 57
Sep-17	VACTORED AND CLEANED GST	\$3,995.07
May-18	PUCHASED CONTROL TRANSFORMER	\$4,790.72
May-18	REPLACED BOOSTER PUMP 3 STARTER	\$4,232.10
Sep-18	REPLACED BP MOTOR 1	\$5,992.59
Sep-18	REPAIR 8P2	\$5 041 69
Nov-18	REPLACED 12: GATE VALVE	\$3 749 19
Feb-19	PURCHASED AIR RELEASE VALVE	\$2,490.40
Mar-19	GLEANED GST 2	54 950 00
June 19	REPLACED BLEACH PUMP	52 400 00
July 19	INSTALLED BACKUP BLEACH PUMP	\$2 400 00
	TOTAL	\$114.277.65

	LIFT STATION #1	
REPAIR		
DATE	DESCRIPTION	COST
April 16 DERAGGE	ig car alway	\$2.080 8
Jul-16 01E41.90	CF1 3141 GN	\$28,429.5
Jun-16 PURDING	E.FY PLMPS	\$85,987 5
Sep-16 REPLACE	D BREAKER'S AND INERLOADS	\$6.292.4
Aug-17 DIEANED	CRI STATION ARTER HORRICANS	\$9.582.8
Sep-17 REPLACE	D VEN*	\$2 133 5
Oct-18 01841.65	LF1 STATION	\$5 459 6
Oct-18 1-514E	DICONTROL PANEL EAHAUST FAN	\$2 303 9
Nov-18 #6#4 RE:	14015	\$2 661 1
Nov-18 1,914E	S STATISTARY	\$2,792.4
Jan-19 REPARES	SEATBONE S	\$17,900.5
Apr-19 REPARES	(P)	\$18,168.4
May-19 CupAtigo	GREADE AROM UPTISTATION	\$25,808 1
Aug-19 Revove:	RAGS FROM LES	\$1,278.6
Aug-19 CLEANED	GREASE FROM 1 P1 0147 ch.	\$13,191.4
Aug-19 REPLACES		\$1,722 8
	LPS SHECK VALVE	\$2 761 3
Dec-19 406/101	Alugicus Arvino	\$6 068 0
TOTAL		\$234,323.5

	LIFT STATION #2	
REPAIR DATE	DESCRIPTION	cost
Apr-18	REPLACED ATS	\$5,081.63
Jun-18	REPLACED LP3	\$12,164.02
Jun-18	CLEANED LIFT STATION	\$2 246 24
Sep-18	REPLACED GENERATOR	\$37,950.00
May-19	CLEANED LIFT STATION	\$2 020 88
	TOTAL	\$57 441 89

	LIFT STATION #3	
REPAIR		
DATE	DESCRIPTION	COST
Nov-15	REPAIRED LP1	\$5,357.65
Apr-18	REPLACED ATS	\$5 081 63
Sep-18	REPLACED GENERATOR	537,950 00
Jan-19	REPLACED FLOODED EQUIPMENT	\$8 500 00
	TOTAL	456 986 22

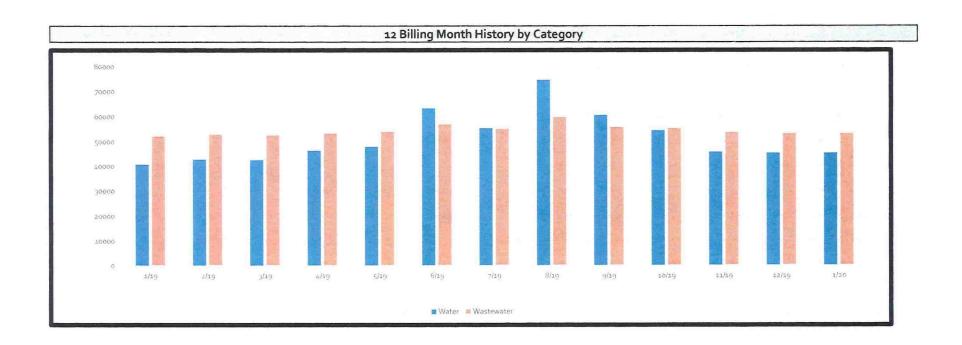
EPAIR DATE	WATER LINE REPAIRS ADDRESS	cost
Jan-15	8627 PINES PLACE - C 21222 ATASCOCITA PLACE - I	54.328.75 \$2.135.64
Jun- 15 Jun- 15	PINE ECHOPINE SHORES - C KINGS BIVER ATASCOCITA SHORES - I	\$4,543.85 \$2,467.00
Jun-15 Jun-15	7803 LAKE MIST - C 20422 PERRYOAK - C 8203 MAGNOLIA GLEN - I	\$57 350.34 \$3.480 62 \$2.861 71
hm-15	20345 ARROW COVE - C	\$3 915 68 \$3 967 68
Jul-15 Jul-15	PINE ECHO.PINE SHORES - I 20339 ATASCOCITA SHORES - C CLEANED AND OPERATED VALVES 8406 ATASCOCITA LAKE WAY - C	\$6 434 08 \$10 293 08
Sep-15	8406 ATASCOCITA LAKE WAY - C 7903 DEATON - C 7710 HURST FOREST - C	\$2,491 30 \$2,727 43 \$4 325 73
Oct-15 Oct-15	20510 SUNNY SHORES - C 20206 ATASCOCITA LAKÉ	\$3 199 05 \$1,366 75
Oct-15	8334 BUNKER BEND - C 20543 ATASCOCITA SHORES - C 8723 PINES PLACE - C	\$7 911 10 \$3 394 63 \$3,747 85
Oct-15 Oct-15	8723 PINES PLACE - C 20506 ATASCOCITA SHORES - C 20310 SPOCHWOOD - C	\$3,681 83 \$11 368 97
Oct-15 Oct-15	8331 LAUREL LEAF - C 6300 FM 1960 EAST	\$3 068 52 \$5 442 06 \$9 045 70
Oct. 15	20310 ATASCOCITA SHORES	\$9 045 70 \$12.269 95 \$2.556 33
Oct-15 Oct-15	8022 TWELFTH FAIRWAY - C 20407 SUNNY SHORES - C 19523 AUTUMN CREEK - C 19607 AUTUMN CREEK - C	\$5 227 53 \$5 261 06
Nov- 15	20006 LEGEND OAK - C	\$4,049.35 \$4,935.76
Nov-15 Dec-15	2013 ALLEGRO SHORES - C 20014 EIGHTEENTH FARRWAY - I 20115 ATASCOCITA SHORES - I 8007 SEVENTEENTH GREEN - I 8602 PINE SHORES - I	\$6 256 40 \$4 903 00 \$2 083 81
Nov-15 Feb-16	8602 PINE SHORES - I 20510 RIVERSIDE PINES - C	\$2 102 09 \$6,046 17
Feb-16 Nov-15	20510 RIVERSIDE PINES - C 8003 HURST FOREST - C 20010 EIGHTEENTH FAIRWAY - I	\$4.834 19 \$3.280 48
Jan- 16	19511 SWEETGUM FOREST - C	\$2 225 98 \$2 097 78 \$2,444 82
Jan-16 Mar-16	8300 FM 1960 EAST - C 8007 SEVENTEENTH GREEN - C 19619 GAMBLE OAK - C	\$2,936.31 \$3,442.58
Mar-16 May-16	19619 GAMBLE DAK - C 20316A SUNINY SHORES - C ATASCA DAKS FV - C 20023 ATASCOCITA SHORES - C 20003 PINEHURST PLACE - C	\$3.048 30 \$2.986 82
May-16 Mar-16	20323 ATASCOCITA SHORES - C 20003 PINEHURST PLACE - C	\$3 146 90 \$8,421 19 \$5 925 15
	8202 ARROW COVE - C 7807 CHERRY PLACE CT - I 7815 LAKE MIST COURT - I	\$5 925 15 \$2 037 52 \$6 193 83
Jul-16 Jul-16	8015 SEVENTEENTH GREEN - C 19823 AUTUMN CREEK - C 19807 AUTUMN CREEK - C 20347 ACAPULCO COVE - C	\$2 039 37 \$7.138 91
Jul-16 Ont-16	: 19507 AUTUMN CREEK - C : 20347 ACAPULCO COVE - C : 8523 PINES PLACE - C	\$2 703 02 \$3 782 50
Oct-16	S 8523 PINES PLACE - C S 20183 MAGNOLIA BEND - C S 6725 ATASCOCITA ROAD - C	\$3.078.73 \$3.567.03 \$3.655.78
Nov-16	S 8010 TWELFTH FAIRWAY - C	\$3,400 30 \$2,094 02
Nov-16	19918 SWEET GLM FOREST - C 6626 FM 1980 EAST - C 7910 SEVENTEENTH GREEN - C 20331 ACAPULCO COVE - C 20342 ALLEGRO SHORES - C	\$2 748 21 \$3 515 75 \$4 720 61
Dec-16	1 20331 ACAPULCO COVE - C 1 20331 ACAPULCO COVE - C 1 20342 ALLEGRO SHORES - C	\$4.653.77 \$4.723.76
Feb-1i	7 20006 LUCIA - I	\$23 597 73 \$2 046 02
Mar-17 Jan-17	7 8319 LAUREL LEAF - C 7 20266 IVY POINT - C	\$4 390 59 \$2 705 39 \$2 341 45
Agr-1	7 20010 FAWNI HOLLOW - C 7 8739 PINES PLACE - C 7 19510 SUNICOVÉ - C	\$6 007 08 \$2 603 08
A	20225 40401100 0015	\$2 286 13 \$3 258 79
May-1 Jun-1	7 7815 NAMPOLA COVER 1 7 7815 Magnola Core Ct 7 7815 PINES PLACE DR - C 7 20111 Spoomward Dr 7 REPAIRED 7 COMMERCIAL METERS	\$2.803.37 \$3.545.23
Jul-1 Jul-1 May-1	7 ZU411 Speenwerd DF 7 REPAIRED 7 COMMERCIAL METERS 7 MATERIALS FOR 16 VALVES	\$2 153 84 \$2,794 00 \$17 811 55
Jul-1 Jul-1	7 MATERIALS FOR 16 VALVES 7 INSTALLED INTERCONNECT VALVE 7 19611 PINE ECHO DR 7 INSTALLED 16-MCH VALVE 7351 FM 1960	\$11.438.22 \$3.661.53
May-1 May-1	7 INSTALLED 16-INCH VALVE 7351 FM 1960 7 INSTALLED 16-INCH INSTA-VALVE 72151 FM 1960 7 INSTALLED 2" IRR SHORT TAP AND METER	\$8 627 16 \$37 291 88 \$3.000 00
		\$10 216 71 \$2 266 92
May-1	7 8026 SEVENTEENTH GREEN - I 7 7807 CHERRY PLACE CT - C 7 8619 PINES PLACE - C	\$9.872.10 \$2,353.85
Jul-1	7 19611 PINE ECHO - C 7 8200 FM 1950 MEYER 7 8610 TIMBER VIEW - C	\$7 316 28 \$9 362 10
Opt-1	7 8610 TIMBER VIEW - C 7 8410 BUNKER BEND - C 7 8030 TWELFTH FARWAY - C	\$2 079 00 \$2 578 62 \$3 143 95
Nov-1 Dec-1	7 8410 BUNKER BEHO - C 7 8030 TWELFTH FAIRWAY - C 7 20430 PERRYOAK-C 7 8423 REBAWOOD - C 7 8723 PINES PLACE - C	\$8 210 09 \$4,573 32
fiec-1	7 20419 ATASCOCITA SHORES	\$2 539 85 \$2 359 29
Jan-1	8 8010 REBAWOOD - C 8 20015 LEGEND OAKS - C 8 8118 PINE GREEN - C	\$3 666 96 \$1 313 40 \$3 106 23
Feb-1	8 8603 SUMMIT PINES - C 8 8726 TIMBER VIEW - C	\$2 019 63 \$2 375 25
Apr-1	8 8338 ATASCOCITA LAKE WAY - C 8 8214 SHOREGROVE - C	54 431 94 58 804 99 52 935 94
Apr-1	8 8819 REBAWOOD - C 8 20419 SPOONWOOD - C 8 7814 TWELFTH FAIRWAY - C	\$3.145.69 \$4.227.35
May-1	8 8014 PINE CUP - C 8 19570 PINEHI IRST TRAN - C	\$3 541 21 \$6 334,31
Mar-1	8 ATASCA OAKS FM 1960-C 8 8731 PINES PLACE - C 8 20007 PINEHURST BEND - I	\$3 150 28 \$3 431 57 \$2 164 48
Jun-1	8 20007 PINEHORST BEND - 1 8 8710 FM 1980 8 20503 ATASCOCITA SHORES - C	\$4,686.21 \$6,436.23
Aug-1 Jul-1	8 20019 SWEETGUM FOREST - ! 8 8739 PINES PLACE - C	\$3 458 34 \$7,779 47
Aug-1	8 20228 SUNNY SHORES - C 8 7805 PINE GREEN - C 8 ATASCOCITA SHORES	\$4,672.74 \$2,125.90 \$12,704.48
Aug-1	8 8306 BUNKER BEND - C 8 20015 LEGEN OAKS - C	\$2 266 60 \$2 579 92
Sep-1	8 8222 AMBER COVE - C 8 20327 ACAPULCO COVE - C	\$4 297 22 \$4,867 77
Det. I	8 8203 AMBER COVE - C 8 8519 REBAWOOD - C	\$3 181 84 \$4,589 81 \$6 149 74
Oct-1	S 20330 ATASCOCITA SHORES - I 8 20320 ATSCOCITA SHORES - C 9 8954 SHIREVIEW - C	\$5 654.12 \$3,133 26
Jan-1 Jan-1	9 20526 PERRYOAK - C 9 20014 EITHGEENTH FAIRWAY - C	\$4,679.65
Dec-1	8 18918 TOWN CENTER - C 19 19511 SHOREVIEW - I 19 7806 BEAVER LAKE - C	\$8.337 57 \$2.347 55
120.1	9 7806 BEAVER LAKE - C 9 20515 RIVERSIDE PINES - C 9 8510 PINES PLACE - C	\$3,399,42 \$2,197,77 \$2,932,66
Apr-1	9 8343 ATASCOCITA LAKE WAY - 1 9 KINGS PARKWAY,FM 1960	\$5,779 41 \$4,448 37
May-1	9 8303 ACAPULCO COVE - I 19 8345 ATASCOCITA LAKE WAY - C	\$2,789 52 \$4,363 14
Jun-1	IS DISTRICT AREA - METER TESTING IS 7711 PINE CUP -C IS 8019 SEVENTEENTH GREEN - C	\$12,111.00 \$3.314.00 \$8.023.69
Jun-1	19 20007 EIGHTEENTH FAIRWAY - 1 19 8307 LAUREL LEAF - 1	\$2 741 94 \$2.899 79
Jul-1	19 7525 FM 1960 - I 19 8419 PINE SHORES - C	\$2 832 29 \$5,084 61
Aug-	19 KINGS PARKWAY FV - C 19 8742 TIMBER VIEW - C 19 8603 PINES PLACE - C	\$2,641.50 \$10,641.36 \$5,173.78
Aug-	19 8514 PINES PLACE - C 19 8026 TWEFLTH FAIRWAY - C	\$4,298.80 \$4,164.82
Oct-	IS SUNNY SHORES - C IS PINE ECHO - C	\$2.476 59 \$2,893 60
Nov-	19 PINES PLACE - C 19 7011 FM 1960 - C 19 20914 ATASCOCITA POINT - I	\$27,052.51 \$8,828.37 \$3,507.10
Jan-1	20 8423 ATASCOCITA LAKE WAY - I 20 20415 WOODSONG - I	\$2,922 87 \$2,375.39
Jan-1 Jan-1	20 8727 PINES PLACE - I 20 7503 KINGS RIVER - C	\$2.578 32 \$3,475 19
Jan-1	20 7702 PINEHURST SHADOW - C	\$5.211 67 \$833,864 14 O

	SEWER LINE REPAIRS	
REPAIR		
DATE	ADDRESS	COST
		i
		1
	19703 FAIRWAY ISLAND - C	\$2 860 00
	20019 SWEETGUM FOREST - C	\$4.083.24
	7803 LAKE MIST - C	\$3,085.06
	GOLF COURSE STORM LINE	\$9,459.68
	20314 ALLEGRO SHORES - C	\$5,720 32
	2051) PERRYOAK - C	\$3 025 00
	8307 REBAWO OD - C	\$8.307.75 \$2.731.44
	8218 AMBER COVE - I 20014 EIGHTEENTH FAIRWAY - C	
	20014 EIGHTEENTH FAIRWAY - C	\$37.580 54
	LIFT STATION 1	\$3 200 86 \$2 453 93
	PURCHASED 18" CHECK VALVE	\$14,522 39
	8307 REBAWOOD - I	\$3,090 52
	7907 PINE GREEN - 1	\$2 223 16
	GIS Survey	52 223 16 55 780 CO
	GIS Survey	\$7 760 00
	GIS Survey	\$2 760 00
	8314 BUNKER BEND - C	53 502 40
	20303 SPOOLWOOD - C	\$2 626 80
	19706 FAIRWAY ISLAND - C	54.876.66
	20303 SPCONWOOD - I	\$2,531.21
	8314 BUNKER BEND - C	\$2 750 00
	20102 ATASCOCITA SHORES - C	52 750 00
	20303 SPOONWOOD - C	\$2,026,20
	21219 KINGS RIVER POINT	\$6 100 00
	21219 KINGS RIVER POINT	\$4,535.54
	8318 BUNKER BEND	\$38,222 12
May-18	8731 PINES PLACE	\$9 578 17
Aug 18	8743 PINES PLACE	\$5,679.03
Jan-19	SUNNY SHORES	\$7,579 12
May-19	21219 KINGS RIVER POINT	\$8.863.25
Jun-19	SUNNY SHORES COUNTRY CLUB	\$59 876 30
	COUNTRY CLUB	\$6 291 90
	TWELF TH FAIRWAY FAIRWAY ISLAND	\$4.988.50
Jul-19	DISTRICT AREA - TV STORM LINES	\$3 834 36
Oct-19	8743 PINES PLACE - SEWER MAIN	\$68 934 42
1fov-19	7927 FM 1960 EAST - C	\$4 380 77
	TOTAL	\$368,570 64

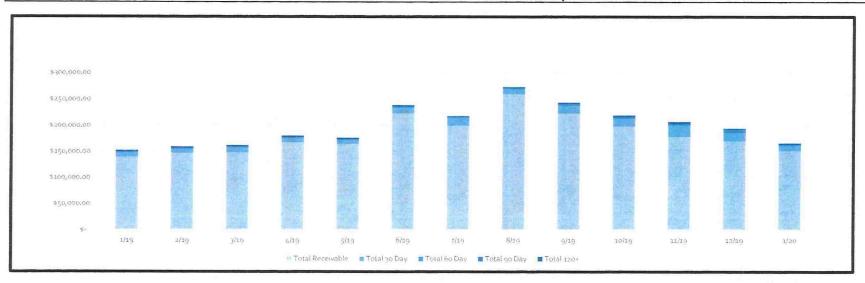


Billing Summary

Description	Jan-19	Jan-20
Number of Accounts Billed	1915	1924
Avg Water Use for Accounts Billed in gallor	9,491	10,329
Total Billed	\$ 146,086	\$ 156,790
Total Aged Receivables	\$ (6,747)	\$ (4,707)
Total Receivables	\$ 139,339	\$ 152,083



12 Month Accounts Receivable and Collections Report

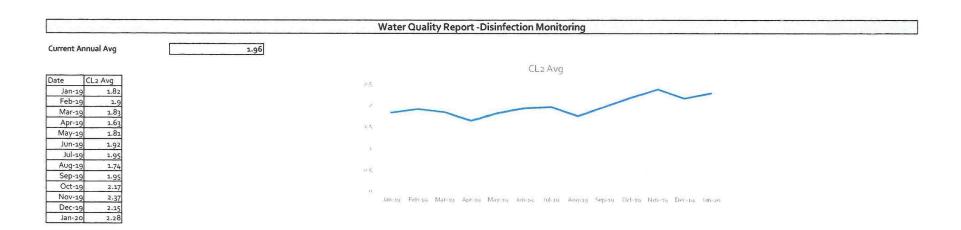


Date	Total Receivable		Total 30 Day		Total 60 Day	THE PARTY	Total 90 Day	Total 120+	
1/19	\$	139,339.17	\$	8,336.85	\$	1,273.08	\$ 727.9	4 \$	2,009.65
2/19	\$	147,012.13	\$	6,842.67	\$	1,975.09	THE RESERVE THE PERSON NAMED IN	4 \$	2,133.80
3/19	\$ 1	147,957.25	\$	9,421.16	S	977.67	\$ 690.4	1 \$	2,288.11
4/19	\$	167,496.45	\$	8,234.75	\$	1,499.93	\$ 504.9	5 \$	2,108.32
5/19	\$ 1.00	164,661.93	\$	7,682.97	\$	952.62	\$ 1,055.3	9 \$	1,696.80
6/19	\$	222,948.34	\$	10,771.93	\$	1,648.30	\$ 540.8	57 \$	1,690.71
7/19	s s	200,013.59	\$	14,557.97	\$	2,149.42	\$ 337-4	6 \$	254.42
8/19	\$ 12.000	259,231.98	\$	9,810.13	\$	1,129.24	\$ 1,145.4	6 s	442.83
9/19	S S S S S S S S S S S S S S S S S S S	222,838.20	\$	14,955.34	\$	3,500.25	\$ 756.3	5 \$	1,163.10
10/19	\$	198,546.91	\$	14,665.85	\$	1,671.79	\$ 3,210.9	3 \$	1,005.36
11/19	S. Carlotte St. Ca	178,934.13	\$	22,082.96	S	1,724.05	\$ 487.8	8 \$	3,357.68
12/19	\$	171,123.87	\$	15,326.79	\$	6,626.62	\$ 687.6	6 \$	591.84
1/20	S CONTRACTOR S	152,083.04	\$	10,418.05	\$	1,211.42	\$ 1,504.2	7 \$	821.87

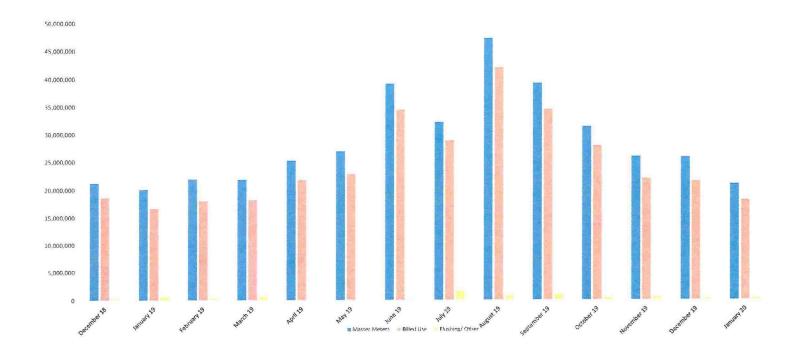
Board Consideration to Write Off	\$0.00	
Board Consideration Collections	\$124.62	2/5/2020
Delinquent Letters Mailed	98	1/6/2020
Delinquent Tags Hung	30	1/22/2020
Disconnects for Non Payment	4	1/28/2020



Water Production and Quality



Water Accountability Report



Water Accountability Report Historical

					the second secon		po	
Month	Read Date	Number of Connections	Master Meters	Billed Use	Flushing/ Other	Gal.s Loss (-)	Accounted For %	Annual Running Avg
Dec-18	12/27/18	1936	21,245,000	18,696,000	283,000	2,832,000	89%	
Jan-19	1/25/19	1937	20,132,000	16,723,000	610,500	4,019,500	86%	
Feb-19	2/26/19	1937	21,966,000	18,111,000	418,600	4,273,600	84%	
Mar-19	3/26/19	1936	21,880,000	18,302,000	629,640	4,207,640	87%	
Apr-19	4/23/19	1936	25,277,000	21,861,000	60,000	3,476,000	87%	
May-19	5/22/19	1936	26,954,000	22,903,000	82,100	4,133,100	85%	
Jun-19	6/25/19	1938	39,211,000	34,545,000	171,937	4,837,937	89%	
Jul-19	7/23/19	1937	32,292,000	28,909,000		5,084,500	95%	
Aug-19	8/27/19	1937	47,326,000	42,041,000			91%	
Sep-19	9/26/19	1937	39,323,000	34,644,000	1,018,240	5,697,240	91%	
Oct-19	10/25/19	1939	31,467,000	27,965,000	439,897		90%	
Nov-19	11/25/19	1940	25,973,000	22,086,000		4,423,280	87%	
Dec-19	12/26/19	1941	25,874,000	21,610,000	302,800	4,566,800	85%	
Jan-20	1/24/20	1941	21,056,000	18,231,000	365,600	3,190,600	88%	

*90000 drain gst

INFRAMARK, LLC DISTRICT: HARRIS COUNTY MUD 132 Go Green! Think before you print.

INVOICE NO. 1128863 - DETAIL

Work Type / Sub	Date	wo	Address	Task Details	Equipment	Labor	Materials/Other	Sales Tax	Total Costs	В
Category	Complete	Number		DAYS BUSINESS OF THE NEW	Costs	Costs	Service Costs	Total		
dministrative										L
Administrative Services										
	1/14/2020	2150767	HC132 District Area	Miscellaneous Administrative Duties for a District; Fedex contract with Accurate	\$0.00	\$0.00	\$17.92	\$0.00	\$17.92	
				Administrative Services Total	\$0.00	\$0.00	\$17.92	\$0.00	\$17.92	Γ
Subcontract Services										
	1/23/2020	2162685	HC132 District Area	Subsidence District Annual Report; Completed the 2019 WHCRWA Annual Pumpage Report	\$0.00	\$36.36	\$0.00	\$0.00	\$36.36	
				Subcontract Services Total	\$0.00	\$36.36	\$0.00	\$0.00	\$36.36	Г
				AD Total	\$0.00	\$36.36	\$17.92	\$0.00	\$54.28	
laintenance, Lift	1	1								
LS1										Γ
General Maintenance & Repairs										
	1/6/2020	2148018	8411 Fm 1960 Rd E	Investigate a Problem at a Lift Station; Lsinvprb - no 1&2 airlocked	\$8.00	\$32.74	\$0.00	\$0.00	\$40.74	
	1/7/2020	2149320	8411 Fm 1960 Rd E	Billable Operations at a Lift Station (normal hours, after normal hours, weekends & holidays); cleaning and trash removal.	\$16.00	\$65.48	\$0.00	\$0.00	\$81.48	
	1/8/2020	2149966	8411 Fm 1960 Rd E	Billable Operations at a Lift Station (normal hours, after normal hours, weekends & holidays); pull weeds	\$12.00	\$65.48	\$45.80	\$0.00	\$123.28	
	1/13/2020	2152909	8411 Fm 1960 Rd E	Investigate a Problem at a Lift Station; pump 1 airlocked	\$8.00	\$49.11	\$0.00	\$0.00	\$57.11	
	1/14/2020	2153766	8411 Fm 1960 Rd E	Investigate a Problem at a Lift Station; no power	\$4.00	\$18.55	\$0.00	\$0.00	\$22.55	
	1/15/2020	2154899	8411 Fm 1960 Rd E	General Repair or Maintenance of an Asset at a Lift Station; excessive generator exercise	\$4.00	\$16.37	\$0.00	\$0.00	\$20.37	
	1/17/2020	2156655	8411 Fm 1960 Rd E	Investigate a Problem at a Lift Station; lift pump 1 airlocked	\$8.00	\$49.11	\$0.00	\$0.00	\$57.11	
	1/22/2020	2160657	8411 Fm 1960 Rd E	Investigate a Problem at a Lift Station; L/P 3 airlocked	\$8.00	\$32.74	\$0.00	\$0.00	\$40.74	
	1/20/2020	2165081	8411 Fm 1960 Rd E	Purchase Supplies for a Lift Station; purchase plant supplies	\$8.00	\$32.74	\$28.20	\$0.00	\$68.94	
	1/29/2020	2167309	8411 Fm 1960 Rd E	Investigate a Problem at a Lift Station;	\$12.00	\$49.11	\$0.00	\$0.00	\$61.11	
	1/29/2020	2167310	8411 Fm 1960 Rd E	Investigate a Problem at a Lift Station;	\$24.00	\$147.32	\$0.00	\$0.00	\$171.32	
	1/30/2020	2168625	8411 Fm 1960 Rd E	Investigate a Problem at a Lift Station; L/P 2 air locked	\$4.00	\$16.37	\$0.00	\$0.00	\$20.37	
				General Maintenance & Repairs Total	\$11 6.00	\$575.12	\$74.01	\$0.00	\$765.13	

18 Feb 2020 09:09:04AM CST Go Green! Think before you print.

DISTRICT: HARRIS COUNTY MUD 132

INVOICE NO. 1128863 - DETAIL

Work Type / Sub Category	Date Complete	WO Number	Address	Task Details	Equipment Costs	Labor Costs	Materials/Other Service Costs	Sales Tax Total	Total Costs	B/
oategory	12/12/2019	2145418	8411 Fm 1960 Rd E	Cellular Communications Monthly Service Fee; Sched#: 4673 SchedType: ELEC DateSched: 01/01/20	\$0.00	\$0.00	\$200.00	\$0.00	\$200.00	N
	1/20/2020	2157746	8411 Fm 1960 Rd E	General Repair of a Lift Station Asset; Pull and clean lift pump 1	\$110.00	\$244.73	\$0.00	\$0.00	\$354.73	N
	E. L.			Maintenance Total	\$110.00	\$244.73	\$200.00	\$0.00	\$554.73	
				LS1 Total	\$226.00	\$819.85	\$274.01	\$0.00	\$1,319.86	
LS2										
General Maintenance & Repairs										
	1/15/2020	2154897	7603 Kings River Pt	Investigate a Problem at a Lift Station; LP # 1 low runtime	\$4.00	\$16.37	\$0.00	\$0.00	\$20.37	١
	1/15/2020	2154898	7603 Kings River Pt	General Repair or Maintenance of an Asset at a Lift Station; excessive generator exercise	\$8.00	\$32.74	\$0.00	\$0.00	\$40.74	١
		La,		General Maintenance & Repairs Total	\$12.00	\$49.11	\$0.00	\$0.00	\$61.11	
				LS2 Total	\$12.00	\$49.11	\$0.00	\$0.00	\$61.11	
LS3										
General Maintenance & Repairs										
	1/13/2020	2153057	21310 Atascocita Point Dr	Investigate a Problem at a Lift Station; called out to investigate charged manholes	\$16.00	\$74.20	\$0.00	\$0.00	\$90.20	1
	1/14/2020	2153764	21310 Atascocita Point Dr	Investigate a Problem at a Lift Station; no power	\$4.00	\$18.55	\$0.00	\$0.00	\$22.55	1
	1/29/2020	2166416	21310 Atascocita Point Dr	Investigate a Problem at a Lift Station; Reattach lines to bubbler pump soap pumps will function and pumped down lift station found in higher than normal level all OK now Sent from my iPhone DateSched: 01/29/20	\$12.00	\$51.29	\$0.00	\$0.00	\$63.29	1
	1/29/2020	2166433	21310 Atascocita Point Dr	Investigate a Problem at a Lift Station; 3 checked lift pump oneMoisture alarm could not reset called Mark Langford to have repaired as well as high-level strobe light and light above control panel	\$4.00	\$17.10	\$0.00	\$0.00	\$21.10	1
ace s				General Maintenance & Repairs Total	\$36.00	\$161.14	\$0.00	\$0.00	\$197.14	
Maintenance										
	1/31/2020	2167000	21310 Atascocita Point Dr	General Repair of a Lift Station Asset; Replace night light with LED - 22 Watt	\$64.00 17	\$142.59	\$63.55	\$0.00	\$270.14	١

DISTRICT: HARRIS COUNTY MUD 132

INVOICE NO. 1128863 - DETAIL

INVOICE DATE: 2/13/2020

INFRAMARK, LLC

Work Type / Sub	Date	WO	Address	Task Details	Equipment	Labor	Materials/Other	Sales Tax	Total Costs	B/C
Category	Complete	Number	04040	Control Bonding of a Life Continu	Costs	Costs	Service Costs \$0.00	Total	\$200 FD	N
	1/31/2020	2167009	21310 Atascocita Point Dr	General Repair of a Lift Station Asset; Check seal fail on LP #1	\$64.00	\$142.59	\$0.00	\$0.00	\$206.59	IN
				Maintenance Total	\$128.00	\$285.18	\$63.55	\$0.00	\$476.73	
				LS3 Total	\$164.00	\$446.32	\$63.55	\$0.00	\$673.87	
				LS Total	\$402.00	\$1,315.28	\$337.56	\$0.00	\$2,054.84	
Maintenance, Sewer			<u> </u>							
Construction Maintenance										
	1/13/2020	2086927	HC132 District Area	Repair, Replace, Adjust, Recondition a Sewer System Asset; Reseal cone Manhole number San-162A Shores Grove	\$73.97	\$78.57	\$11.44	\$0.00	\$163.98	N
	1/13/2020	2086930	HC132 District Area	Repair, Replace, Adjust, Recondition a Sewer System Asset; Unable to remove lid. Manhole number San-174A Riverside Pines Dr	\$147.94	\$157.14	\$0.00	\$0.00	\$305.08	N
	1/2/2020	2086934	HC132 District Area	Repair, Replace, Adjust, Recondition a Sewer System Asset; Reseal ring, Manhole number San-189A Atascocita Shores	\$80.00	\$215.33	\$8.25	\$0.00	\$303.58	N
	1/2/2020	2087084	HC132 District Area	Repair, Replace, Adjust, Recondition a Sewer System Asset; Reseal ring. Manhole number San-190A Atascocita Shores	\$128.00	\$344.54	\$11.00	\$0.00	\$483.54	N
	1/2/2020	2087091	HC132 District Area	Repair, Replace, Adjust, Recondition a Sewer System Asset; Reseal cone and ring Manhole number San-211A Atascocita Shores Dr	\$128.00	\$344.54	\$8.25	\$0.00	\$480.79	N
	1/2/2020	2087100	HC132 District Area	Repair, Replace, Adjust, Recondition a Sewer System Asset; Reseal ring Manhole number San-230A Atascocita Shores Dr	\$112.00	\$344.54	\$11.00	\$0.00	\$467.54	N
	1/13/2020	2087103	HC132 District Area	Repair, Replace, Adjust, Recondition a Sewer System Asset; Reseal cone Manhole number San-247A Atascocita Shores Dr	\$73.97	\$78.57	\$11.44	\$0.00	\$163.98	N
	1/14/2020	2087105	HC132 District Area	Repair, Replace, Adjust, Recondition a Sewer System Asset; Reseal cone Manhole number San-252A Atascocita Shores Dr	\$57.32	\$87.65	\$5.50	\$0.00	\$150.47	N

INFRAMARK, LLC 18 Feb 2020 09:09:04AM CST

DISTRICT: HARRIS COUNTY MUD 132

INVOICE NO. 1128863 - DETAIL

INVOICE DATE: 2/13/2020

Work Type / Sub Category	Date Complete	WO Number	Address	Task Details	Equipment	Labor Costs	Materials/Other	Sales Tax	Total Costs	B/C
Galegory	1/14/2020	2087106	HC132 District Area	Repair, Replace, Adjust, Recondition a Sewer System Asset; Reseal ring Manhole number San-254A Atascocita Shores Dr	\$85.97	\$131.47	Service Costs \$5.50	**Total	\$222.94	N
	1/3/2020	2087107	HC132 District Area	Repair, Replace, Adjust, Recondition a Sewer System Asset; Reseal cone Manhole number San-255A Atascocita Shores Dr	\$96.00	\$281.55	\$11.00	\$0.00	\$388.55	N
	1/14/2020	2087109	HC132 District Area	Repair, Replace, Adjust, Recondition a Sewer System Asset; Needs new manhole lid and reseal cone Manhole number San-259A Lake Shores Villa	\$85.97	\$131.47	\$5.50	\$0.00	\$222.94	N
	1/13/2020	2087113	HC132 District Area	Repair, Replace, Adjust, Recondition a Sewer System Asset; Reseal cone Manhole number San-277A Amber Cove Dr	\$98.63	\$104.76	\$11.44	\$0.00	\$214.83	N
	1/14/2020	2087123	HC132 District Area	Repair, Replace, Adjust, Recondition a Sewer System Asset; Reseal ring Manhole number San-279A Amber Cove Dr	\$85.97	\$131.47	\$5.50	\$0.00	\$222.94	N
	1/14/2020	2087140	HC132 District Area	Repair, Replace, Adjust, Recondition a Sewer System Asset; Reseal cone Manhole number San-285A Acapulco Cove Dr	\$171.94	\$262.95	\$5.50	\$0.00	\$440.39	N
	1/13/2020	2087151	HC132 District Area	Repair, Replace, Adjust, Recondition a Sewer System Asset; Reseal cone and ring Manhole number San-287A Acapulco Cove Dr	\$98.63	\$104.76	\$11.44	\$0.00	\$214.83	N
	1/13/2020	2087174	HC132 District Area	Repair, Replace, Adjust, Recondition a Sewer System Asset; Reseal ring Manhole number San-302A Allegro Shores	\$73.97	\$78.57	\$11.44	\$0.00	\$163.98	N
	1/13/2020	2087188	HC132 District Area	Repair, Replace, Adjust, Recondition a Sewer System Asset; Unable to remove lid Manhole number San-228B Atascocita Shores Drive	\$73.97	\$78.57	\$5.94	\$0.00	\$158.48	N
	1/13/2020	2087205	HC132 District Area	Repair, Replace, Adjust, Recondition a Sewer System Asset; Unable to open lid Manhole number San-280B Laurel Leaf Lane Rear Easement	\$147.94	\$157.14	\$5.94	\$0.00	\$311.02	N

INFRAMARK, LLC
DISTRICT: HARRIS COUNTY MUD 132

INVOICE NO. 1128863 - DETAIL

Work Type / Sub	Date	WO	Address	Task Details	Equipment	Labor	Materials/Other	Sales Tax	Total Costs	B/C
Category	1/13/2020	Number 2087364	HC132 District Area	Repair, Replace, Adjust, Recondition a Sewer System Asset; Reseal ring Manhole number San-13B FM 1960	\$73.97	\$78.57	Service Costs \$11.44	**Total	\$163.98	N
	1/14/2020	2087366	HC132 District Area	Repair, Replace, Adjust, Recondition a Sewer System Asset; Reseal cone Manhole number San-17B Pinehurst Trail Drive	\$57.32	\$87.65	\$5.50	\$0.00	\$150.47	N
	1/14/2020	2087369	HC132 District Area	Repair, Replace, Adjust, Recondition a Sewer System Asset; Reseal ring Manhole number San-28B Sweetgum Forest Drive	\$143.29	\$219.12	\$5.50	\$0.00	\$367.91	N
	1/14/2020	2087389	HC132 District Area	Repair, Replace, Adjust, Recondition a Sewer System Asset; Reseal outer ring and cone Manhole number San-30B Sweetgum Forest Drive	\$143.29	\$219.12	\$5.50	\$0.00	\$367.91	N
	1/14/2020	2087417	HC132 District Area	Repair, Replace, Adjust, Recondition a Sewer System Asset; Realign ring. Reseal cone and ring. Manhole number San-69B Pine Hurst Trail Drive	\$114.63	\$175.30	\$5.50	\$0.00	\$295.43	N
	1/16/2020	2087436	HC132 District Area	Repair, Replace, Adjust, Recondition a Sewer System Asset; Reseal Cone Manhole number San-102B Pine Hurst Trail Drive	\$73.97	\$131.47	\$11.44	\$0.00	\$216.88	N
	1/16/2020	2087465	HC132 District Area	Repair, Replace, Adjust, Recondition a Sewer System Asset; Reseal cone Manhole number San-290A Acapulco Cove Ct	\$246.58	\$438.25	\$16.94	\$0.00	\$701.77	N
	1/16/2020	2088021	HC132 District Area	Repair, Replace, Adjust, Recondition a Sewer System Asset; Reseal ring manhole# San-118b Sunny shores dr	\$73.97	\$131.47	\$11.44	\$0.00	\$216.88	N
	1/16/2020	2088022	HC132 District Area	Repair, Replace, Adjust, Recondition a Sewer System Asset; Reseal ring manhole# San-124b Sunny shores dr	\$123.29	\$219.12	\$11.44	\$0.00	\$353.85	N
	1/16/2020	2088023	HC132 District Area	Repair, Replace, Adjust, Recondition a Sewer System Asset; Reseal Sanitary Wall manhole# San-125b Sunny shores dr	\$49.32	\$87.65	\$11.44	\$0.00	\$148.41	N

18 Feb 2020 09:09:04AM CST Go Green! Think before you print.

DISTRICT: HARRIS COUNTY MUD 132

INVOICE NO. 1128863 - DETAIL

Vork Type / Sub Category	Date Complete	WO Number	Address	Task Details	Equipment Costs	Labor Costs	Materials/Other Service Costs	Sales Tax Total	Total Costs	B/
	1/21/2020	2088024	HC132 District Area	Repair, Replace, Adjust, Recondition a Sewer System Asset; Recondition manhole manhole# San-127b Sunny shores dr	\$345.00	\$567.45	\$33.44	A STATE OF THE PARTY OF THE PAR	\$945.89	1
	1/21/2020	2088025	HC132 District Area	Repair, Replace, Adjust, Recondition a Sewer System Asset; Recondition manhole manhole# San-128b Sunny shores dr	\$435.00	\$467.06	\$17.78	\$0.00	\$919.84	
	1/24/2020	2088029	HC132 District Area	Repair, Replace, Adjust, Recondition a Sewer System Asset; Recondition manhole manhole# San-130b Ivy Point Circle	\$252.00	\$692.58	\$38.94	\$0.00	\$983.52	
	1/16/2020	2088033	HC132 District Area	Repair, Replace, Adjust, Recondition a Sewer System Asset; Reseal cone. Manhole number San-C012 Atasca Oaks Dr	\$49.32	\$87.65	\$11.44	\$0.00	\$148.41	
	1/16/2020	2088036	HC132 District Area	Repair, Replace, Adjust, Recondition a Sewer System Asset; Reseal ring Manhole number San-C017 Atascocita Rd	\$73.97	\$131.47	\$11.44	\$0.00	\$216.88	1
	1/16/2020	2088039	HC132 District Area	Repair, Replace, Adjust, Recondition a Sewer System Asset; Reseal cone and realign ring Manhole number San-C018 Atascocita Rd	\$98.63	\$175.30	\$16.94	\$0.00	\$290.87	١
				Construction Maintenance Total	\$4,173.74	\$7,022.82	\$372.20	\$0.00	\$11,568.76	
General Maintenance & Repairs										
	1/10/2020	2085964	HC132 District Area	Locate Sewer System Asset; Locate sanitary manhole. San-C084 FM 1960 and Pine Echo Dr	\$8.00	\$21.82	\$0.00	\$0.00	\$29.82	1
	1/10/2020	2086622	HC132 District Area	Locate Sewer System Asset; Locate sanitary manhole. Manhole number San-C142 Nehoc Ln	\$8.00	\$21.82	\$0.00	\$0.00	\$29.82	1
	1/10/2020	2086625	HC132 District Area	Locate Sewer System Asset; Locate sanitary manhole. Manhole number San-C145 Nehoc Ln	\$8.00	\$21.82	\$0.00	\$0.00	\$29.82	
	1/10/2020	2086637	HC132 District Area	Locate Sewer System Asset; Locate sanitary manhole. Manhole number San-C156 Autumn Creek D	\$8.00 21	\$21.82	\$0.00	\$0.00	\$29.82	1

18 Feb 2020 09:09:04AM CST

Go Green! Think before you print.

DISTRICT: HARRIS COUNTY MUD 132

INVOICE NO. 1128863 - DETAIL

INVOICE DATE: 2/13/2020

INFRAMARK, LLC

Work Type / Sub Category	Date Complete	WO Number	Address	Task Details	Equipment Costs	Labor Costs	Materials/Other Service Costs	Sales Tax Total	Total Costs	B/C
	1/10/2020	2086645	HC132 District Area	Locate Sewer System Asset; Locate sanitary manhole. Manhole number San-C174 Shoreview Ln	\$8.00	\$21.82	\$0.00	\$0.00	\$29.82	N
	1/10/2020	2086649	HC132 District Area	Locate Sewer System Asset; Locate sanitary manhole. Manhole number San-C195 Shoreview Ln	\$8.00	\$21.82	\$0.00	\$0.00	\$29.82	N
	1/10/2020	2086697	HC132 District Area	Locate Sewer System Asset; Locate sanitary manhole. Manhole number San-C143 Nehoc Ln	\$8.00	\$21.82	\$0.00	\$0.00	\$29.82	N
	1/10/2020	2086699	HC132 District Area	Locate Sewer System Asset; Locate sanitary manhole. Manhole number San-C144 Nehoc Ln	\$8.00	\$21.82	\$0.00	\$0.00	\$29.82	N
	1/10/2020	2086700	HC132 District Area	Locate Sewer System Asset; Locate sanitary manhole. Manhole number San-C146 Nehoc Ln	\$8.00	\$21.82	\$0.00	\$0.00	\$29.82	N
	1/10/2020	2086702	HC132 District Area	Locate Sewer System Asset; Locate sanitary manhole. Manhole number San-C158 Autumn Creek D	\$8.00	\$21.82	\$0.00	\$0.00	\$29.82	N
	12/31/2019	2145034	8119 Pine Green Ln	Investigate a Sewer System Problem; Customer is reporting sewer going slow Please tag the door/knock robert - 281-852-2909	\$20.00	\$90.03	\$0.00	\$0.00	\$110.03	N
	1/8/2020	2150740	7518 Pinehurst Shadow Dr	Cleaning of a Sewer System; Remove debris and clean sanitary Manhole DateSched: 01/08/20	\$48.00	\$140.55	\$0.00	\$0.00	\$188.55	N
	1/10/2020	2151608	HC132 District Area	Relocate, Repair, Replace or Recondition Sewer System Asset; removed debris and clean out manhole atascocita point dr @ missy cove dr	\$16.38	\$23.43	\$0.00	\$0.00	\$39.81	N
	1/10/2020	2151616	7810 Lake Mist Ct	Relocate, Repair, Replace or Recondition Sewer System Asset; debris removed and manhole is cleaned	\$49.12	\$70.28	\$0.00	\$0.00	\$119.40	N
	1/10/2020	2151617	7806 Lake Mist Ct	Relocate, Repair, Replace or Recondition Sewer System Asset; debris removed and manhole is cleaned	\$32.75	\$46.85	\$0.00	\$0.00	\$79.60	N
	1/10/2020	2151618	7818 Magnolia Cove Ct	Relocate, Repair, Replace or Recondition Sewer System Asset; debris removed and manhole is cleaned	\$32.75	\$46.85	\$0.00	\$0.00	\$79.60	N

DISTRICT: HARRIS COUNTY MUD 132

INVOICE NO. 1128863 - DETAIL

INVOICE DATE: 2/13/2020

18 Feb 2020 09:09:04AM CST

Work Type / Sub Category	Date Complete	WO Number	Address	Task Details	Equipment Costs	Labor Costs	Materials/Other Service Costs	Sales Tax Total	Total Costs	B/(
Category	1/10/2020	2151619	7810 Magnolia Cove Ct	Relocate, Repair, Replace or Recondition Sewer System Asset; debris removed and manhole is cleaned	\$32.75	\$46.85	\$0.00	\$0.00	\$79.60	N
	1/10/2020	2151620	7806 Magnolia Cove Ct	Relocate, Repair, Replace or Recondition Sewer System Asset; debris removed and manhole is cleaned	\$49.12	\$70.28	\$0.00	\$0.00	\$119.40	N
	1/10/2020	2151627	HC132 District Area	Relocate, Repair, Replace or Recondition Sewer System Asset; manhole cleaned out, debris unable to remove stone in concrete and sanitary atascocita shores	\$147.37	\$210.83	\$0.00	\$0.00	\$358.20	N
	1/13/2020	2152665	21122 Atascocita Point Dr	Cleaning of a Sewer System; remove debris and clean out manhole completed	\$49.12	\$70.28	\$0.00	\$0.00	\$119.40	N
	1/13/2020	2152666	8331 Shoregrove Dr	Cleaning of a Sewer System; remove debris and clean out manhole completed	\$49.12	\$70.28	\$0.00	\$0.00	\$119.40	N
	1/13/2020	2152667	20519 Riverside Pines Dr	Cleaning of a Sewer System; remove debris and clean out manhole completed	\$32.75	\$46.85	\$0.00	\$0.00	\$79.60	N
	1/13/2020	2152668	20515 Riverside Pines Dr	Cleaning of a Sewer System; remove debris and clean out manhole completed	\$16.38	\$23.43	\$0.00	\$0.00	\$39.81	٨
	1/13/2020	2152671	20515 Forest Stream Dr	Cleaning of a Sewer System; remove debris and clean out manhole completed	\$32.75	\$46.85	\$0.00	\$0.00	\$79.60	N
***************************************	1/13/2020	2152673	20430 Perryoak Dr	Cleaning of a Sewer System; remove debris and clean out manhole completed	\$32.75	\$46.85	\$0.00	\$0.00	\$79.60	N
	1/13/2020	2152867	HC132 District Area	Investigate a Sewer System Problem; 21305 Atascocita point Investigated possible sewer stoppage at sewer plant	\$28.00	\$84.03	\$0.00	\$0.00	\$112.03	N
	1/13/2020	2153601	HC132 District Area	Cleaning of a Sewer System; Spoon wood Dr. MH-220A Clean out debris from sanitary Manhole DateSched: 01/13/20	\$203.75	\$234.26	\$0.00	\$0.00	\$438.01	N
	1/15/2020	2154316	HC132 District Area	Cleaning of a Sewer System; fairway island dr , excavate manhole DateSched: 01/15/20	\$163.75	\$234.26	\$0.00	\$0.00	\$398.01	N
	1/15/2020	2154317	HC132 District Area	Cleaning of a Sewer System; fairway island dr , excavate manhole DateSched: 01/15/20	\$49.12	\$70.28	\$0.00	\$0.00	\$119.40	N
	1/15/2020	2154319	HC132 District Area	Cleaning of a Sewer System; fairway island dr , clean out manhole DateSched: 01/15/20	\$32.75	\$46.85	\$0.00	\$0.00	\$79.60	N
	1/15/2020	2154322	HC132 District Area	Cleaning of a Sewer System; fairway island dr , excavate manhole DateSched: 01/15/20	23 \$32.75	\$46.85	\$0.00	\$0.00	\$79.60	N

18 Feb 2020 09:09:04AM CST Go Green! Think before you print.

INFRAMARK, LLC

DISTRICT: HARRIS COUNTY MUD 132

INVOICE NO. 1128863 - DETAIL

Work Type / Sub Category	Date Complete	WO Number	Address	Task Details	Equipment Costs	Labor Costs	Materials/Other Service Costs	Sales Tax Total	Total Costs	B/C
	1/15/2020	2154325	HC132 District Area	Cleaning of a Sewer System; fairway island dr , debris removed DateSched: 01/15/20	\$16.38	\$23.43	\$0.00	\$0.00	\$39.81	
	1/15/2020	2154327	7914 12th Fairway Ln	Cleaning of a Sewer System; debris removed from manhole DateSched: 01/15/20	\$32.75	\$46.85	\$0.00	\$0.00	\$79.60	N
	1/15/2020	2154328	7711 12th Fairway Ln	Cleaning of a Sewer System; clean out not needed flow no restricted DateSched: 01/15/20	\$32.75	\$46.85	\$0.00	\$0.00	\$79.60	N
	1/15/2020	2154329	8106 12th Fairway Ln	Cleaning of a Sewer System; debris clean out DateSched: 01/15/20	\$32.75	\$46.85	\$0.00	\$0.00	\$79.60	N
	1/15/2020	2154330	8119 17th Green Dr	Cleaning of a Sewer System; debris clean out DateSched: 01/15/20	\$49.12	\$70.28	\$0.00	\$0.00	\$119.40	N
	1/14/2020	2154522	8242 Magnolia Glen Dr	Cleaning of a Sewer System; Clean Out Sanitary Manhole DateSched: 01/14/20	\$32.75	\$46.85	\$0.00	\$0.00	\$79.60	N
	1/14/2020	2154527	8234 Magnolia Glen Dr	Cleaning of a Sewer System; Clean Sanitary Manhole DateSched: 01/14/20	\$49.12	\$70.28	\$0.00	\$0.00	\$119.40	N
	1/14/2020	2154530	8230 Magnolia Glen Dr	Cleaning of a Sewer System; Clean Sanitary Manhole DateSched: 01/14/20	\$32.75	\$46.85	\$0.00	\$0.00	\$79.60	N
	1/15/2020	2155142	7703 Pine Green Ln	Cleaning of a Sewer System; Clean out Sanitary Manhole DateSched: 01/15/20	\$163.75	\$234.26	\$0.00	\$0.00	\$398.01	N
	1/16/2020	2155471	HC132 District Area	Locate Sewer System Asset; 8600 fm 1960 looked for grease traps DateSched: 01/16/20	\$12.00	\$36.01	\$0.00	\$0.00	\$48.01	N
	1/21/2020	2158486	8743 Pines Place Dr	Investigate a Sewer System Problem; huge sinkhole near manhole	\$16.00	\$48.02	\$0.00	\$0.00	\$64.02	N
	1/20/2020	2159548	19619 Sweetgum Forest Dr	Cleaning of a Sewer System; Clean Out Sanitary Manhole of debris DateSched: 01/20/20	\$147.38	\$210.83	\$0.00	\$0.00	\$358.21	N
	1/20/2020	2159553	19915 Pinehurst Trail Dr	Cleaning of a Sewer System; Clean Out Sanitary Manhole of debris. Manhole 099B DateSched: 01/20/20	\$131.00	\$187.40	\$0.00	\$0.00	\$318.40	N
	1/21/2020	2159687	20023 Legend Oak Dr	Cleaning of a Sewer System; Clean Out Sanitary Manhole Number MH- 158B DateSched: 01/21/20	\$49.12	\$70.28	\$0.00	\$0.00	\$119.40	N
	1/21/2020	2159689	20103 Legend Oak Dr	Cleaning of a Sewer System; Clean Out Sanitary Manhole Number MH- 152B DateSched: 01/21/20	\$32.75	\$46.85	\$0.00	\$0.00	\$79.60	N
	1/21/2020	2159692	20003 Fawn Hollow Ct	Cleaning of a Sewer System; Clean Out Sanitary Manhole Number MH- 150B DateSched: 01/21/20	\$81.88 24	\$117.13	\$0.00	\$0.00	\$199.01	N

DISTRICT: HARRIS COUNTY MUD 132

INVOICE NO. 1128863 - DETAIL

INVOICE DATE: 2/13/2020

18 Feb 2020 09:09:04AM CST

Work Type / Sub Category	Date Complete	WO Number	Address	Task Details	Equipment Costs	Labor Costs	Materials/Other Service Costs	Sales Tax Total	Total Costs	B/C
Category	1/21/2020	2159695	8211 Rebawood Dr	Cleaning of a Sewer System; Clean Out Sanitary Manhole Number MH- 146B DateSched: 01/21/20	\$81.88	\$117.13	\$0.00	The second secon	\$199.01	N
	1/21/2020	2159699	20224 Sunny Shores Dr	Cleaning of a Sewer System; Clean Out Sanitary Manhole Number MH- 127B DateSched: 01/21/20	\$81.88	\$117.13	\$0.00	\$0.00	\$199.01	N
	1/21/2020	2159707	19939 18th Fairway Dr	Cleaning of a Sewer System; Clean Out Sanitary Manhole Number MH- 112B DateSched: 01/21/20	\$65.50	\$93.70	\$0.00	\$0.00	\$159.20	N
	1/21/2020	2159712	19903 Sweetgum Forest Dr	Cleaning of a Sewer System; Clean Out Sanitary Manhole Number MH- 097B DateSched: 01/21/20	\$114.62	\$163.98	\$0.00	\$0.00	\$278.60	N
	1/30/2020	2167818	HC132 District Area	Cleaning of a Sewer System; poor dpart into swear	\$128.00	\$170.41	\$0.00	\$0.00	\$298.41	N
				General Maintenance & Repairs Total	\$2,615.36	\$3,996.59	\$0.00	\$0.00	\$6,611.95	
Grease Trap Inspections									-	
	1/13/2020	2099044	8006 Fm 1960 F	Monthly Grease Trap Inspections - Commercial;	\$8.00	\$32.90	\$0.00	\$0.00	\$40.90	N
	1/14/2020	2099112	18918 Town Center Blvd	Monthly Grease Trap Inspections - Commercial:	\$16.00	\$65.80	\$0.00	\$0.00	\$81.80	N
	1/13/2020	2151256	7072 FM 1960	Grease Trap Installation & Inspections - Commercial;	\$0.00	\$0.00	\$100.00	\$0.00	\$100.00	N
	1/28/2020	2162399	7210 Fm 1960 E	Monthly Grease Trap Inspections - Commercial:	\$16.00	\$65.80	\$0.00	\$0.00	\$81.80	N
	1/30/2020	2162403	7500 Atascocita Rd Dom1	Monthly Grease Trap Inspections - Commercial; 2 grease traps	\$8.00	\$32.90	\$0.00	\$0.00	\$40.90	N
	1/30/2020	2162406	7132 Fm 1960 E Bldg A	Monthly Grease Trap Inspections - Commercial; 2 grease traps	\$8.00	\$32.90	\$0.00	\$0.00	\$40.90	N
	1/27/2020	2162414	7435 Fm 1960 E	Monthly Grease Trap Inspections - Commercial; 2 traps	\$12.00	\$49.35	\$0.00	\$0.00	\$61.35	N
	1/30/2020	2162417	6400 Kingwood Glen Dr	Monthly Grease Trap Inspections - Commercial:	\$20.00	\$82.24	\$0.00	\$0.00	\$102.24	N
	1/27/2020	2162418	7417 Fm 1960 E	Monthly Grease Trap Inspections - Commercial:	\$8.00	\$32.90	\$0.00	\$0.00	\$40.90	N
	1/27/2020	2162430	7405 Fm 1960 E	Monthly Grease Trap Inspections - Commercial; 3 traps	\$8.00	\$32.90	\$0.00	\$0.00	\$40.90	N
	1/27/2020	2162431	7405 Fm 1960 E Dom 2	Monthly Grease Trap Inspections - Commercial; 1 trap	\$8.00	\$32.90	\$0.00	\$0.00	\$40.90	N
	1/27/2020	2162434	7359 Fm 1960 E	Monthly Grease Trap Inspections - Commercial:	\$8.00	\$32.90	\$0.00	\$0.00	\$40.90	N
	1/27/2020	2162435	7351 Fm 1960 E	Monthly Grease Trap Inspections - Commercial:	\$8.00	\$32.90	\$0.00	\$0.00	\$40.90	N
	1/30/2020	2162436	7206 Fm 1960	Monthly Grease Trap Inspections -	\$8.00	\$32.90	\$0.00	\$0.00	\$40.90	N
			lΕ	Commercial:			1		1	1

Go Green! Think before you print.

INFRAMARK, LLC

DISTRICT: HARRIS COUNTY MUD 132

INVOICE NO. 1128863 - DETAIL

Work Type / Sub Category	Date Complete	WO Number	Address	Task Details	Equipment Costs	Labor Costs	Materials/Other Service Costs	Sales Tax Total	Total Costs	B/C
Category	1/30/2020	2162444	7126 Fm 1960 E	Monthly Grease Trap Inspections - Commercial;	\$8.00		\$0.00	Committee of the Commit	\$40.90	N
	1/27/2020	2162450	6925 Fm 1960 E	Monthly Grease Trap Inspections - Commercial;	\$8.00	\$32.90	\$0.00	\$0.00	\$40.90	N
	1/27/2020	2162451	7069 Fm 1960 E	Monthly Grease Trap Inspections - Commercial;	\$8.00	\$32.90	\$0.00	\$0.00	\$40.90	N
	1/30/2020	2162458	6935 Atascocita Rd	Monthly Grease Trap Inspections - Commercial;	\$8.00	\$32.90	\$0.00	\$0.00	\$40.90	
	1/30/2020	2162461	6811 Atascocita Rd	Monthly Grease Trap Inspections - Commercial; 3 traps	\$16.00		\$0.00		\$81.80	N
	1/27/2020	2162463	7215 Fm 1960 E	Monthly Grease Trap Inspections - Commercial;	\$8.00	\$32.90	\$0.00	\$0.00	\$40.90	N
	1/30/2020	2162466	7211 Atascocita Rd	Monthly Grease Trap Inspections - Commercial;	\$8.00	\$32.90	\$0.00	\$0.00	\$40.90	N
	1/30/2020	2162467	7203 Atascocita Rd	Monthly Grease Trap Inspections - Commercial;	\$4.00	\$16.45	\$0.00	\$0.00	\$20.45	N
	1/27/2020	2162469	6931 Fm 1960 E	Monthly Grease Trap Inspections - Commercial;	\$8.00	\$32.90	\$0.00	\$0.00	\$40.90	N
	1/30/2020	2162471	7500 Atascocita Rd Dom1	Monthly Grease Trap Inspections - Commercial;	\$8.00	\$32.90	\$0.00	\$0.00	\$40.90	N
	1/27/2020	2162474	6713 FM 1960 E	Monthly Grease Trap Inspections - Commercial;	\$8.00	\$32.90	\$0.00	\$0.00	\$40.90	N
				Grease Trap Inspections Total	\$236.00	\$970.54	\$100.00	\$0.00	\$1,306.54	
Subcontract Services										
	12/31/2019	2128898	7719 Hurst Forest Dr	Purchase Subcontracted Services for Sewer System Asset;	\$0.00	\$0.00	\$2,265.47	\$0.00	\$2,265.47	N
	12/31/2019	2143237	8118 17th Green Dr	Purchase Subcontracted Services for Sewer System Asset;	\$0.00		\$1,066.09	\$0.00	\$1,066.09	N
	1/6/2020	2145536	HC132 District Area	Purchase Subcontracted Services for Sewer System Asset;	\$0.00	\$0.00	\$908.59	\$0.00	\$908.59	N
				Subcontract Services Total	\$0.00	\$0.00	\$4,240.15	\$0.00	\$4,240.15	
				MS Total	\$7,025.10	\$11,989.94	\$4,712.34	\$0.00	\$23,727.39	
Maintenance, Water										
Construction Maintenance										
	12/30/2019	2143091	20914 Atascocita Point Dr	Repair, Replace, Adjust, Recondition a Water System Asset; emergency water main repair xst— atascocita shores dr front easement	\$1,657.50	\$1,629.60	\$220.00	\$0.00	\$3,507.10	N
	1/2/2020	2145252	8423 Atascocita Lake Way	Repair a Water System Service Line; Repair long tap line / f/e both sides marked / xst atascocita shores / atascocita houston /	\$1,560.00	\$1,245.48	\$117.39	\$0.00	\$2,922.87	N
	1/21/2020	2146959	20415 Woodsong Ct	Repair a Water System Service Line; tap line is leaking front easement X - Pinehurst shadow ucc' needed DateSched: 01/04/20	\$1,030.50 26	\$1,195.64	\$149.25	\$0.00	\$2,375.39	N

18 Feb 2020 09:09:04AM CST

Go Green! Think before you print.

DISTRICT: HARRIS COUNTY MUD 132

INVOICE NO. 1128863 - DETAIL

Vork Type / Sub	Date	WO	Address	Task Details	Equipment	Labor	Materials/Other	Sales Tax	Total Costs	8
Category	1/20/2020	Number 2147685	8318 Bunker Bend Dr	Repair a Water System Service Line; Non Emergency/Front	Costs \$494.64	\$832.53	Service Costs \$144.67	Total \$0.00	\$1,471.84	
				easement Short tap line leak xst Magnolia Bend Dr/no key map						
	1/9/2020	2148590	8727 Pines Place Dr	Repair a Water System Service Line; NONE EMERGENCY CROSS STREET ATASCOCITA SHORES FRONT EASEMENT SHORT TAP LINE LEAK	\$1,072.50	\$1,244.23	\$261.59	\$0.00	\$2,578.32	
	1/17/2020	2151600	7503 Kings River Dr	Repair a Water System Service Line; non emergency f/e water short tap line leak xstreet kings crown	\$903.00	\$1,171.27	\$0.00	\$0.00	\$2,074.27	
	1/17/2020	2151639	7702 Pinehurst Shadow Dr	Repair a Water System Service Line; non emergency f/e short tap line leak xstreet tamarron dr	\$1,657.50	\$1,323.32	\$9.57	\$0.00	\$2,990.39	
	1/30/2020	2168760	7702 Pinehurst Shadow Dr	Repair Damaged Area (Landscaping, Sand / SOD, Concrete); leveled area and laid sod DateSched: 01/31/20	\$792.00	\$1,187.28	\$242.00	\$0.00	\$2,221.28	
	1/30/2020	2168761	7503 Kings River Ct	Repair Damaged Area (Landscaping, Sand / SOD, Concrete); leveled area and laid sod DateSched: 01/31/20	\$528.00	\$791.52	\$81.40	\$0.00	\$1,400.92	
				Construction Maintenance Total	\$9,695.64	\$10,620.87	\$1,225.87	\$0.00	\$21,542.38	
CSI Inspections										H
	12/26/2019	2067893	20919 Atascocita Point Dr	Customer Service Inspection - Wall - Residential;	\$0.00	\$0.00	\$30.00	\$0.00	\$30.00	
	1/13/2020	2151248	7072 FM 1960	Customer Service Inspection - Fixture - Commercial; CUSTOMER SERVICE INSPECTION WITH HEALTH FORM	\$0.00	\$0.00	\$250.00	\$0.00	\$250.00	
				CSI Inspections Total	\$0.00	\$0.00	\$280.00	\$0.00	\$280.00	
General Maintenance & Repairs										
	12/18/2019	2137019	8635 Summit Pines Dr	Customer Move In - Read Meter, Reconnect or Turn On Service;	\$0.00	\$0.00	\$25.00	\$0.00	\$25.00	
	12/18/2019	2137391	6626 Fm 1960 E Irr 1	Investigate Water System Leak; Leak on IRR	\$56.00	\$168.05	\$0.00	\$0.00	\$224.05	
	12/18/2019	2137395	6603 Atascocita Rd	Investigate Water System Leak; Leak on Backflow Perventer	\$24.00	\$72.02	\$0.00	\$0.00	\$96.02	
	12/31/2019	2143322	HC132 District Area	Hang Tags in District Area (Delinquent, NSF, customer service notice, boil water notices (active & resend), VWU); 44 red	\$64.00 27	\$192.06	\$10.16	\$0.00	\$266.22	

Go Green! Think before you print.

DISTRICT: HARRIS COUNTY MUD 132

INVOICE NO. 1128863 - DETAIL

INVOICE DATE: 2/13/2020

INFRAMARK, LLC

Work Type / Sub Category	Date Complete	WO Number	Address	Task Details	Equipment Costs	Labor Costs	Materials/Other Service Costs	Sales Tax Total	Total Costs	B/C
Category	12/31/2019	2144247	20407	Customer Move Out - Read Meter,	\$0.00	\$0.00	and the second s	\$0.00	\$25.00	N
			Woodsong Ct	Disconnect or Turn Off Service;						
	1/2/2020	2145234	8423 Atascocita Lake Way	Investigate Water System Leak; water gushing from under driveway	\$28.00	\$126.04	\$0.00	\$0.00	\$154.04	N
	1/2/2020	2145367	20911 Atascocita Point Dr	Customer Move In - Read Meter, Reconnect or Turn On Service;	\$0.00	\$0.00	\$25.00	\$0.00	\$25.00	N
	1/2/2020	2145858	HC132 District Area	Flushing of a Water System; MONTHLY FLUSHING	\$84.00	\$252.08	\$0.00	\$0.00	\$336.08	N
	1/2/2020	2145876	8600 FM 1960 IRRG	Read Meter Only - Misread, High, Low, Reverse - From Billing Department; Got IRR meter reading	\$4.00	\$12.00	\$0.00	\$0.00	\$16.00	N
	1/3/2020	2146427	7726 12th Fairway Ln	Customer Move In - Read Meter, Reconnect or Turn On Service;	\$0.00	\$0.00	\$25.00	\$0.00	\$25.00	N
	1/3/2020	2146490	20706 Kings Crown Ct	Investigate Poor Water Quality of a Water System; cci reporting brown water	\$8.00	\$24.01	\$0.00	\$0.00	\$32.01	N
	1/3/2020	2146771	HC132 District Area	Flushing of a Water System; MONTHLY FLUSHING	\$52.00	\$156.05	\$0.00	\$0.00	\$208.05	N
	1/4/2020	2146956	20415 Woodsong Ct	Investigate Water System Leak; wet spot in yard and water running down curb	\$64.00	\$127.81	\$0.00	\$0.00	\$191.81	N
	1/6/2020	2147035	7402 Kings River Ct	Customer Move Out - Read Meter, Disconnect or Turn Off Service;	\$0.00	\$0.00	\$25.00	\$0.00	\$25.00	N
	1/6/2020	2147416	7402 Kings River Ct	Customer Move In - Read Meter, Reconnect or Turn On Service;	\$0.00	\$0.00	\$25.00	\$0.00	\$25.00	N
	1/6/2020	2147437	20015 Lucia Ln	Investigate Water System Leak; leak at meter, vacant home	\$8.00	\$23.28	\$0.00	\$0.00	\$31.28	N
	1/6/2020	2147461	19611 Pine Echo Dr	Customer Move In - Read Meter, Reconnect or Turn On Service;	\$0.00	\$0.00	\$25.00	\$0.00	\$25.00	N
	1/6/2020	2147649	8318 Bunker Bend Dr	Investigate Water System Leak; Customer is reporting leak near the meter on the dist side	\$16.00	\$48.02	\$1.75	\$0.00	\$65.77	N
	1/7/2020	2148054	HC132 District Area	Billing Turn Off Multi-Address WO- See Bulk Accounts tab for list of Addresses;	\$0.00	\$0.00	\$250.00	\$0.00	\$250.00	N
	1/7/2020	2148152	20710 Tamarron Dr	Customer Move Out - Read Meter, Disconnect or Turn Off Service;	\$0.00	\$0.00	\$25.00	\$0.00	\$25.00	N
	1/7/2020	2148184	20710 Tamarron Dr	Customer Move In - Read Meter, Reconnect or Turn On Service;	\$0.00	\$0.00	\$25.00	\$0.00	\$25.00	N
	1/6/2020	2148255	20015 Lucia Ln	Relocate, Repair, Replace or Recondition Water System Asset; replace curbstop	\$12.00	\$34.92	\$37.95	\$0.00	\$84.87	N
	1/7/2020	2148467	8727 Pines Place Dr	Investigate Water System Leak; Investigate water coming out of the ground. See customer with results	\$20.00	\$60.02	\$1.75	\$0.00	\$81.77	N
	1/7/2020	2148476	19706 Sweet Forest Ln	Turn On Water Service After Disconnect for Non Payment; reconnect service	\$0.00	\$0.00	\$25.00	\$0.00	\$25.00	N
	1/7/2020	2148756	20230 Atascocita Shores Dr	Investigate Water System Leak; leak at meter box	28 \$12.00	\$36.01	\$0.00	\$0.00	\$48.01	N

DISTRICT: HARRIS COUNTY MUD 132

INVOICE NO. 1128863 - DETAIL

INVOICE DATE: 2/13/2020

18 Feb 2020 09:09:04AM CST

Work Type / Sub Category	Date	WO	Address	Task Details	Equipment	Labor	Materials/Other	Sales Tax	Total Costs	B/C
Category	1/7/2020	Number 2148877	19502 Gamble	Turn On Water Service After	Costs \$0.00	Costs \$0.00	Service Costs \$25.00	Total \$0.00	\$25.00	N
			Oak Dr	Disconnect for Non Payment;						
	1/7/2020	2148896	20015 Lucia Ln	Customer Move In - Read Meter, Reconnect or Turn On Service;	\$0.00	\$0.00	\$25.00	\$0.00	\$25.00	N
	1/7/2020	2148916	HC132 District Area	Relocate, Repair, Replace or Recondition Water System Asset; Atascoctia shores/ 1960 Fix water sign	\$12.00	\$36.01	\$0.00	\$0.00	\$48.01	N
	1/7/2020	2148917	HC132 District Area	Relocate, Repair, Replace or Recondition Water System Asset; 19441 west lake Houston Fix water sign	\$8.00	\$24.01	\$0.00	\$0.00	\$32.01	N
	1/7/2020	2149100	8615 Pine Shores Dr	Replace, Adjust or Reset a Water Meter Box Lid; Replace damage meter box lid	\$4.00	\$11.64	\$7.70	\$0.00	\$23.34	N
	1/8/2020	2149274	18623 Atasca Oaks Dr	Customer Move Out - Read Meter, Disconnect or Turn Off Service:	\$0.00	\$0.00	\$25.00	\$0.00	\$25.00	N
	1/8/2020	2149462	20234 Atascocita Shores Dr	Repair, Replace or Adjust a Water Meter Box Assembly; reset meter box DateSched: 01/08/20	\$24.00	\$63.90	\$0.00	\$0.00	\$87.90	N
	1/8/2020	2149473	20030 Legend Oak Dr	Investigate Water System Leak; leak near meter DateSched: 01/08/20	\$12.00	\$36.01	\$0.00	\$0.00	\$48.01	N
	1/8/2020	2149538	8339 Atascocita Lake Way	Turn On Water Service After Disconnect for Non Payment; reconnect DateSched: 01/08/20	\$0.00	\$0.00	\$25.00	\$0.00	\$25.00	N
	1/8/2020	2149635	8339 Atascocita Lake Way	Turn Off Water Service for Water Consumption; meter kept spinning DateSched: 01/08/20	\$4.00	\$12.00	\$0.00	\$0.00	\$16.00	N
	1/8/2020	2149812	20230 Atascocita Shores Dr	Relocate, Repair, Replace or Recondition Water System Asset; Replace broken poly	\$32.00	\$96.03	\$116.23	\$0.00	\$244.26	N
	1/8/2020	2149815	20030 Legend Oak Dr	Relocate, Repair, Replace or Recondition Water System Asset; Replace broken curb stub	\$20.00	\$60.02	\$0.00	\$0.00	\$80.02	N
	1/8/2020	2150014	18623 Atasca Oaks Dr	Replace, Adjust or Reset a Water Meter Box Lid; Replace damaged meter box lid	\$4.00	\$11.64	\$7.70	\$0.00	\$23.34	N
	1/9/2020	2150043	HC132 District Area	Check for Zero Usage (Stuck or Broken Meter, Separate WO to Replace) Multi-Address WO - See Bulk Accounts tab for list of Addresses;	\$124.00	\$373.94	\$0.00	\$0.00	\$497.94	N
	1/9/2020	2150290	8722 Pines Place Dr	Read Meter, Check For Leaks, Customer Requested; CHECK FOR LEAKS, REREAD, ACCURACY TEST, PLEASE LEAVE DOOR TAG WITH	\$8.00	\$24.01	\$0.00	\$0.00	\$32.01	N
	1/9/2020	2150291	20126 Atascocita Shores Dr	Read Meter, Check For Leaks, Customer Requested; please reread meter and call with results 281-852-8751	29 \$8.00	\$24.01	\$0.23	\$0.00	\$32.24	N

Go Green! Think before you print.

DISTRICT: HARRIS COUNTY MUD 132

INVOICE NO. 1128863 - DETAIL

INVOICE DATE: 2/13/2020

INFRAMARK, LLC

Work Type / Sub Category	Date Complete	WO Number	Address	Task Details	Equipment Costs	Labor Costs	Materials/Other Service Costs	Sales Tax Total	Total Costs	B/C
Category	1/9/2020	2150355	7902 17th Green Dr	Investigate a Water System Problem; Trash on top	\$4.00	\$12.00		DESCRIPTION OF THE PARTY OF THE	\$16.00	N
	1/9/2020	2150356	20080 Sunny Shores Dr	Replace, Adjust or Reset a Water Meter Box Lid; Need meter box lid	\$4.00	\$12.00	\$34.10	\$0.00	\$50.10	N
	1/9/2020	2150357	20526 Perryoak Dr	Replace, Adjust or Reset a Water Meter Box Lid; Need meter box lid	\$4.00	\$12.00	\$7.70	\$0.00	\$23.70	N
	1/9/2020	2150358	20707 Atascocita Shores Dr	Replace, Adjust or Reset a Water Meter Box Lid; Need meter box lid	\$4.00	\$11.64	\$7.70	\$0.00	\$23.34	N
	1/9/2020	2150359	20711 Atascocita Shores Dr	Replace, Adjust or Reset a Water Meter Box Lid; Need meter box lid	\$4.00	\$11.64	\$7.70	\$0.00	\$23.34	
	1/9/2020	2150361	8939 Pine Shores Dr	Repair, Replace or Adjust a Water Meter Box Assembly; Damaged meter box	\$4.00	\$11.64	\$0.00	\$0.00	\$15.64	N
	1/10/2020	2150364	HC132 District Area	Repair, Replace or Adjust a Water Meter Box Assembly; NE COR 1960/KINGS PKY / Damaged meter box	\$24.00	\$72.02	\$34.10	\$0.00	\$130.12	N
	1/9/2020	2150449	8615 Pine Shores Dr	Turn On Water Service After Disconnect for Non Payment;	\$0.00	\$0.00	\$25.00	\$0.00	\$25.00	N
	1/9/2020	2150715	8730 Pines Place Dr	Meet and/or Assist Consultants or Contractors at a Water System, had to meet with crew to run off valve	\$80.00	\$106.50	\$0.00	\$0.00	\$186.50	N
	1/10/2020	2151080	21306 Atascocita Place Dr	Read Meter, Check For Leaks, Customer Requested; PLEASE CHECK METER FOR LEAK AND ACC TAG DOOR WITH RESULTS	\$4.00	\$11.64	\$0.23	\$0.00	\$15.87	N
	1/10/2020	2151405	7702 Pinehurst Shadow Dr	Investigate Water System Leak; leak at meter	\$16.00	\$48.02	\$1.75	\$0.00	\$65.77	N
	1/10/2020	2151560	8531 Pines Place Dr	Replace, Adjust or Reset a Water Meter Box Lid; Replace broken lid	\$4.00	\$12.00	\$7.70	\$0.00	\$23.70	N
	1/10/2020	2151590	7503 Kings River Dr	Investigate Water System Leak; Leaking tap line	\$24.00	\$72.02	\$7.01	\$0.00	\$103.03	N
	1/10/2020	2151883	21306 Atascocita Place Dr	Replace, Adjust or Reset a Water Meter Box Lid; Replace damage meter box lid	\$4.00	\$11.64	\$7.70	\$0.00	\$23.34	N
	1/10/2020	2151888	8422 Pines Place Dr	Repair, Replace or Adjust a Water Meter Box Assembly; Replace damage meter box and lid	\$16.00	\$46.56	\$18.70	\$0.00	\$81.26	N
	1/10/2020	2151892	8322 Rebawood Dr	Repair, Replace or Adjust a Water Meter Box Assembly; Replace damage meter box and lid	\$16.00	\$46.56	\$18.70	\$0.00	\$81.26	N
	1/13/2020	2152030	7351 Fm 1960 E	Read Meter, Check For Leaks, Customer Requested; read mtr and call deborah w/inframark 281.579.4503 w/results	\$8.00	\$24.01	\$0.00	\$0.00	\$32.01	Z
	1/13/2020	2152031	7351 Fm 1960 E Irr 1	Read Meter, Check For Leaks, Customer Requested; reread mtr call deborah at inframark w/results 281.579.4503	\$4.00 30	\$12.00	\$0.00	\$0.00	\$16.00	N

18 Feb 2020 09:09:04AM CST

Go Green! Think before you print.

DISTRICT: HARRIS COUNTY MUD 132

INVOICE NO. 1128863 - DETAIL

Work Type / Sub Category	Date Complete	WO Number	Address	Task Details	Equipment Costs	Labor Costs	Materials/Other Service Costs	Sales Tax Total	Total Costs	B/0
	1/13/2020	2152032	8402 Bunker Bend Dr	Read Meter, Check For Leaks, Customer Requested; VERIFY READ CHECK FOR LEAKS AND ACCURACY TAG THE DOOR WITH THE RESULTSCONTACT ANNA AT 281-579-4516 OR EMAIL ANNA.BAPTISTEINFRAMARK.CO	\$8.00	\$24.01	\$0.23	\$0.00	\$32.24	N
	1/13/2020	2152033	18814 Atasca Oaks Dr	Read Meter, Check For Leaks, Customer Requested; REREAD MS HAS HAD SAME USAGE FOR LAST 3 MONTHS PLEASE CHECK TO BE SURE READING IS ACCURATE PLEASE LEAVE DOOR TAG	\$8.00	\$24.01	\$0.23	\$0.00	\$32.24	N
	1/10/2020	2152134	8127 12th Fairway Ln	Replace, Adjust or Reset a Water Meter Box Lid; replace missing lid	\$4.00	\$18.19	\$7.70	\$0.00	\$29.89	N
	1/13/2020	2152225	7902 12th Fairway Ln	Check for Illegal Usage, If Water is On (Must create a separate "New" Linked WO to remove water meter); mtr#21193919, reading 0.6800	\$4.00	\$12.00	\$0.00	\$0.00	\$16.00	N
	1/13/2020	2152227	20526 Riverside Pines Dr	Check for Illegal Usage, If Water is On (Must create a separate "New" Linked WO to remove water meter); mtr#01215658, reading 70.2600	\$4.00	\$12.00	\$0.00	\$0.00	\$16.00	N
	1/13/2020	2152230	20322 Acapulco Cove Dr	Check for Illegal Usage, If Water is On (Must create a separate "New" Linked WO to remove water meter); mtr#008680188, reading 283.4200	\$4.00	\$12.00	\$0.00	\$0.00	\$16.00	N
	1/13/2020	2152231	20242 Atascocita Lake Dr	Check for Illegal Usage, If Water is On (Must create a separate "New" Linked WO to remove water meter); mtr#21193912, reading 57.1400	\$4.00	\$12.00	\$0.00	\$0.00	\$16.00	N
	1/13/2020	2152232	20206 Atascocita Lake Dr	Check for Illegal Usage, If Water is On (Must create a separate "New" Linked WO to remove water meter); mtr#52124045, reading 1337.4700	\$4.00	\$12.00	\$0.00	\$0.00	\$16.00	N
	1/13/2020	2152481	20242 Atascocita Lake Dr	Remove Water Meter (Vacant with Usage / Illegal Usage); Remove meter due to being on	\$0.00	\$0.00	\$50.00	\$0.00	\$50.00	N
	1/13/2020	2152581	7351 Fm 1960 E	Customer Move Out - Read Meter, Disconnect or Turn Off Service; please pull mtrs due to eminent domain	\$0.00	\$0.00	\$25.00	\$0.00	\$25.00	N
	1/13/2020	2152582	7351 Fm 1960 E Irr 1	Customer Move Out - Read Meter, Disconnect or Turn Off Service; please pull meters due to eminent domain	\$0.00 31	\$0.00	\$25.00	\$0.00	\$25.00	N

DISTRICT: HARRIS COUNTY MUD 132

INVOICE NO. 1128863 - DETAIL

Work Type / Sub Category	Date Complete	WO Number	Address	Task Details	Equipment Costs	Labor Costs	Materials/Other Service Costs	Sales Tax Total	Total Costs	B/C
Category	1/13/2020	2152584	7351 Fm 1960 E	Remove Water Meter (Vacant with Usage / Illegal Usage); pull meter's due to eminent domain	\$0.00	\$0.00	\$50.00	\$0.00	\$50.00	N
	1/13/2020	2152586	7351 Fm 1960 E Irr 1	Remove Water Meter (Vacant with Usage / Illegal Usage); pull meter's due to eminent domain	\$0.00	\$0.00	\$50.00	\$0.00	\$50.00	N
	1/13/2020	2152833	20242 Atascocita Lake Dr	Reinstall Water Meter; per Alan no after hour charge	\$0.00	\$0.00	\$50.00	\$0.00	\$50.00	N
	1/14/2020	2152990	8110 Hurst Forest Dr	Customer Move Out - Read Meter, Disconnect or Turn Off Service;	\$0.00	\$0.00	\$25.00	\$0.00	\$25.00	N
	1/13/2020	2153086	7351 Fm 1960 E	Repair, Replace or Adjust a Water Meter Box Assembly; replace broken box and lid	\$12.00	\$54.56	\$34.10	\$0.00	\$100.66	N
	1/14/2020	2153253	19626 Autumn Creek Ln	Customer Move In - Read Meter, Reconnect or Turn On Service;	\$0.00	\$0.00	\$25.00	\$0.00	\$25.00	N
	1/14/2020	2153265	20240 Ivy Point Cir	Investigate Poor Water Quality of a Water System; muddy water	\$12.00	\$32.74	\$0.23	\$0.00	\$44.97	N
	1/14/2020	2153386	20236 Sunny Shores Dr	Investigate Water System Leak; leak at meter box	\$16.00	\$43.65	\$0.23	\$0.00	\$59.88	N
	1/14/2020	2153606	8331 Laurel Leaf Ln	Locate a Water System Asset; locate hydrant valve	\$8.00	\$21.82	\$1.72	\$0.00	\$31.54	N
	1/14/2020	2153609	20406 Perryoak Dr	Locate a Water System Asset; locate hydrant valve	\$8.00	\$21.82	\$1.72	\$0.00	\$31.54	N
	1/14/2020	2153654	19619 Autumn Creek Ln	Locate a Water System Asset; locate hydrant valve	\$12.00	\$36.01	\$1.72	\$0.00	\$49.73	N
	1/14/2020	2153655	20430 Perryoak	Locate a Water System Asset; locate hydrant valve	\$12.00	\$36.01	\$1.72	\$0.00	\$49.73	N
	1/14/2020	2153658	20323 Sunny Shores Dr	Locate a Water System Asset; locate hydrant valve	\$12.00	\$36.01	\$0.00	\$0.00	\$48.01	N
	1/14/2020	2153662	20803 Tamarron Dr	Locate a Water System Asset; LOCATE Hydrant valve	\$8.00	\$24.01	\$0.00	\$0.00	\$32.01	N
	1/15/2020	2153899	20407 Woodsong Ct	Customer Move In - Read Meter, Reconnect or Turn On Service;	\$0.00	\$0.00	\$25.00	\$0.00	\$25.00	N
	1/15/2020	2154119	8110 Hurst Forest Dr	No Water Call, Investigate Problem; no water DateSched:	\$4.00	\$12.00	\$0.00	\$0.00	\$16.00	N
	1/15/2020	2154150	19611 Pine Echo Dr	No Water Call, Investigate Problem; Damon Starr 281-468- 9763 - the friend and will meet tech	\$4.00	\$12.00	\$0.00	\$0.00	\$16.00	N
	1/15/2020	2154537	HC132 District Area	Locate a Water System Asset; TAMRRON DR/ Pinehurst shadows Locate fire hydrant valve	\$12.00	\$36.01	\$1.72	\$0.00	\$49.73	N
	1/15/2020	2154673	19930 18th Fairway Dr	Replace, Adjust or Reset a Water Meter Box Lid; Replaced damaged meter box lid	\$4.00	\$11.64	\$7.70	\$0.00	\$23.34	N
	1/15/2020	2154674	8115 17th Green Dr	Repair, Replace or Adjust a Water Meter Box Assembly; adjusted meter box	\$12.00	\$34.92	\$0.00	\$0.00	\$46.92	N
	1/15/2020	2154675	8111 17th Green Dr	Replace, Adjust or Reset a Water Meter Box Lid; replaced damaged meter box lid	\$4.00 32	\$11.64	\$7.70	\$0.00	\$23.34	N

18 Feb 2020 09:09:04AM CST Go Green! Think before you print.

DISTRICT: HARRIS COUNTY MUD 132

INVOICE NO. 1128863 - DETAIL

Work Type / Sub Category	Date Complete	WO Number	Address	Task Details	Equipment Costs	Labor	Materials/Other	Sales Tax	Total Costs	B/
Category	1/15/2020	2154676	8019 Rebawood Dr	Replace, Adjust or Reset a Water Meter Box Lid; adjusted meter box	\$4.00	Costs \$11.64	Service Costs \$0.00	Total \$0.00	\$15.64	N
	1/16/2020	2454002		lid	20.00	201.01	40.00	40.00		_
	1/16/2020	2154803	20310 Arrow Cove Dr	Read Meter, Check For Leaks, Customer Requested; RE READ CHECK FOR LEAKS AND ACCURACY PLEASE LEAVE DOOR TAG	\$8.00	\$24.01	\$0.00	\$0.00	\$32.01	1
	1/16/2020	2154818	8327 Laurel Leaf Ln	Customer Move Out - Read Meter, Disconnect or Turn Off Service;	\$0.00	\$0.00	\$25.00	\$0.00	\$25.00	1
	1/16/2020	2155066	Dr	Reinstall Water Meter; reinstall reconnect DateSched: 01/16/20	\$0.00	\$0.00	\$50.00	\$0.00	\$50.00	1
	1/16/2020	2155375	8506 Atascocita Lake Way	Locate a Water System Asset; Locate fire hydrant valve	\$12.00	\$36.01	\$0.00	\$0.00	\$48.01	1
	1/16/2020	2155588	20350 Allegro Shores Ln	Replace, Adjust or Reset a Water Meter Box Lid; readjust meter box lid	\$4.00	\$11.64	\$0.00	\$0.00	\$15.64	
	1/16/2020	2155595	20407 Perryoak Dr	Investigate Water System Leak; leak problem	\$20.00	\$71.30	\$0.00	\$0.00	\$91.30	
	1/16/2020	2155605	20510 Atascocita Shores Dr	Repair, Replace or Adjust a Water Meter Box Assembly; readjust meter box	\$16.00	\$46.56	\$0.00	\$0.00	\$62.56	
	1/17/2020	2156362	7702 Pinehurst Shadow Dr	Meet and/or Assist Consultants or Contractors at a Water System; met with cd crew DateSched: 01/17/20	\$8.00	\$21.82	\$0.00	\$0.00	\$29.82	
	1/17/2020	2156514	8322 Laurel Leaf Ln	Investigate Water System Leak; leak near meter	\$32.00	\$139.68	\$0.00	\$0.00	\$171.68	
	1/20/2020	2157656	7021 Fm 1960 E	Investigate a Water System Problem; Painted valves	\$16.00	\$43.65	\$1.72	\$0.00	\$61.37	
	1/20/2020	2157659	7067 Fm 1960 E Ste E	Investigate a Water System Problem; paint hydrant valve	\$12.00	\$31.95	\$5.26	\$0.00	\$49.21	
	1/20/2020	2157661	6931 Fm 1960 E	Investigate Water System Leak; fire line was leaking for target	\$88.00	\$117.16	\$0.00	\$0.00	\$205.16	
	1/20/2020	2157663	6931 Fm 1960 E	Locate a Water System Asset; Located hydrant valve	\$12.00	\$32.74	\$1.72	\$0.00	\$46.46	
	1/21/2020	2158210	8223 Magnolia Glen Dr	Customer Move Out - Read Meter, Disconnect or Turn Off Service;	\$0.00	\$0.00	\$25.00	\$0.00	\$25.00	
	1/21/2020	2158242	8223 Magnolia Glen Dr	Customer Move In - Read Meter, Reconnect or Turn On Service;	\$0.00	\$0.00	\$25.00	\$0.00	\$25.00	
	1/21/2020	2159048	20410 Sunny Shores Dr	Investigate Water System Leak; leak at meter tag door	\$4.00	\$12.00	\$0.00	\$0.00	\$16.00	
	1/21/2020	2159158	8327 Rebawood Dr	Locate a Water System Asset; Locate fire hydrant valve	\$8.00	\$24.01	\$0.00	\$0.00	\$32.01	
	1/21/2020	2159159	20135 Sunny Shores Dr	Locate a Water System Asset; Locate fire hydrant valve	\$8.00	\$24.01	\$1.72	\$0.00	\$33.73	1
	1/21/2020	2159160	21130 Atascocita Point Dr	Locate a Water System Asset; Locate fire hydrant valve	\$8.00	\$24.01	\$1.72	\$0.00	\$33.73	1
		2159161	7711 Indian	Locate a Water System Asset;	\$8.00					

DISTRICT: HARRIS COUNTY MUD 132

INVOICE NO. 1128863 - DETAIL

Work Type / Sub Category	Date Complete	WO Number	Address	Task Details	Equipment Costs	Labor Costs	Materials/Other Service Costs	Sales Tax Total	Total Costs	B/0
outogory	1/21/2020	2159162	21102 Atascocita Place Dr	Locate a Water System Asset; Locate fire hydrant valve	\$12.00	\$36.01	\$0.00	\$0.00	\$48.01	N
	1/21/2020	2159164	8223 Lake Shore Villa Dr	Locate a Water System Asset; Locate fire hydrant valve	\$12.00	\$36.01	\$1.72	\$0.00	\$49.73	N
	1/21/2020	2159165	20342 Atascocita Shores Dr	Locate a Water System Asset; Locate fire hydrant valve	\$12.00	\$36.01	\$6.88	\$0.00	\$54.89	N
	1/21/2020	2159166	HC132 District Area	Locate a Water System Asset; Locate fire hydrant valve Amber cove/Atascocita shores	\$12.00	\$36.01	\$1.72	\$0.00	\$49.73	١
	1/21/2020	2159256	8407 Atascocita Lake Way	Repair, Replace or Adjust a Water Meter Box Assembly; Replace damage meter box	\$16.00	\$46.56	\$18.70	\$0.00	\$81.26	٨
	1/21/2020	2159257	20130 Atascocita Lake Dr	Repair, Replace or Adjust a Water Meter Box Assembly; Re-adjust meter box	\$12.00	\$34.92	\$0.00	\$0.00	\$46.92	N
	1/21/2020	2159258	8010 Pine Cup Dr	Repair, Replace or Adjust a Water Meter Box Assembly; Re-adjust meter box	\$8.00	\$23.28	\$0.00	\$0.00	\$31.28	N
	1/21/2020	2159259	8015 Pinehurst Trail Cir	Replace, Adjust or Reset a Water Meter Box Lid; Replace damage meter box lid	\$4.00	\$11.64	\$7.70	\$0.00	\$23.34	N
	1/21/2020	2159260	8003 Pine Cup Dr	Locate a Water System Asset; Locate hydrant valve	\$8.00	\$23.28	\$1.72	\$0.00	\$33.00	1
	1/21/2020	2159263	20162 Atascocita Lake Dr	Replace, Adjust or Reset a Water Meter Box Lid; Re-adjust meter box	\$4.00	\$11.64	\$0.00	\$0.00	\$15.64	ı
	1/23/2020	2159654	HC132 District Area	Hang Tags in District Area (Delinquent, NSF, customer service notice, boil water notices (active & resend), VWU); 27 red tags	\$40.00	\$120.04	\$6.01	\$0.00	\$166.05	٨
	1/23/2020	2161518	7902 12th Fairway Ln	Turn On Water Service After Disconnect for Non Payment;	\$0.00	\$0.00	\$25.00	\$0.00	\$25.00	1
	1/24/2020	2161872	20707 Kings Crown Ct	Customer Move Out - Read Meter, Disconnect or Turn Off Service;	\$0.00	\$0.00	\$25.00	\$0.00	\$25.00	N
	1/24/2020	2161873	8322 Amber Cove Dr	Customer Move Out - Read Meter, Disconnect or Turn Off Service;	\$0.00	\$0.00	\$25.00	\$0.00	\$25.00	١
	1/24/2020	2161900	20707 Kings Crown Ct	Customer Move In - Read Meter, Reconnect or Turn On Service;	\$0.00	\$0.00	\$25.00	\$0.00	\$25.00	1
	1/24/2020	2161901	7803 Cherry Place Ct	Customer Move In - Read Meter, Reconnect or Turn On Service;	\$0.00	\$0.00	\$25.00	\$0.00	\$25.00	1
	1/24/2020	2162502	8318 Bunker Bend Dr	Investigate Water System Leak; cci reporting water coming out from meter box	\$24.00	\$31.95	\$0.23	\$0.00	\$56.18	١
	1/24/2020	2162678	8322 Amber Cove Dr	Customer Move In - Read Meter, Reconnect or Turn On Service;	\$0.00	\$0.00	\$25.00	\$0.00	\$25.00	1
	1/26/2020	2163327	19615 Pine Cluster Ln	Investigate a Water System Problem; possible sewage stoppage	\$80.00	\$447.41	\$0.00	\$0.00	\$527.41	١
	1/27/2020	2163775	7703 Pinehurst Shadow Dr	Investigate a Water System Problem; pressure is low	34 \$16.00	\$21.30	\$0.23	\$0.00	\$37.53	١
-	1/28/2020	2164933	19702 Pine Cluster Ln	Customer Move In - Read Meter, Reconnect or Turn On Service;	\$0.00	\$0.00	\$25.00	\$0.00	\$25.00	V

18 Feb 2020 09:09:04AM CST

Go Green! Think before you print.

DISTRICT: HARRIS COUNTY MUD 132

INVOICE NO. 1128863 - DETAIL

Work Type / Sub Category	Date Complete	WO Number	Address	Task Details	Equipment Costs	Labor Costs	Materials/Other Service Costs	Sales Tax Total	Total Costs	B/C
	1/28/2020	2165019	19702 Pine Cluster Ln	Customer Move Out - Read Meter, Disconnect or Turn Off Service;	\$0.00	\$0.00	\$25.00	\$0.00	\$25.00	N
	1/28/2020	2165020	8110 Hurst Forest Dr	Customer Move Out - Read Meter, Disconnect or Turn Off Service;	\$0.00	\$0.00	\$25.00	\$0.00	\$25.00	N
	1/28/2020	2165253	18918 Town Center Blvd	Investigate Poor Water Quality of a Water System; brown water	\$16.00	\$42.60	\$0.00	\$0.00	\$58.60	N
	1/28/2020	2165277	6909 Atascocita Rd	Investigate Poor Water Quality of a Water System; water is coming out yellow	\$64.00	\$85.20	\$0.00	\$0.00	\$149.20	N
	1/28/2020	2165418	8110 Hurst Forest Dr	Customer Move In - Read Meter, Reconnect or Turn On Service;	\$0.00	\$0.00	\$25.00	\$0.00	\$25.00	N
	1/29/2020	2166081	HC132 District Area	Billing Turn Off Multi-Address WO- See Bulk Accounts tab for list of Addresses;	\$0.00	\$0.00	\$125.00	\$0.00	\$125.00	N
	1/29/2020	2166119	19623 Sweetgum Forest Dr	Customer Move Out - Read Meter, Disconnect or Turn Off Service;	\$0.00	\$0.00	\$25.00	\$0.00	\$25.00	N
	1/29/2020	2166162	19623 Sweetgum Forest Dr	Customer Move In - Read Meter, Reconnect or Turn On Service;	\$0.00	\$0.00	\$25.00	\$0.00	\$25.00	N
	1/29/2020	2166374	20514 Perryoak Dr	Investigate Water System Leak; leak at meter standing water	\$20.00	\$53.25	\$0.00	\$0.00	\$73.25	N
	1/29/2020	2166377	8610 Timber View Dr	Repair, Replace or Adjust a Water Meter Box Assembly; reset meter box DateSched: 01/29/20	\$8.00	\$21.30	\$0.00	\$0.00	\$29.30	N
	1/29/2020	2166436	8610 Timber View Dr	Turn On Water Service After Disconnect for Non Payment;	\$0.00	\$0.00	\$25.00	\$0.00	\$25.00	N
ν.	1/29/2020	2166580	20027 Magnolia Bend Dr	Turn On Water Service After Disconnect for Non Payment; reconnect DateSched: 01/29/20	\$0.00	\$0.00	\$25.00	\$0.00	\$25.00	N
	1/30/2020	2167795	20502 Riverside Pines Dr	Investigate Water System Leak; cci reporting leak at meter	\$16.00	\$21.30	\$0.00	\$0.00	\$37.30	N
	1/30/2020	2167819	7823 12th Fairway Ln	Turn On Water Service After Disconnect for Non Payment;	\$0.00	\$0.00	\$25.00	\$0.00	\$25.00	N
	1/31/2020	2168519	7519 Kings River Dr	Investigate a Water System Problem; locate meter provide a read and meter number	\$16.00	\$21.30	\$0.00	\$0.00	\$37.30	N
	1/31/2020	2168630	7015 Fm 1960 E	Read Meter, Check For Leaks, Customer Requested; READ MTR AND CALL DEBORAH AT INFRAMARK 281.579.4503	\$8.00	\$10.65	\$0.23	\$0.00	\$18.88	N
	1/31/2020	2168646	19615 Fairway Island	Customer Move Out - Read Meter, Disconnect or Turn Off Service;	\$0.00	\$0.00	\$25.00	\$0.00	\$25.00	N
	2/3/2020	2169201	19514 Sandy Shore Ln	Investigate Water System Leak; cci reporting leak by side of house by garage	\$16.00	\$42.60	\$0.00	\$0.00	\$58.60	N
	2/3/2020	2169745	20208 Atascocita Shores Dr	Investigate Water System Leak; Investigate leak on right side of property leading to curb. Knock on door or tag door with results. Contact Terry 713-855-4104 or 281- 852-3048	\$32.00 35	\$42.60	\$0.00	\$0.00	\$74.60	N

INFRAMARK, LLC Go Green! Think before you print. DISTRICT: HARRIS COUNTY MUD 132

INVOICE NO. 1128863 - DETAIL

Work Type / Sub	Date	WO	Address	Task Details	Equipment	Labor		Sales Tax	Total Costs	B/C
Category	Complete	Number	Market Land		Costs	Costs	Service Costs	Total		
	2/3/2020	2169893	8026 17th Green Dr	Customer Move Out - Read Meter, Disconnect or Turn Off Service;	\$0.00	\$0.00	\$25.00	\$0.00	\$25.00	N
	2/3/2020	2169894	8007 Pinehurst Trail Cir	Customer Move Out - Read Meter, Disconnect or Turn Off Service:	\$0.00	\$0.00	\$25.00	\$0.00	\$25.00	N
	2/3/2020	2170273	7606 Pinehurst Shadow Dr	Meet and/or Assist Consultants or Contractors at a Water System; met with Magna flow to get a line tv	\$24.00	\$31.95	\$0.00	\$0.00	\$55.95	N
	2/3/2020	2170283	7606 Pinehurst Shadow Dr	Meet and/or Assist Consultants or Contractors at a Water System; Met with contractors to turn off main line	\$64.00	\$85.20	\$0.00	\$0.00	\$149.20	N
				General Maintenance & Repairs Total	\$1,928.00	\$5,260.74	\$2,110.54	\$0.00	\$9,299.29	
Site Inspections										
	1/6/2020	1986774	7710 Pine Green Ln	Pre-site Inspection - Residential;	\$0.00	\$0.00	\$35.00	\$0.00	\$35.00	N
				Site Inspections Total	\$0.00	\$0.00	\$35.00	\$0.00	\$35.00	
				MW Total	\$11,623.64	\$15,881.61	\$3,651.41	\$0.00	\$31,156.66	
Maintenance, Water		1								
WP1										-
Administrative		 								_
Services										
	1/10/2020	2151940	8503 Rebawood Dr	Deliver or Post Notices in a District Area; WP1 Posted Public Notice —	\$4.00	\$18.55	\$0.00	\$0.00	\$22.55	N
	1/10/2020	2151941	8503 Rebawood Dr	Billable Operations at a Water Plant (normal hours, after normal hours, weekends & holidays); Updated Safety Signs and Items	\$20.00	\$92.76	\$34.35	\$0.00	\$147.11	N
1974, O. 11 Page 1970, 1970, 1970, 1970, 1970, 1970, 1970, 1970, 1970, 1970, 1970, 1970, 1970, 1970, 1970, 1970	1/15/2020	2154658	8503 Rebawood Dr	TCEQ Water Plant Inspection Report; TCEQ inspection	\$40.00	\$469.82	\$0.00	\$0.00	\$509.82	N
	1/15/2020	2155368	8503 Rebawood Dr	TCEQ Water Plant Inspection Report; TCEQ Inspection of water plants 1 & 2	\$32.00	\$391.45	\$0.00	\$0.00	\$423.45	N
				Administrative Services Total	\$96.00	\$972.58	\$34.35	\$0.00	\$1,102.93	
General Maintenance & Repairs				1 1						
	12/30/2019	2143859	8503 Rebawood Dr	Investigate a Problem at a Water Plant; Investigate issues with Well Motor Oil Drip Pan.	\$24.00	\$111.31	\$0.00	\$0.00	\$135.31	N
	1/2/2020	2146346	8503 Rebawood Dr	Investigate a Problem at a Water Plant; Investigate Unbalanced (air/water) HPT	\$16.00	\$74.20	\$0.00	\$0.00	\$90.20	N
	1/7/2020	2149044	8503 Rebawood Dr	Meet and/or Assist Consultants or Contractors at a Water Plant; HC132 district- meet management for plant inspections	\$40.00	\$218.25	\$0.00	\$0.00	\$258.25	N
	1/8/2020	2149969	8503 Rebawood Dr	Purchase Supplies for a Water Plant; purchase supplies	\$16.00 36	\$87.30	\$75.14	\$0.00	\$178.44	N

18 Feb 2020 09:09:04AM CST

Go Green! Think before you print.

DISTRICT: HARRIS COUNTY MUD 132

INVOICE NO. 1128863 - DETAIL

Work Type / Sub Category	Date Complete	WO Number	Address	Task Details	Equipment Costs	Labor Costs	Materials/Other Service Costs	Sales Tax Total	Total Costs	B/0
	1/8/2020	2150386	8503 Rebawood Dr	Billable Operations at a Water Plant (normal hours, after normal hours, weekends & holidays); Installed and updated facility / safety signs	\$12.00	\$55.65	\$0.00	\$0.00	\$67.65	N
	1/9/2020	2150976	8503 Rebawood Dr	Investigate a Problem at a Water Plant; Booster pump failure alarm	\$24.00	\$153.87	\$0.00	\$0.00	\$177.87	N
	1/9/2020	2151254	8503 Rebawood Dr	Billable Operations at a Water Plant (normal hours, after normal hours, weekends & holidays); Install and updated facility / safety signs	\$8.00	\$37.10	\$0.00	\$0.00	\$45.10	N
	1/15/2020	2155474	8503 Rebawood Dr	Billable Operations at a Water Plant (normal hours, after normal hours, weekends & holidays); install confined space signs and mesh screens where necessary	\$8.00	\$43.65	\$68.71	\$0.00	\$120.36	N
	1/17/2020	2156656	8503 Rebawood Dr	Investigate a Problem at a Water Plant; booster pump failure	\$4.00	\$24.55	\$0.00	\$0.00	\$28.55	N
	1/24/2020	2162571	8503 Rebawood Dr	Investigate a Problem at a Water Plant; Tighten packing gland on booster pump number 4 Jockey pump	\$12.00	\$51.29	\$0.00	\$0.00	\$63.29	N
	1/28/2020	2164454	8503 Rebawood Dr	Investigate a Problem at a Water Plant; Investigate Jockey pump after tightening packing gland found Jockey pump will need to be polled called ARS to make arrangements for pump repairs	\$8.00	\$34.19	\$0.00	\$0.00	\$42.19	N
	1/28/2020	2165303	8503 Rebawood Dr	Billable Operations at a Water Plant (normal hours, after normal hours, weekends & holidays); preform outer yearly tank inspection	\$16.00	\$68.38	\$0.00	\$0.00	\$84.38	N
	1/28/2020	2168892	8503 Rebawood Dr	Billable Operations at a Water Plant (normal hours, after normal hours, weekends & holidays); meet usgs to test well water static level	\$16.00	\$68.38	\$0.00	\$0.00	\$84.38	N
	1/31/2020	2168984	8503 Rebawood Dr	Investigate a Problem at a Water Plant; reset air compressor over load for air compressor number one and tested DateSched: 01/31/20	\$12.00	\$51.29	\$0.00	\$0.00	\$63.29	N
	1/31/2020	2169016	8503 Rebawood Dr	Investigate a Problem at a Water Plant; restarted auto dialer and cell phone modem so system would call out all ok DateSched: 01/31/20	\$8.00	\$34.19	\$0.00	\$0.00	\$42.19	N
				General Maintenance & Repairs Total	\$224.00	\$1,113.60	\$143.85	\$0.00	\$1,481.45	
Inspections					37					_

DISTRICT: HARRIS COUNTY MUD 132

INVOICE NO. 1128863 - DETAIL

Work Type / Sub Category	Date Complete	WO Number	Address	Task Details	Equipment Costs	Labor Costs	Materials/Other Service Costs	Sales Tax Total	Total Costs	В
Category	1/15/2020	2132089	8503 Rebawood Dr	Backflow Prevention Inspection - Commercial; Sched#: 6158 SchedType: DateSched: 01/01/20	\$0.00	\$0.00	\$100.00	A CONTRACTOR OF THE PARTY OF TH	\$100.00	
				Inspections Total	\$0.00	\$0.00	\$100.00	\$0.00	\$100.00	
Maintenance										Г
	12/12/2019	2145390	8503 Rebawood Dr	Cellular Communications Monthly Service Fee; Sched#: 4676 SchedType: ELEC DateSched: 01/01/20	\$0.00	\$0.00	\$375.00	\$0.00	\$375.00	
	1/14/2020	2150625	8503 Rebawood Dr	General Repair of a Water Plant Asset; remove and cap off old fluoride lines	\$48.00	\$164.78	\$1.60	\$0.00	\$214.38	
	1/9/2020	2151263	8503 Rebawood Dr	General Repair of a Water Plant Asset; Remove old injection point on header	\$55.00	\$131.15	\$13.19	\$0.00	\$199.34	
	1/9/2020	2151264	8503 Rebawood Dr	General Repair of a Water Plant Asset; Install guard on well shaft	\$55.00	\$131.15	\$33.28	\$0.00	\$219.43	
	1/9/2020	2151265	8503 Rebawood Dr	General Repair of a Water Plant Asset; Repair flapper valve on GST 2	\$55.00	\$131.15	\$20.09	\$0.00	\$206.24	
	1/9/2020	2151266	8503 Rebawood Dr	General Repair of a Water Plant Asset; Repair leak on Jockey Pump	\$55.00	\$131.15	\$0.00	\$0.00	\$186.15	
	1/17/2020	2157056	8503 Rebawood Dr	General Repair of a Water Plant Asset; Repair leak on jockey pump	\$82.50	\$207.56	\$0.00	\$0.00	\$290.06	
				Maintenance Total	\$350.50	\$896.94	\$443.17	\$0.00	\$1,690.61	
Subcontract Services										
	12/27/2019	2135798	8503 Rebawood Dr	Purchase Subcontracted Services for Water Plant;	\$0.00	\$0.00	\$16.50	\$0.00	\$16.50	
				Subcontract Services Total	\$0.00	\$0.00	\$16.50	\$0.00	\$16.50	
				WP1 Total	\$670.50	\$2,983.12	\$737.87	\$0.00	\$4,391.49	
WP2										
Administrative Services										
	1/10/2020	2151942	19441 W Lake Houston Pkwy	Billable Operations at a Water Plant (normal hours, after normal hours, weekends & holidays); WP2 Met with Maintenance to update alarm systems	\$16.00	\$74.20	\$0.00	\$0.00	\$90.20	
				Administrative Services Total	\$16.00	\$74.20	\$0.00	\$0.00	\$90.20	
General Maintenance & Repairs										
	1/3/2020	2146849	19441 W Lake Houston Pkwy	Investigate a Problem at a Water Plant; low cl2 residual	\$8.00	\$37.10	\$0.57	\$0.00	\$45.67	
	1/6/2020	2147998	19441 W Lake Houston Pkwy	Investigate a Problem at a Water Plant; Investigate no run time at WP2	\$8.00	\$37.10	\$0.00	\$0.00	\$45.10	
	1/9/2020	2150768	19441 W Lake Houston Pkwy	Investigate a Problem at a Water Plant; respond to audible intruder alarm	38 \$16.00	\$68.38	\$0.00	\$0.00	\$84.38	

18 Feb 2020 09:09:04AM CST Go Green! Think before you print.

DISTRICT: HARRIS COUNTY MUD 132

INVOICE NO. 1128863 - DETAIL

Vork Type / Sub	Date	WO	Address	Task Details	Equipment	Labor	Materials/Other	Sales Tax	Total Costs	B/
Category	Complete	Number			Costs	Costs	Service Costs	Total		
	1/14/2020	2153760	19441 W Lake Houston Pkwy	Purchase Supplies for a Water Plant; purchase supplies for WP	\$16.00	\$87.30	\$23.98	\$0.00	\$127.28	ı
	1/14/2020	2153761	19441 W Lake Houston Pkwy	Billable Operations at a Water Plant (normal hours, after normal hours, weekends & holidays); - prepare plant for TCEQ inspection	\$24.00	\$130.95	\$0.00	\$0.00	\$154.95	Ī
	1/16/2020	2155472	19441 W Lake Houston Pkwy	Billable Operations at a Water Plant (normal hours, after normal hours, weekends & holidays); install confined space signs and mesh screens where necessary	\$8.00	\$43.65	\$68.71	\$0.00	\$120.36	
	1/16/2020	2155476	19441 W Lake Houston Pkwy	Investigate a Problem at a Water Plant; West Lake Houston Parkway- investigate faulty air relief	\$4.00	\$21.82	\$0.00	\$0.00	\$25.82	
	1/28/2020	2165295	19441 W Lake Houston Pkwy	Billable Operations at a Water Plant (normal hours, after normal hours, weekends & holidays); preform outer yearly tank inspection	\$16.00	\$68.38	\$0.00	\$0.00	\$84.38	1
				General Maintenance & Repairs Total	\$100.00	\$494.68	\$93.26	\$0.00	\$687.94	
Maintenance	1			1000						\vdash
	1/14/2020	2150627	19441 W Lake Houston Pkwy	General Repair of a Water Plant Asset; remove and cap off old fluoride lines	\$48.00	\$164.78	\$4.13	\$0.00	\$216.91	
	1/10/2020	2150666	19441 W Lake Houston Pkwy	General Repair of a Water Plant Asset, Check lights and security alarm - Call Ryan-	\$192.00	\$549.12	\$98.92	\$0.00	\$840.04	
	1/9/2020	2151267	19441 W Lake Houston Pkwy	General Repair of a Water Plant Asset; Repair leak on Booster pump 3	\$55.00	\$131.15	\$0.00	\$0.00	\$186.15	
				Maintenance Total	\$295.00	\$845.05	\$103.05	\$0.00	\$1,243.10	
				WP2 Total	\$411.00	\$1,413.93	\$196.31	\$0.00	\$2,021.24	
				WP Total	\$1,081.50	\$4,397.05	\$934.17	\$0.00	\$6,412.72	
	1			Invoice Total	\$20,132.24	\$33 620 25	\$9,653,40	\$0.00	\$63,405.89	-

HC 132 Pymts for 5/1/19 - 5/31/19

Mail	Web - CC	CC ACH	Instapay	IVR - CC	Web-Eck	Web - Eck	Bank ACH	IVR - Eck	Uscan	Ureceivable	Walk ins
	191	119	11.	34		83	378	54	472	393	11

Total Payments

1746

HC 132 Pymts for 6/1/19 - 6/30/19

Mail	Web - CC	CC ACH	CC Instapay	IVR - CC	Web-Eck	Instapay-Eck	Bank ACH	IVR - Eck	Uscan	Jreceivable	Walk ins
	178	120	17	38	88	2	388	50	480	393	13

Total Payments 1767

HC 132 Pymts for 7/1/19 - 7/31/19

1	Web - CC	CC ACH	CC Instapay	IVR - CC	Web · Eck	Instapay - Eck	Bank ACH	IVR - Eck	Uscan	Jreceivable	Walk ins
	177	120	18	39	86	1	380	55	494	417	8

Total Payments

1795

HC 132 Pymts for 8/1/19 - 8/31/19

Web - CC	CC ACH	CC Instapay	IVR - CC	Web - Eck	Instapay - Eck	Bank ACH	IVR - Eck	Uscan	Jreceivable	Walk ins
193	120	21	50	82	3	383	42	500	406	8

Total Payments 1808

HC 132 Pymts for 10/1/19 - 10/31/19

1	Web - CC	CC ACH	CC Instapa	IVR - CC	Web - Eck	Instapay - Eck	Bank ACH	IVR - Eck	Uscan	Jreceivable	Walk ins
	202	121	16	55	96	6	385	62	485	378	6

Total Payments 1812

HC 132 Pymts for 11/1/19 - 11/30/19

ı	Web - CC	CC ACH	CC Instapay	IVR - CC	Web - Eck	Instapay - Eck	Bank ACH	IVR - Eck		Jreceivable	Walk ins
ı	200	121	39	38	82	1	387	56	459	385	5

Total Payments 1753

HC 132 Pymts for 12/1/19 - 12/31/19

Web - CC	CC ACH	CC Instapay	IVR - CC	Web - Eck	instapay - Eck	Bank ACH	IVR - Eck	Uscan	Jreceivable	Walk ins
216	118	20	51	82	5	382	50	508	401	6

1839 Total Payments

HC 132 Pymts for 1/1/20 - 1/31/20

Web - CC	CC ACH	CC Instapay	IVR - CC	Web - Eck	instapay - Eck	Bank ACH	IVR - Eck	Uscan	Jreceivable	Walk ins
228	119	20	58	97	- 6	387	57	456	409	7

Total Payments 1844

Web - CC = Customer made a credit card payment online

CC ACH = Customers set up for recurring draft with their credit card

CC Instapay = Customer used the scan code on bill to make a payment with credit card

IVR - CC = Customer made a credit card payment by phone

Web - Eck = Customer made a payment by check online

Instapay Eck. Customer used the scan code on bill to make a payment with check

Bank ACH = Customers set up for recurring draft with their bank account

IVR - Eck = Customer made a payment by check by phone

Uscan = Customer mailed in payment to PO Box on remit stub

Ureceivables Customer has set up payment through their bank and it is a wire transfer

Walk-in = Customer came in to one of our payment offices and made payment with check, cashiers check or money order

HC132 - InfraSMART (Scheduled Maintenance Asset Reliability Tracker)

18 Feb 2020 09:06:44AM CST

Sched#	District	Asset ID	Asset Description	Asset Address	Activity Code	Activity Description	Interval	Last Comp	Next Sche
	HC132	HC132-LS1	Harris County MUD # 132 - Lift Station # 1	Rd E		Six Month Mechanical Lubrication PM (Mechanical)	6-M	10/22/2019	3/1/202
	HC132	HC132-LS1	Harris County MUD # 132 - Lift Station # 1	Rd E	PM12MSUBP M	Annual Submersible Pump PM (Mechanical) must verify work type	12-M	4/24/2019	3/1/202
	HC132	HC132-LS1	Harris County MUD # 132 - Lift Station # 1	Rd E	PM12MMCHL	Annual Mechanical Lubrication PM (Mechanical)	12-M	3/15/2019	3/1/202
	HC132	HC132-LS1	Harris County MUD # 132 - Lift Station # 1	Rd E	PM12MGENL DEL	Annual Generator Electrical Load Test for a	12-M	6/14/2019	3/1/202
	HC132	HC132-LS1	Harris County MUD # 132 - Lift Station # 1	Rd E	MTXCCCOM	Cellular Communications Monthly Service Fee	1-M	2/13/2020	3/1/202
	HC132	HC132-LS2	Harris County MUD # 132 - Lift Station # 2	Pt	PM12MSUBP M	Annual Submersible Pump PM (Mechanical) must verify work type	12-M	2/27/2019	3/1/202
	HC132	HC132-LS2	Harris County MUD # 132 - Lift Station # 2	Pt	PM12MMCHL	Annual Mechanical Lubrication PM (Mechanical)	12-M	3/14/2019	3/1/202
	HC132	HC132-LS2	Harris County MUD # 132 - Lift Station # 2	Pt	DEL	Annual Generator Electrical Load Test for a	12-M	4/11/2019	3/1/202
	HC132	HC132-LS2	Harris County MUD # 132 - Lift Station # 2	7603 Kings River Pt	PM6MMECHL	Six Month Mechanical Lubrication PM (Mechanical)	6-M	10/22/2019	3/1/202
	HC132	HC132-LS3	Harris County MUD # 132 - Lift Station # 3	21310 Atascocita Point Dr	PM6MMECHL	Six Month Mechanical Lubrication PM (Mechanical)	6-M	10/28/2019	3/1/202
	HC132	HC132-LS3	Harris County MUD # 132 - Lift Station # 3	21310 Atascocita Point Dr	PM12MSUBP M	Annual Submersible Pump PM (Mechanical) must verify work type	12-M	2/27/2019	3/1/202
	HC132	HC132-LS3	Harris County MUD # 132 - Lift Station # 3	Point Dr		Annual Mechanical Lubrication PM (Mechanical)	12-M	3/14/2019	3/1/202
	HC132	HC132-LS3	Station # 3	21310 Atascocita Point Dr	PM12MGENL DEL	Annual Generator Electrical Load Test for a	12-M	4/11/2019	3/1/202
	HC132	HC132-WP1	Harris County MUD # 132 - Water Plant # 1	8503 Rebawood Dr		Annual Mechanical Lubrication PM (Mechanical)	12-M	3/28/2019	3/1/202
	HC132	HC132-WP1	Harris County MUD # 132 - Water Plant # 1	8503 Rebawood Dr	DEL	Annual Generator Electrical Load Test for a	12-M	3/14/2019	3/1/202
	HC132	HC132-WP1	Harris County MUD # 132 - Water Plant # 1	8503 Rebawood Dr		Cellular Communications Monthly Service Fee	1-M	2/13/2020	3/1/202
<u>4938</u>	HC132	HC132-WP1	Harris County MUD # 132 - Water Plant # 1	8503 Rebawood Dr	PM6MMECHL	Six Month Mechanical Lubrication PM (Mechanical)	6-M	10/28/2019	3/1/202

18 Feb 2020 09:06:44AM CST

HC132 - InfraSMART (Scheduled Maintenance Asset Reliability Tracker)

Sched#	District	Asset ID	Asset Description	Asset Address	Activity Code	Activity Description	Interval	Last Comp	Next Sched
3639	HC132	HC132-WP2	Harris County MUD # 132 - Water Plant # 2	19441 W Lake Houston Pkwy		Annual Mechanical Lubrication PM (Mechanical)	12-M	3/12/2019	3/1/2020
3651	HC132	HC132-WP2	Harris County MUD # 132 - Water Plant # 2	19441 W Lake Houston Pkwy	PM12MGENL DEL	Annual Generator Electrical Load Test for a	12-M	3/15/2019	3/1/2020
4939	HC132	HC132-WP2	Harris County MUD # 132 - Water Plant # 2	19441 W Lake Houston Pkwy	PM6MMECHL	Six Month Mechanical Lubrication PM (Mechanical)	6-M	10/24/2019	3/1/2020
1546	HC132	HC132-WP1	Harris County MUD # 132 - Water Plant # 1	8503 Rebawood Dr	РМЗММСНЬ	Three Month Mechanical Lubrication PM (Mechanical)	3-M	12/18/2019	3/2/2020
1547	HC132	HC132-WP2	Harris County MUD # 132 - Water Plant # 2	19441 W Lake Houston Pkwy	РМЗММСНЬ	Three Month Mechanical Lubrication PM (Mechanical)	3-M	12/18/2019	3/2/2020
3101	HC132	HC132-LS1	Harris County MUD # 132 - Lift Station # 1	Rd E	PM12MESCN	Annual Electrical System & MCC PM (Electrical)	12-M	4/1/2019	4/1/2020
7057	HC132	HC132-LS1	Harris County MUD # 132 - Lift Station # 1	Rd E	PMLSCLEAN	Lift Station Cleanup	6-M		4/1/2020
3102	HC132	HC132-LS2	Harris County MUD # 132 - Lift Station # 2	7603 Kings River Pt		Annual Electrical System & MCC PM (Electrical)	12-M	3/29/2019	4/1/2020
	HC132	HC132-LS2	Harris County MUD # 132 - Lift Station # 2	Pt		Lift Station Cleanup	6-M		4/1/2020
3103	HC132	HC132-LS3	Harris County MUD # 132 - Lift Station # 3	Point Dr	PM12MESCN	Annual Electrical System & MCC PM (Electrical)	12-M	3/29/2019	4/1/2020
7059	HC132	HC132-LS3	Harris County MUD # 132 - Lift Station # 3	21310 Atascocita Point Dr	PMLSCLEAN	Lift Station Cleanup	6-M		4/1/2020
3104	HC132	HC132-WP1	Harris County MUD # 132 - Water Plant # 1	8503 Rebawood Dr	PM12MESCN	Annual Electrical System & MCC PM (Electrical)	12-M	4/10/2019	4/1/2020
<u>3291</u>	HC132	HC132-WP1	Harris County MUD # 132 - Water Plant # 1	8503 Rebawood Dr	PM12MCHMF D	Annual Chemical Feed System PM (Chlorination) must verify	12-M	4/30/2019	4/1/2020
	HC132	HC132-WP2	Harris County MUD # 132 - Water Plant # 2	19441 W Lake Houston Pkwy		Annual Electrical System & MCC PM (Electrical)	12-M	4/3/2019	4/1/2020
3292	HC132	HC132-WP2	Harris County MUD # 132 - Water Plant # 2	19441 W Lake Houston Pkwy	PM12MCHMF D	Annual Chemical Feed System PM (Chlorination) must verify	12-M	4/30/2019	4/1/2020
1394	HC132	HC132-LS1	Harris County MUD # 132 - Lift Station # 1	8411 Fm 1960 Rd E	PM3MADLR	Three Month Communication & Alarm System PM (Electrical)	3-M	2/4/2020	5/1/2020
1395	HC132	HC132-LS2	Harris County MUD # 132 - Lift Station # 2	7603 Kings River Pt	PM3MADLR	Three Month Communication & Alarm System PM (Electrical)	3-M	2/4/2020	5/1/2020
1396	HC132	HC132-LS3	Harris County MUD # 132 - Lift Station # 3	21310 Atascocita Point Dr	PM3MADLR	Three Month Communication & Alarm System PM (Electrical)	3-M	2/4/2020	5/1/2020

HC132 - InfraSMART (Scheduled Maintenance Asset Reliability Tracker)

18 Feb 2020 09:06:44AM CST

Sched#	District	Asset ID	Asset Description	Asset Address	Activity Code	Activity Description	Interval	Last Comp	Next Sched
	HC132	HC132-WP1	Harris County MUD # 132 - Water Plant # 1	8503 Rebawood Dr	PM3MADLR	Three Month Communication & Alarm System PM (Electrical)	3-M	2/7/2020	5/1/2020
	HC132	HC132-WP2	Harris County MUD # 132 - Water Plant # 2	19441 W Lake Houston Pkwy	PM3MADLR	Three Month Communication & Alarm System PM (Electrical)	3-M	2/7/2020	5/1/2020
	HC132	HC132-LS1	Station # 1	8411 Fm 1960 Rd E	PM6MMCKLV	Six Month Check Valve PM (Mechanical) must verify work type	6-M	2/10/2020	8/1/2020
	HC132	HC132-LS2	Harris County MUD # 132 - Lift Station # 2	7603 Kings River Pt	PM6MMCKLV	Six Month Check Valve PM (Mechanical) must verify work type	6-M	2/10/2020	8/1/2020
6287	HC132	HC132-LS3	Harris County MUD # 132 - Lift Station # 3	21310 Atascocita Point Dr	PM6MMCKLV	Six Month Check Valve PM (Mechanical) must verify work type	6-M	8/15/2019	8/1/2020
3151	HC132	HC132-LS1	Harris County MUD # 132 - Lift Station # 1	8411 Fm 1960 Rd E	PM12MIFRSR Y	Annual Infrared Survey PM (Electrical) must verify work type	12-M	11/1/2019	11/1/2020
	HC132	HC132-LS2	Harris County MUD # 132 - Lift Station # 2	7603 Kings River Pt	Y	Annual Infrared Survey PM (Electrical) must verify work type	12-M	11/1/2019	11/1/2020
3153	HC132	HC132-LS3	Harris County MUD # 132 - Lift Station # 3	21310 Atascocita Point Dr	PM12MIFRSR Y	Annual Infrared Survey PM (Electrical) must verify work type	12-M	11/1/2019	11/1/2020
	HC132	HC132-WP1	Harris County MUD # 132 - Water Plant # 1	8503 Rebawood Dr	Y	Annual Infrared Survey PM (Electrical) must verify work type	12-M	11/8/2019	11/1/2020
<u>3155</u>	HC132	HC132-WP2	Harris County MUD # 132 - Water Plant # 2	19441 W Lake Houston Pkwy	PM12MIFRSR Y	Annual Infrared Survey PM (Electrical) must verify work type	12-M	10/31/2019	11/1/2020

INFRAMARK Work Order WO#: 2128898 Dept: 5827 WO Type: MS District: HC132

Resp: OPS

Issued: 12/6/2019

Asset ID/Description: /

MSSUB/Purchase Subcontracted Services for Sewer System Asset Activity Code/Description:

Address/Location: 7719 Hurst Forest Dr

Additional Address/Location or Task Details:

Assigned To: Accounts Receivable

Sched:

40900

Utility Staking #:

Req By: Magna Flow

UCC Start:

GL Code: UCC End:

OLD Meter ID:

Read:

MIU:

Special Class:

Meter ID: NEW

РО

Read:

MIU:

Gallons Flushed:

Date Complete: 12/31/2019 12:00 AM Attachments: 1

Backcharge To:

L-B-S:

Material / Inventory ID

Vendor / Description

Magna Flow inv# 60642

PO# / P-Card

93495

Qty 1.00

Price \$2,265.47

Labor / Equipment ID

Job Class

Date

Time In

Time Out

OT?

Milestone: Closed

Invoice#: 1128863

Date Invoiced: 2/13/2020

Total Price:

\$2,265.47

Mgr Rev Req:

BID/Est Cost:

\$0.00 Manager Name:

Billing Notification:

No

Field Comments:

Request PO

No Problem Found

Customer Responsibility

New WO

New Asset Void WO/Reason:



Magna Flow Environmental, Inc.

Houston, Texas 77205

In oice

Date	Invoice #
12/31/2019	60642

Bill To	
Inframark HC MUD #132 283 Lockhaven Dr Suite 208 Houston, TX 77073	

Project /	Job#		P.O. No.	Terms	Rep	Location		Due Date
39740			Net 30	GH	HC MUD #132		2/7/2020	
Qt Item				Description		Rate	Amount	
4 4 12 6	In Out Vactor Support Helper(s) Disposal Fuel Sure) (a) L/F	HC MUD #132 12/5/2019 12/5/2019 Jet Blocked Line of Vactor Support Truck 3 Helpers Disposal @ (L/F) Fuel Surcharge @	4 Hour(s) 4 Hour(s) 12 Hour(s) 6 Yard(s))))	Forest	190.00 40.00 40.00 100.00 59.52	760.00 160.00 480.00 600.00 59.52
Phoi 281-44			Fax #	Thank you	for your Businc	ss! Balance D	ue	\$2,059.52

Please Remit To: Magna Flow Environmental, Inc. PO Box 4356, Dept. # 695 Houston, TX 77210-4356

District: HC132

WO#: 2143237 Dept: 5827 WO Type: MS

Resp: OPS

Issued: 12/30/2019

Asset ID/Description:

Activity Code/Description:

MSSUB/Purchase Subcontracted Services for Sewer System Asset

Address/Location:

8118 17th Green Dr

Sched:

Additional Address/Location or Task Details:

Req By: Magna Flow

Assigned To: Accounts Receivable

40900 GL Code:

Utility Staking #:

UCC Start:

UCC End:

OLD Meter ID: Read:

MIU:

Special Class:

NEW

РО

Meter ID:

Read:

MIU:

Gallons Flushed:

Qty

Date Complete: 12/31/2019 12:00 AM Attachments: 1

Magna Flow inv# 60643

Backcharge To:

L-B-S:

Price

Material / Inventory ID

Vendor / Description

94395

PO# / P-Card

1.00

\$1,066.09

Labor / Equipment ID

Job Class

Date

Time In

Time Out

OT?

Milestone: Closed

Invoice#: 1128863

Date Invoiced: 2/13/2020

Total Price:

\$1,066.09

Mgr Rev Req:

BID/Est Cost:

\$0.00 Manager Name:

Billing Notification:

No

Field Comments:

Request PO

No Problem Found Customer Responsibility

New WO

New Asset Void WO/Reason:



Magna Flow Environmental, Inc.

Houston, Texas 77205

In oice

Date	Invoice #
12/31/2019	60643

Bill To
Inframark
HC MUD #132
283 Lockhaven Dr Suite 208
Houston, TX 77073

Project / Job	p #	P.O. No.	Terms	Rep	Location		Due Date
39833 94395		94395	Net 30	GH	HC MUD #132		2/7/2020
Qt	Item		and the second second	Description		Rate	Amount
Fu		Vactor	e @ 8118 Pinc Gr 4 Hour(s) @ 6.47% 4 Hour(s)	een		190.00 6.47% 40.00	760.00 49.17 160.00
Phone #	#	Fax#	Thank you	for your Business!	Balance Du	10	\$969.1

Please Remit To: Magna Flow Environmental, Inc. PO Box 4356, Dept. # 695 Houston, TX 77210-4356

District: HC132

WO#: 2145536 Dept: 5827 WO Type: MS

Resp: OPS

Issued: 1/2/2020

Asset ID/Description:

Activity Code/Description: Address/Location: HC132 District Area

MSSUB/Purchase Subcontracted Services for Sewer System Asset

Additional Address/Location or Task Details:

Req By: Bio-Sep

Assigned To: Accounts Receivable

Sched:

Utility Staking #:

UCC Start:

40900 GL Code:

Read:

UCC End:

OLD Meter ID:

Read:

MIU:

Special Class: Gallons Flushed:

Qty

NEW Meter ID: Date Complete: 1/6/2020 12:00 AM

РΟ

Attachments: 1

Bio-Sep inv# 1643

MIU: Backcharge To:

L-B-S:

Price

Material / Inventory ID

Vendor / Description

PO# / P-Card

94598

1.00

\$908.59

Labor / Equipment ID

Job Class

Date

Time In

Time Out

OT?

Milestone: Closed

Invoice#: 1128863 BID/Est Cost:

Date Invoiced: 2/13/2020

Total Price:

\$908.59

Mgr Rev Req: Field Comments:

Request PO

\$0.00 Manager Name:

Billing Notification:

No

No Problem Found Customer Responsibility

New WO

New Asset Void WO/Reason:

BIO-SEP, INC.

P.O. Box 32 Cypress, TX 77410-0032 Ph. 281-373-0600 Date Invoice # 1/6/20 1643

Bill To Inframark – Accounts Payable 283 Lockhaven Suite 208 Houston, TX 77073-5518 Ship To Inframark – Accounts Payable 283 Lockhaven Suite 208 Humble, TX 77073-5518 Attn: Laura Zito

P.O. #94598

Quantity Ordered	Quantity Shipped	Description	Unit Price	Amount
11	11	5 gal. containers Medina's D-part	14.05 per gal.	772.75

Item for 132

Freight 53.24

Tax Exempt

TOTAL \$ 825.99

Thank You

District: HC132

WO#: 2163327 Dept: 5827 WO Type: MW

Resp: OPS

Issued: 1/26/2020

Asset ID/Description:

Activity Code/Description:

MWINVPRB/Investigate a Water System Problem

Address/Location:

19615 Pine Cluster Ln

Sched:

Additional Address/Location or Task Details:

possible sewage stoppage Assigned To: Accounts Receivable

Req By: jimmy miles

UCC Start:

GL Code: 40500

Utility Staking #:

Read:

MIU:

UCC End: Special Class:

OLD Meter ID:

NEW

Meter ID:

Read:

Vendor / Description

MIU:

Gallons Flushed:

Qty

Material / Inventory ID

Date Complete: 1/26/2020 8:00 PM

Attachments: 0

Backcharge To:

L-B-S:

PO# / P-Card

Price

Labor / Equipment ID	Job Class	Date	Hours	QT?	Price
700412 - Jimmy Miles II		1/26/2020	2.50	Υ	\$174.60
700099 - Anthony Miller		1/26/2020	2.50	Υ	\$272.81
TX111110 - Utility Truck	UTLTRK	1/26/2020	2.50	N	\$40.00
TX119225 - Utility Truck	UTLTRK	1/26/2020	2.50	Ν	\$40.00

Milestone: Closed

Invoice#: 1128863

Date Invoiced:

2/13/2020

Total Price:

\$527.41

Mgr Rev Req:

BID/Est Cost:

\$0.00 Manager Name:

Billing Notification:

Field Comments:

got and email from Allen about a sewage backup check the main flow sewage everything flowing fine made

customer contact

No Problem Found Customer Responsibility New WO New Asset Void WO/Reason:

District: HC132

WO#: 2143091 **Dept:** 5820 **WO Type:** MW

Resp: CD

Issued: 12/30/2019

Asset ID/Description: /

Activity Code/Description:

CDMWRPR/Repair, Replace, Adjust, Recondition a Water System Asset

Address/Location:

20914 Atascocita Point Dr

Sched:

Additional Address/Location or Task Details:

emergencywater main repair xst-- atascocita shores drfront easement

Req By: dylan

Assigned To: Accounts Receivable

GL Code: 40700

Utility Staking #:

UCC Start: 12/30/2019 4:57 AM

UCC End:

OLD Meter ID: Read:

Special Class:

Qty

NEW

MIU: MIU:

Gallons Flushed:

Date Complete: 12/30/2019 1:00 PM Attachments: 1

Meter ID: Read:

1986421612

Backcharge To:

L-B-S:

1.00

Material / Inventory ID RC7

Vendor / Description REPAIR CLAMP. 12 X 12.5"

PO# / P-Card

Price

\$220.00

(14.00-14.40) A/C

Labor / Equipment ID	Job Class	<u>Date</u>	<u>Hours</u>	OT?	<u>Price</u>
604247 - Joe Clark		12/30/2019	3.00	Υ	\$261.90
605579 - James Croom		12/30/2019	3.00	Υ	\$229.16
700294 - Derrick Johnson		12/30/2019	3.00	Υ	\$242.26
700294 - Derrick Johnson		12/30/2019	5.50	N	\$296.09
605579 - James Croom		12/30/2019	5.50	N	\$280.09
604247 - Joe Clark		12/30/2019	5.50	N	\$320.10
TX116111 - Crew Truck	CRWTRK	12/30/2019	8.50	N	\$340.00
TX507058 - Crew Truck	CRWTRK	12/30/2019	8.50	N	\$340.00
TX404213 - *Excavation Equipment (Hourly)	EXCAVEQ	12/30/2019	8.50	N	\$467.50
BHRIG - Backhoe Rig (inc. Trailer)	BHRIG	12/30/2019	8.50	N	\$510.00
Milestone: Closed	Invoice#: 1128863	Date Invoiced:	2/13/2020	Total Price:	\$3,507.10

Mgr Rev Req: No

BID/Est Cost:

\$0.00 Manager Name:

Billing Notification:

Field Comments:

Called out to location. Excavated and located 12" water main approx 6 1/2 feet deep and 18 ft from back of curb. Leak was caused by rusted bolts on clamp. Removed old clamp and replaced with new one.

No Problem Found Customer Responsibility

New WO

New Asset Void WO/Reason:

District: HC132

WO#: 2145252 Dept: 5820 WO Type: MW

Resp: CD

Issued: 1/2/2020

Asset ID/Description:

Activity Code/Description: CDMWSL/Repair a Water System Service Line

Address/Location:

8423 Atascocita Lake Way

Sched:

Additional Address/Location or Task Details:

Repair long tap line / f/e both sides marked / xst atascocita shores / atascocita

houston /

Req By: dylan ellis

Assigned To: Accounts Receivable

GL Code:

40700

Utility Staking #: 2050247457

UCC Start: 1/2/2020 6:48 AM

UCC End:

L-B-S:

OLD

Meter ID:

Read: MIU: Special Class:

NEW Meter ID: Read:

MIU:

Gallons Flushed:

Date Complete: 1/2/2020 3:30 PM Attachments: 0 Backcharge To:

Material / Inventory ID	Vendor / Description	PO# / P-Card	Qty	<u>Price</u>
BF73	BF. Nut 1 Hays		1.00	\$11.55
TU31	TUBING. Poly 1 300'		40.00	\$15.84
BF46	BF. Curb. CxMN 1 (B43-344) NL		1.00	\$74.80
MB26	METER. Plas. DBL Box/Only		1.00	\$15.04
MW38	GSKT. Rubber Meter Washer 3/4 X 1/8		1.00	\$0.17

Labor / Equipment ID	Job Class	<u>Date</u>	<u>Hours</u>	OT?	<u>Price</u>	
604247 - Joe Clark		1/2/2020	8.00	N	\$465.60	
700305 - Allen Sowell		1/2/2020	8.00	N	\$372.48	
605579 - James Croom		1/2/2020	8.00	N	\$407.40	
TX507058 - Crew Truck	CRWTRK	1/2/2020	8.00	N	\$320.00	
TX116111 - Crew Truck	CRWTRK	1/2/2020	8.00	N	\$320.00	
TX404213 - *Excavation Equipment (Hourly)	EXCAVEQ	1/2/2020	8.00	N	\$440.00	
BHRIG - Backhoe Rig (inc. Trailer)	BHRIG	1/2/2020	8.00	N	\$480.00	

Total Price: Date Invoiced: 2/13/2020 \$2,922.87 Milestone: Closed Invoice#: 1128863

Mgr Rev Req:

BID/Est Cost:

\$0.00 Manager Name:

Billing Notification:

Field Comments:

excavated both side of road to replace 1" service line under road. excavated and located main @ 6 ft deep and 20 ft from back of curb. removed old service line and haysivat. tried to pull old line under road 3 times and it kept breaking and would not pull. so we rebored the road and inserted new 1" service under road, removed old u-branch and installed single 1" curb stop and reset meter and installed new meter box redressed both sides of road. (sod will need to replaced on both sides of the road)

New WO New Asset Void WO/Reason: No Problem Found **Customer Responsibility**

District: HC132

WO#: 2146959 Dept: 5820 WO Type: MW

Resp: CD

Issued: 1/4/2020

Asset ID/Description:

Activity Code/Description:

CDMWSL/Repair a Water System Service Line

Address/Location:

20415 Woodsong Ct

Sched: 1/4/2020

Additional Address/Location or Task Details:

2050476381

tap line is leaking front easement X - Pinehurst shadow ucc' needed DateSched:

Req By: edward

Assigned To: Accounts Receivable

GL Code: 40700

Utility Staking #:

OLD

Meter ID:

Read:

UCC Start:

UCC End:

Special Class:

NEW

Meter ID:

Read:

MIU: MIU:

Gallons Flushed:

Date Complete: 1/21/2020 1:45 PM

Attachments: 0 Backcharge To:

L-B-S:

Part Compieto: #2#2020	The state of the s		L D O.	
Material / Inventory ID	Vendor / Description	PO# / P-Card	Qty	Price
TU31	TUBING. Poly 1 300'	Ę	50.00	\$19.80
MW38	GSKT. Rubber Meter Washer 3/4 X 1/8	2	2.00	\$0.33
BF73	BF. Nut 1 Hays	,	1.00	\$11.55
BF85	BF. U-Branch Assy 3/4 X/2 Balls NL	•	1.00	\$115.50
HL53	HDW. Paint. Spray. Blue	(0.25	\$1.72
SAF89	SAF. Tape. Yellow Caution - Grainger 1000'	2	20.00	\$0.35

Labor / Equipment ID	Job Class	Date	Hours	OT?	Price
605835 - Billy T McCarthy		1/21/2020	6.25	N	\$418.31
700294 - Derrick Johnson		1/21/2020	6.25	N	\$336.47
002860 - Arnoldo Cuevas		1/21/2020	6.25	N	\$440.86
TX116100 - Maintenance Truck	MTRK	1/21/2020	6.25	N	\$200.00
TX116014 - Maintenance Truck	MTRK	1/21/2020	6.25	Ν	\$200.00
TX417066 - Utility Trailer	UTLTLR	1/21/2020	6.25	N	\$62.50
TX404215 - *Excavation Equipment (Hourly)	EXCAVEQ	1/21/2020	6.25	N	\$343.75
TX315029 - Skid Steer Loader	SSLDR	1/21/2020	6.25	N	\$224.25

Milestone: Closed

Invoice#: 1128863

Date Invoiced:

2/13/2020

Total Price:

\$2,375.39

Mgr Rev Req:

BID/Est Cost:

\$0.00 Manager Name:

Billing Notification:

Field Comments:

we dug up the meter box and followed the tubing all the way to the main the main was right under the gas tap and the two house lines replaced the hays nut u branch gaskets and tubing set the meter back and back filled

the area.

No Problem Found Customer Responsibility New WO

New Asset Void WO/Reason:

District: HC132

WO#: 2147685 Dept: 5820 WO Type: MW

Resp: CD

Issued: 1/6/2020

Asset ID/Description:

Activity Code/Description: CDMWSL/Repair a Water System Service Line

Address/Location:

8318 Bunker Bend Dr

Sched:

Additional Address/Location or Task Details:

Non Emergency/Front easementShort tap line leakxst Magnolia Bend Dr/no key

Req By: Dylan Ellis

Assigned To: Accounts Receivable

GL Code:

40700

Utility Staking #:

UCC Start: 1/8/2020 1:15 PM

UCC End:

OLD

2050688871

MIU: Read:

Special Class:

L-B-S:

NEW Meter ID:

Meter ID:

94143509

Read: 1138.34

MIU:

Gallons Flushed: 17,400.00

Date Complete: 1/20/2020 5:30 PM Attachments: 0 Backcharge To: Material / Inventory ID Vendor / Description

PO# / P-Card Qty <u>Price</u> 25.00 \$9.90 TU31 TUBING. Poly 1 300' \$0.33 MW38 GSKT. Rubber Meter Washer 2.00 3/4 X 1/8 BF85 BF. U-Branch Assy 3/4 X/2 1.00 \$115.50 Balls NL BF73 BF. Nut 1 Hays 1.00 \$11.55 \$0.35 SAF89 SAF. Tape. Yellow Caution -20.00 Grainger 1000' 4.00 \$7.04 HL176 LUMBER. Stake. 1 x1 x4'50/Bld

Labor / Equipment ID	Job Class	<u>Date</u>	Hours	OT?	Price
605835 - Billy T McCarthy		1/20/2020	2.00	Ν	\$133.86
700294 - Derrick Johnson		1/20/2020	2.00	N	\$107.67
700460 - Eduardo Quiroga Jr		1/20/2020	2.00	Ν	\$93.12
002860 - Arnoldo Cuevas		1/20/2020	2.00	N	\$141.08
605835 - Billy T McCarthy		1/20/2020	1.00	Υ	\$100.40
700294 - Derrick Johnson		1/20/2020	1.00	Υ	\$80.75
700460 - Eduardo Quiroga Jr		1/20/2020	1.00	Υ	\$69.84
002860 - Arnoldo Cuevas		1/20/2020	1.00	Υ	\$105.81
TX116100 - Maintenance Truck	MTRK	1/20/2020	2.00	N	\$64.00
TX116014 - Maintenance Truck	MTRK	1/20/2020	2.00	N	\$64.00
TX417066 - Utility Trailer	UTLTLR	1/20/2020	2.00	N	\$20.00
TX404215 - *Excavation Equipment (Hourly)	EXCAVEQ	1/20/2020	2.00	N	\$110.00
TX315029 - Skid Steer Loader	SSLDR	1/20/2020	2.00	N	\$71.76
TX116100 - Maintenance Truck	MTRK	1/20/2020	1.00	N	\$32.00
TX116014 - Maintenance Truck	MTRK	1/20/2020	1.00	N	\$32.00
TX417066 - Utility Trailer	UTLTLR	1/20/2020	1.00	N	\$10.00
TX404215 - *Excavation Equipment (Hourly)	EXCAVEQ	1/20/2020	1.00	N	\$55.00

TX315029 - Skid Steer Loader	SSLDR	1/20/2020	1.00	N	\$35.88
Milestone: Closed	Invoice#: 1128863	Date Invoiced:	2/13/2020	Total Price:	\$1,471.84
Mgr Rev Req: No	BID/Est Cost:	\$0.00 Manager Name	:	Billing Notification:	No
	aug up the meter box and nich and gaskets, backfilled			i. replaced the house nut, tu sap	bing u-
No Problem Found Custo	mer Responsibility New \	WO New Asset Void W	/O/Reason:		
		Page 1 of 1			

District: HC132

WO#: 2148590 Dept: 5820 WO Type: MW

Resp: CD

Issued: 1/7/2020

Asset ID/Description:

Activity Code/Description: CDMWSL/Repair a Water System Service Line

Address/Location:

8727 Pines Place Dr

Sched:

Additional Address/Location or Task Details:

NONE EMERGENCY CROSS STREET ATASCOCITA SHORESFRONT

EASEMENT SHORT TAP LINE LEAK

Req By: dylan ellis

Assigned To: Accounts Receivable

GL Code:

40700

Utility Staking #: 2050711512

UCC Start: 1/9/2020 11:15 AM

UCC End:

OLD Meter ID: Read:

MIU:

Special Class:

NEW Meter ID: Read:

MIU:

Gallons Flushed: 22,400.00

Date Complete: 1/9/2020 5:30 PM Attachments: 1 Backcharge To: L-B-S:

Material / Inventory ID **Vendor / Description** PO# / P-Card Qty Price **PCard** 1.00 \$224.19 MDN TS32 T/SADDLE. Nylon 8 X 1 1.00 \$37.40 SADDLE

<u> Labor / Equipment ID</u>	Job Class	<u>Date</u>	<u>Hours</u>	OT?	Price
604247 - Joe Clark		1/9/2020	5.50	N	\$320.10
700305 - Allen Sowell		1/9/2020	5.50	N	\$256.08
605579 - James Croom		1/9/2020	5.50	N	\$280.09
002860 - Arnoldo Cuevas		1/9/2020	5.50	N	\$387.96
TX507058 - Crew Truck	CRWTRK	1/9/2020	5.50	Ν	\$220.00
TX116111 - Crew Truck	CRWTRK	1/9/2020	5.50	Ν	\$220.00
TX404213 - *Excavation Equipment (Hourly)	EXCAVEQ	1/9/2020	5.50	N	\$302.50
BHRIG - Backhoe Rig (inc. Trailer)	BHRIG	1/9/2020	5.50	N	\$330.00

Milestone: Closed

Invoice#: 1128863

2/13/2020 Date Invoiced:

Total Price:

\$2,578.32

Mgr Rev Req: Field Comments:

\$0.00 Manager Name: BID/Est Cost: Excavated down to 5" water main to repair water. Leak was on main @ tap. Had to remove corp and clamp line

Billing Notification: No

and make new tap. Water had to be turned off to make repairs.

No Problem Found Customer Responsibility New WO

New Asset Void WO/Reason:

District: HC132

WO#: 2151639 Dept: 5820 WO Type: MVV

Resp: CD

Issued: 1/10/2020

Asset ID/Description:

Activity Code/Description: CDMWSL/Repair a Water System Service Line

Address/Location:

7702 Pinehurst Shadow Dr

Sched:

Additional Address/Location or Task Details:

non emergencyf/e short tap line leakxstreet tamarron dr

Reg By: Dylan Ellis

Assigned To: Accounts Receivable

GL Code: 40700

Utility Staking #:

2051057116

UCC Start: 1/14/2020 3:00 PM

UCC End:

Meter ID:

Qtv

OLD

Read:

MIU:

Special Class: Gallons Flushed: 3,900.00

NEW

Meter ID:

Read:

MIU:

L-B-S:

Material / Inventory ID

Date Complete: 1/17/2020 4:00 PM

Attachments: 0 Backcharge To:

PO# / P-Card

Price

BF74

Vendor / Description BF. Nut 3/4 Hays

1.00

\$9.57

Labor / Equipment ID	Job Class	<u>Date</u>	<u>Hours</u>	OT?	<u>Price</u>
604247 - Joe Clark		1/17/2020	8.50	N	\$494.70
700305 - Allen Sowell		1/17/2020	8.50	N	\$395.76
605579 - James Croom		1/17/2020	8.50	N	\$432.86
TX507058 - Crew Truck	CRWTRK	1/17/2020	8.50	Ν	\$340.00
TX116111 - Crew Truck	CRWTRK	1/17/2020	8.50	N	\$340.00
TX404213 - *Excavation Equipment (Hourly)	EXCAVEQ	1/17/2020	8.50	N	\$467.50
BHRIG - Backhoe Rig (inc. Trailer)	BHRIG	1/17/2020	8.50	N	\$510.00

Milestone: Closed

Invoice#: 1128863

Date Invoiced:

2/13/2020

Total Price:

\$2,990.39

Mgr Rev Req:

BID/Est Cost:

\$0.00 Manager Name:

Billing Notification:

Field Comments: Excavated and located leak @ the main on the tsp. Gasket in hays nut was cut, so we had to replace hays nuts, Reinstalled tap and redressed area. Main water line was 5ft deep and 15ft from back of curb yard will

need sod.

No Problem Found Customer Responsibility

New WO

New Asset Void WO/Reason:

District: HC132

WO#: 2168760 Dept: 5820 WO Type: MW

Resp: CD

Issued: 1/31/2020

Asset ID/Description: /

Activity Code/Description: CDLANDSCAP/Repair Damaged Area (Landscaping, Sand / SOD, Concrete)

Address/Location:

7702 Pinehurst Shadow Dr

Sched: 1/31/2020

Additional Address/Location or Task Details:

leveled area and laid sod DateSched: 01/31/20

Req By: larry

GL Code: 40700

Assigned To: Accounts Receivable

Utility Staking #:

MISC. Sod

UCC Start:

UCC End:

OLD

Meter ID:

Read:

MIU:

Special Class:

NEW Meter ID:

Read:

MIU:

Gallons Flushed:

Date Complete: 1/30/2020 4:00 PM

Attachments: 0

Backcharge To:

L-B-S:

Price

Material / Inventory ID MS89

Vendor / Description

PO# / P-Card

Qty 110.00

\$242.00

Labor / Equipment ID	Job Class	Date	Hours	OT?	Price
606154 - Larry Lytton III		1/27/2020	3.00	N	\$174.60
700448 - Fernando Pena		1/27/2020	3.00	N	\$139.68
700305 - Allen Sowell		1/27/2020	3.00	N	\$139.68
700460 - Eduardo Quiroga Jr		1/27/2020	3.00	N	\$139.68
606154 - Larry Lytton III		1/30/2020	3.00	N	\$174.60
700448 - Fernando Pena		1/30/2020	3.00	N	\$139.68
700305 - Allen Sowell		1/30/2020	3.00	N	\$139.68
700460 - Eduardo Quiroga Jr		1/30/2020	3.00	N	\$139.68
TX116100 - Maintenance Truck	MTRK	1/27/2020	3.00	N	\$96.00
TX116111 - Crew Truck	CRWTRK	1/27/2020	3.00	N	\$120.00
BHRIG - Backhoe Rig (inc. Trailer)	BHRIG	1/27/2020	3.00	N	\$180.00
TX116100 - Maintenance Truck	MTRK	1/30/2020	3.00	N	\$96.00
TX116111 - Crew Truck	CRWTRK	1/30/2020	3.00	Ν	\$120.00

BHRIG - Backhoe Rig (inc. Trailer)	BHRIG	1/30/2020	3.00	N	\$180.00
Milestone: Closed	Invoice#: 1128863	Date Invoiced:	2/13/2020	Total Price:	\$2,221.28
Mgr Rev Req: No	BID/Est Cost: \$0.0	00 Manager Name:		Billing Notification:	No ·
Field Comments: Level	led area that was dug up, laid g	grass, took pictures,	cleaned work are	ea, filled out paper work.	
					}
No Problem Found Custom	ner Responsibility New WO	New Asset Void W	O/Reason:		
		Page 1 of 1			

District: HC132

WO#: 2151600 Dept: 5820 WO Type: MW

Resp: CD

PO# / P-Card

Issued: 1/10/2020

Asset ID/Description:

Activity Code/Description:

CDMWSL/Repair a Water System Service Line

Address/Location:

7503 Kings River Dr

Sched:

Additional Address/Location or Task Details:

non emergencyf/e water short tap line leakxstreet kings crown

Reg By: Dylan Ellis

Assigned To: Accounts Receivable

40700 GL Code:

Utility Staking #:

2051056689

UCC Start: 1/14/2020 2:30 PM

UCC End:

OLD

Meter ID:

Read:

MIU:

Special Class:

NEW Meter ID:

Material / Inventory ID

Read:

Vendor / Description

MIU:

Gallons Flushed:

Qty

Date Complete: 1/17/2020 2:30 PM

Attachments: 0

Backcharge To:

L-B-S:

Price

Labor / Equipment ID	<u>Job Class</u>	<u>Date</u>	Hours	<u>07?</u>	Price
605835 - Billy T McCarthy		1/17/2020	7.00	N	\$468.51
700294 - Derrick Johnson		1/17/2020	7.00	N	\$376.84
700460 - Eduardo Quiroga Jr		1/17/2020	7.00	N	\$325.92
TX116100 - Maintenance Truck	MTRK	1/17/2020	7.00	N	\$224.00
TX116014 - Maintenance Truck	MTRK	1/17/2020	7.00	N	\$224.00
TX417066 - Utility Trailer	UTLTLR	1/17/2020	7.00	N	\$70.00
TX404215 - *Excavation Equipment (Hourly)	EXCAVEQ	1/17/2020	7.00	N	\$385.00

Milestone: Closed

Invoice#: 1128863

Date Invoiced:

2/13/2020

Total Price:

\$2,074.27

Mgr Rev Req:

BID/Est Cost:

\$0.00 Manager Name:

Billing Notification:

Field Comments:

We exposed the line and it was no leak on the service line, but the main line that was feeding the service lines was leaking on the valve. The valve was pushing out, so we took the 2" valve off of the T and rejumped it on

hot, stopeed the leak and attached it back to the T. No material used.

No Problem Found Customer Responsibility New WO

New Asset Void WO/Reason:

District: HC132

WO#: 2168761 Dept: 5820 WO Type: MW

Resp: CD

Issued: 1/31/2020

Asset ID/Description: /

Activity Code/Description: CDLANDSCAP/Repair Damaged Area (Landscaping, Sand / SOD, Concrete)

Address/Location:

7503 Kings River Ct

Sched: 1/31/2020

Additional Address/Location or Task Details:

MISC. Sod

leveled area and laid sod DateSched: 01/31/20

Req By: larry

Assigned To: Accounts Receivable

GL Code: 40700

Utility Staking #:

UCC Start:

UCC End:

OLD

Meter ID:

Read:

MIU:

Special Class:

NEW

Meter ID:

Read:

Gallons Flushed:

Date Complete: 1/30/2020 9:30 AM

Attachments: 0

MIU: Backcharge To:

L-B-S: 14-1-5 Qty

Price

Material / Inventory ID MS89

Vendor / Description

PO# / P-Card 37.00

\$81.40

Labor / Equipment ID	Job Class	<u>Date</u>	<u> Hours</u>	OT?	<u>Price</u>
606154 - Larry Lytton III		1/27/2020	2.00	N	\$116.40
700448 - Fernando Pena		1/27/2020	2.00	N	\$93.12
700305 - Allen Sowell		1/27/2020	2.00	N	\$93.12
700460 - Eduardo Quiroga Jr		1/27/2020	2.00	Ν	\$93.12
606154 - Larry Lytton III		1/30/2020	2.00	N	\$116.40
700448 - Fernando Pena		1/30/2020	2.00	N	\$93.12
700305 - Allen Sowell		1/30/2020	2.00	N	\$93.12
700460 - Eduardo Quiroga Jr		1/30/2020	2.00	Ν	\$93.12
TX116100 - Maintenance Truck	MTRK	1/27/2020	2.00	N	\$64.00
TX116111 - Crew Truck	CRWTRK	1/27/2020	2.00	N	\$80.00
BHRIG - Backhoe Rig (inc. Trailer)	BHRIG	1/27/2020	2.00	N	\$120.00
TX116100 - Maintenance Truck	MTRK	1/30/2020	2.00	N	\$64.00
TX116111 - Crew Truck	CRWTRK	1/30/2020	2.00	N	\$80.00

BHRIG - Backhoe Rig (in Trailer)	c. BHRIG	1/30/2020	2.00	N	\$120.00
Milestone: Closed	Invoice#: 1128863	Date Invoiced:	2/13/2020	Total Price:	\$1,400.92
Mgr Rev Req: No	BID/Est Cost:	\$0.00 Manager Name:		Billing Notification:	No
Field Comments: Le	veled area that was dug up,	laid grass, took pictures	cleaned work a	rea, filled out paper work.	
No Problem Found Cust	tomer Responsibility New V	VO New Asset Void W Page 1 of 1	/O/Reason:		

District: HC132

WO#: 2154658 Dept: 5827 WO Type: WP

Resp: OPS

Issued: 1/15/2020

Activity Code/Description:

Asset ID/Description: HC132-WP1/Harris County MUD # 132 - Water Plant # 1

ENVWPIR/TCEQ Water Plant Inspection Report

Address/Location:

8503 Rebawood Dr

Sched:

40500

Additional Address/Location or Task Details:

Material / Inventory ID

TCEQ inspection

Req By: david olivares

Assigned To: Accounts Receivable

Utility Staking #:

UCC Start:

GL Code: UCC End:

OLD

Read:

MIU:

Special Class:

Qty

Meter ID: NEW

Read:

Vendor / Description

MIU:

Gallons Flushed:

Meter ID:

Date Complete: 1/15/2020 11:00 AM Attachments: 0

Backcharge To:

L-B-S:

PO# / P-Card

Price

Labor / Equipment ID	Job Class	Date	Hours	OT?	Price
600120 - David Olivares		1/15/2020	2.50	N	\$218.25
605553 - Laura L Zito		1/15/2020	2.50	N	\$251.57
TX118192 - Utility Truck	UTLTRK	1/15/2020	2.50	N	\$40.00

Milestone: Closed

Invoice#: 1128863

Date Invoiced:

2/13/2020

Total Price:

\$509.82

Mgr Rev Req:

BID/Est Cost:

\$0.00 Manager Name:

Billing Notification:

No

Field Comments:

performed toeq inspection for wp facilities & distribution

No Problem Found Customer Responsibility

New WO

New Asset Void WO/Reason:

District: HC132

WO#: 2150666 Dept: 5725 WO Type: WP

Resp: MTX

Issued: 1/9/2020

Asset ID/Description: HC132-WP2/Harris County MUD # 132 - Water Plant # 2 Activity Code/Description:

MTXWPREP/General Repair of a Water Plant Asset

Address/Location:

19441 W Lake Houston Pkwy

Sched:

Additional Address/Location or Task Details:

Check lights and security alarm - Call Ryan-

40800

Req By: Ryan

Assigned To: Accounts Receivable

GL Code: UCC End:

Utility Staking #:

UCC Start:

Special Class:

Planned Maintenance

OLD Meter ID: Read:

MIU:

NEW Meter ID: Read:

MIU:

Gallons Flushed:

Attachments: 1 Date Complete: 1/10/2020 12:00 AM

Backcharge To:

L-B-S:

Material / Inven	tory ID Vendor / Description	PO# / P-Card	Qty	Price
ES379	ELEC. Relay. Furnas Overlay 3P		1.00	\$80.26
PCard	Walmart		1.00	\$18.67

Labor / Equipment ID	Job Class	<u>Date</u>	<u>Hours</u>	OT?	<u>Price</u>
604876 - Kyle Nepveux		1/10/2020	4.00	N	\$285.18
604055 - James E McCowan Jr	TECH	1/10/2020	2.00	N	\$166.16
605791 - Nathan Sykes	TECH	1/10/2020	2.00	N	\$97.78
TX115032 - Electrical Truck	ELECTRK	1/10/2020	2.00	N	\$64.00
TX112140 - Electrical Truck	ELECTRK	1/10/2020	4.00	N	\$128.00

Invoice#: 1128863 Date Invoiced: Milestone: Closed

2/13/2020

Total Price:

\$840.04

Mgr Rev Req:

BID/Est Cost:

\$0.00 Manager Name:

Billing Notification:

No

Field Comments:

Got parts list to fix lights in BP room. Found wireless door sensor for security alarm not working. Replaced battery but still doesnt work. Will have to replace sensors. Came out and replaced bad sensor. Reprogrammed unit all ok at this time Estimate sent to repair lights, will open new work order if approves

No Problem Found Customer Responsibility New WO New Asset Void WO/Reason:

YOUR WATER METER HAS BEEN UPGRADED!

Dear Westcreek Village Resident,

As part of our ongoing efforts to improve services to our customers and promote water conservation, your water meter has been replaced with an Automatic Meter Reading (AMR) meter.

Your water service was temporarily interrupted while the meter was replaced. Your water service should be operating normally at this time. There is nothing that you need to do.

Additional information on utilizing the new capabilities will be provided once all water meters in Westcreek Village have been upgraded.

For additional information on the AMR program, access our website: www.hcmud264.org. For specific questions about your water account, contact INFRAMARK at 281-579-4500.

Thank you for your patience and understanding as we implement new technology that will aid in water conservation.

Regards,

Harris County MUD 264



Tim Stine

From:

HCMUD 132 online form <no-reply@formcrafts.com>

Sent:

Monday, February 10, 2020 9:40 AM

To:

timstine@earthlink.net

Subject:

HCMUD 132 - You have a new form submission

A new form was submitted from https://www.hcmud132.com/

Name

M.L. Stephan

Your

7mikestephan@gmail.com

Email

Address 20411 Tamarron Drive, Humble, 77346

Comments

We are without water for the third time in as many weeks. We are unable to bathe, launder clothes, clean, cook or use toilets. When the water begins flowing we will again waste hours flushing lines of the contamination created by M.U.D. 132's erratic operation of our water system. This level of service is totally unacceptable and without precedent during our 19 year

residence.

submit

submit

Tim Stine

From:

Sent:

To: Subject: Todd Burrer <todd.burrer@inframark.com>

Monday, February 10, 2020 3:13 PM

timstine@earthlink.net

Watch Our Latest Video of How We Prove Accountability is Key Down in Texas.



Responsibility, Accountability and Reliability.

According to Interstate MUD's Rick Ellis, Inframark is the "pinnacle in the industry." Find out why and much more by clicking on the button below.

WATCH NOW



WATER INFRASTRUCTURE OPERATIONS

From delivering clean, quality drinking water to safely treating wastewater in compliance with stringent environmental regulations, our partners rely on us to get the water right.



f 🛩 in

Ready to Feel the Impact of Pure Partnership?

Our proven service model is tailored to our clients' unique systems, cultures and resources.

LET'S TALK

2002 W Grand Pkwy N #100, Katy, Texas 77449 https://go.inframark.com/unsubscribe/u/678163/84805b96883180596b9f5d3527f6df2debf78c842adde0a410cba91059

Tim Stine

From:

HCMUD 132 online form <no-reply@formcrafts.com>

Sent:

Monday, February 10, 2020 4:40 PM

To:

timstine@earthlink.net

Subject:

HCMUD 132 - You have a new form submission

A new form was submitted from https://www.hcmud132.com/contact/index.php

Name

M.L. Stephan

Your

7mikestephan@gmail.com

Email

Address

20411 Tamarron Drive, Humble 77346

Comments

Following up on my note to you earlier today. As of 4:00 p.m. we are now without water for over 6.5 hours. Have contacted Inframark two times, at 12:40 p.m. and 3:42 p.m. At 12:40 p.m. I asked why residents were not notified in advance of the outage. I was told that with an emergency or unforeseen outage Inframark couldn't notify customers. Since Inframark's subcontractor has been working in the area (7500 block of Kings River Drive) for several weeks, it didn't seem likely that the outage would be unforseen. I requested a return call from a supervisor asking why residents were not notified. As of 3:30 p.m. I of course had received no response and so walked to the work site and confirmed with the subconractor that Inframark had been aware at the end of last week that the work requiring a shutoff would occur today. When I called Inframark back at 3:42 p.m. after a long period on hold I was told that the work had actually been carried over from Friday (no notice then either) and that they didn't think the water would be out more than an hour or two. That means of course that an hour or two without water and no advance notice is OK with Inframark. It's my belief that Inframark's exclusive status has created in them an attitude of indifference to the needs of the rate payer. Request that the board begin exercising close oversight of Inframark's maintenance operations to include advance notice to the board of planned outages and real time notice of unplanned outages. Since Inframark finds it unimportant, request that the board assume responsibility for notifying rate payers in advance of planned outages and in the case of unplanned outages provide updates on the status and scheduled completion time of repairs. Thank you in advance for your attention to this issue. FYI - water service resumed at 4:15 p.m. We now begin the process of flushing contaminated water.....again.

submit

submit



283 Lockhaven Drive Suite 208 Houston, TX 77073 281-209-2100

February 13, 2020

Harris County MUD 132 Mr. Tim Stine President of the Board of Directors

Ref: HC MUD 132/151 Interconnect Construction

Thank you for your email and opportunity to address your concerns. We apologize for the frustration regarding the water outage from the construction of the interconnect. There was some miscommunication between the contractor, DL Elliott and our company. Our operations department was under the impression that the contractor was notifying the customers. The field technicians did notify Inframark dispatch when the water was turned off and turned back on so that they would be able to answer customer questions.

Inframark strives to offer great customer service in and out of the field and unfortunately, the customers were not properly notified prior to the construction.

We are aware of the frustrations that Mr. Stephan experienced when calling into our call center. The employees involved will be disciplined and retrained. We are taking this event very seriously and will be using it as a training opportunity to better educate our employees, so that we may better serve the customers in the district.

Our sincerest apologies to the Board and residents that were inconvenienced,

Operations Manager

Senior Account Manager

Allen Jenkins



ENGINEER'S REPORT

Date:

February 20, 2020

To:

Harris County MUD No. 132 Board of Directors

From:

Nicholas N. Bailey, P.E.

BGE, Inc.

6. Approve Engineer's Report:

a. Annual Tank Evaluations: Update

Tank	Next	Age/Last	Comments
	Evaluation	Recoat	
WP2 welded GST	Mar-200 25	2011/2012	2019: Interior and exterior inspected. Consider full rehab in +/- 3 years.
WP1 HPT1	Aug-20	1997/2018	2019: Exterior and interior. Good overall condition.
WP1 HPT3	Aug-20	2010/2018	2019: Exterior and interior. Good overall condition.
WP1 bolted GST	Aug-20	1996/2018	2019: Exterior and interior. Good overall condition.
WP2 HPT1	Sep-20	2014/2014	2019: Overall fair exterior condition with mild corrosion along the edges of saddles, piping and flanges. Exterior inspection only.
WP1 HPT2	Sep-20	1998/2010	2019: Exterior only. Good overall condition.
WP2 bolted GST	Sep-20	1994/Unknown	2019: Overall fair exterior condition with mild corrosion present. Exterior inspection only.
WP1 welded GST	Sep-20	2010/2010	2019: Exterior only. Fair overall condition.
WP2 HPT2	TBD	2019	Installed in October 2019

The Capital Improvements Plan provided to the board last year (March 2019, copy attached) included an item in FYE 2021 for replacement of the WP1 bolted GST. However, our tank evaluation last August found it to be in good condition. As a result, we do not recommend replacing the tank now, and we will push this item into a future year in the CIP.

b. Capital Improvement Projects:

A schedule for the current projects is attached. The Capital Improvements Plan prepared last year shows rehabilitation of Lift Station Nos. 2 and 3 as projects in FYE2020 and FYE2021. We propose to combine both into one project and to provide a proposal for these services for approval at next month's meeting.

Engineer's Report Harris County MUD No. 132 February 20, 2020 Page 2 of 4

i. Water Plant No. 2 West Discharge Line: ACTION ITEM

Construction is complete and all punchlist items from the final inspection have been taken care of. We are presenting and recommending payment of Pay Estimate No. 3 & Final in the amount of \$26,151.90 to Android Construction Services (copy attached).

As discussed previously, plan approval from the City of Houston on this project was contingent upon dedication of water line easements and release of existing 14' UE/AEs on the adjacent Rowland/Ballard tract, along with a replat of that tract to show the new easements. Landpoint reached the replat recordation stage at the City of Houston but was then told that they would not allow recordation of the replat due to a portion of the MUD's water plant site being "landlocked" as a result. We have discussed this issue with the City, to no avail. Our proposed solution is to file a replat on the MUD's water plant tract, to include the SW and SE parcels that were added after the original site was platted. We are presenting and recommending payment of our proposal for this work (copy attached).

ii. Water Plant No. 2 HPT Addition: Update

The contractor has completed all work except for installing the new fence and gate, which they are currently working on. We do not have a pay estimate to present this month.

iii. Waterline Replacement, Phase I: Update

The Notice to Proceed was issued on January 6, and the contractor (McKinney Construction) continues work on the project. They have placed the door hangers at all houses being affected (332 total), and they will place them again on specific streets as they move through the construction phasing plan. We do not have a pay estimate to present this month.

iv. Waterline Replacement, Phase II: ACTION ITEM

As discussed at last month's meeting, we have prepared a proposal for our engineering and surveying services for Phase II of the waterline replacement project. Phase II will include replacement of the waterlines in the Pinehurst of Atascocita Sect 2, Atascocita Villas Sect 1, and Club Point at Pinhurst of Atascocita Sect 3 platted subdivision sections. We are presenting and recommending approval of our proposal for this work (copy attached).

Engineer's Report Harris County MUD No. 132 February 20, 2020 Page 3 of 4

v. Interconnects with HCMUD 151: Update

A Notice to Proceed was issued to the contractor (D.L. Elliott Enterprises, Inc.) on February 3, and they are proceeding with work. We do not have a pay estimate to present this month.

c. Golf Course Drainage: ACTION ITEM

At last month's meeting, Stuckey's proposals for additional vegetation removal along and below the headwall structure on Atascosita Shores (\$4,642.18) and existing inlet repair and new area inlets along Pinehurst Hole Nos. 2 and 3, behind Rebawood Drive (\$6,843.65) were approved. Stuckey has now completed the work along and below the headwall, along with the remainder of the previously approved work at the two 66" pipes. They have not been able to mobilize yet at the Pinehurst Hole Nos. 2 and 3 location due to wet conditions, but the area has been flagged for utility locations. We are presenting and recommending payment of an invoice from Stuckey's in the amount of \$48,000 (copy attached) for work related to the area of the two 66" pipes.

I've compiled the following list of areas of potential drainage improvements:

- 1. Pinehurst Hole Nos. 2 and 3 (behind Rebawood) Small inlets and pipes to facilitate drainage in wet spots (approved proposal from Stuckey for this work).
- 2. Shore Hole No. 2 Lengthen swale, possibly replace inlet.
- 3. Intersection of 12th Fairway Ln. and 17th Green Dr. two 48" storm sewer pipes connect to a 60" pipe.
- 4. Pine Cup Circle Evaluate existing capacity of storm sewer system.
- 5. Spoonwood Drive Evaluate existing capacity of storm sewer system.
- 6. Shore Hole Nos. 4 and 5 Drainage behind homes on Kings Crown Ct.

d. Atascocita Joint Operations Board: Update

The board met on Tuesday. The contractor for the rehabilitation of the two non-potable hydropneumatic tanks at the WWTP continues work on the project.

- e. Development Plan Reviews: No Updates
- f. Review and Authorize Capacity Commitments: No Updates

Engineer's Report Harris County MUD No. 132 February 20, 2020 Page 4 of 4

7. Consider FM 1960 Widening issues, including payment for easements and agreements with TxDOT: **ACTION ITEM**

We have provided Kathleen with a copy of the Standard Utility Agreement from TxDOT and review and recommendation of board approval.

ROW Management continues discussions and negotiations with the property owners to obtain the water line and sanitary sewer easements. We anticipate there being a total of 26 easements. Water line and sanitary sewer easements have now been executed with Metro Church of Houston, and the board should issue payment in the amount of \$23,310.

We do not have an invoice from ROW Management this month.

ACTION ITEMS:

- 1. Approve Pay Estimate No. 3 & Final to Android Construction Services. For Water Plant No. 2 West Discharge Line.
- 2. Approve BGE proposal for replat of Water Plant No. 2 tract.
- 3. Approve BGE proposal for Waterline Replacement Phase II engineering and surveying services.
- 4. Approve Invoice from Stuckey's in the amount of \$48,000.
- 5. Issue check to Metro Church of Houston in the amount of \$23,310 for acquisition of water line easement and sanitary sewer easement.



January 22, 2020

Harris County MUD No. 132 c/o Myrtle Cruz Inc 3401 Louisiana Street, Suite 400 Houston, Texas 77002

Attention: Karrie Kay

Re:

Pay Estimate No. 3-Final Harris County MUD 132

Water Plant No. 2 West Discharge Line

BGE Job No. 4860-00

Dear Ms. Kay:

Enclosed herewith is Pay Estimate No. 3-Final from Android Construction Services, LLC for work performed on the referenced project for the period indicated. I have reviewed the quantities completed and submitted for payment, and recommend that this estimate be processed for payment. The enclosed estimate is for your further handling and processing.

Should you have any questions regarding this pay estimate, please contact me at 281-558-8700.

Sincerely,

Gary L. Goessler, PE

Project Manager, Construction Management

TBPE Registration No. F-1046

ce:

Joe Gordin – Android Construction Services, LLC Kathleen Ellison – Norton Rose Fulbright US LLP Brenda Presser – Norton Rose Fulbright US LLP

Nick Bailey, PE – BGE Kyle Adams, PE – BGE Owner:

Harris County MUD No. 132

c/o Myrtle Cruz inc

3401 Louisiana Street, Suite 400

Houston, Texas 77002

Attention:

Karrie Kay

Pay Estimate No.

3-Final

Original Contract Amount: \$ 194,780.00

Adjustments \$ (8,141.00)

Current Contract Amount: \$ 186,639.00

Completed to Date: \$ 186,639,00

Retainage 0% \$

Balance: \$ 186,639.00

Less Previous Payments: \$ 160,487.10

Current Payment Due: \$ 26,151.90

Recommended for Approval:

Gary L. Goessler, PE

Project Manager, Construction Management

1/23/20

TBPE Registration No. F-1046

Contractor:

Android Construction Services, LLC

16195 South Hwy 288B Angleton, Texas 77515

Attention:

Joe Gordin

BGE Job No.

4860-00

Estimate Period:

10/26/19 - 11/30/19

Contract Date:

July 23, 2019

Notice to Proceed:

August 19, 2019

Contract Time:

100 Calendar Days

Time Charged:

. .

103 Calendar Days

Approved Extensions:

0 Calendar Days

Time Remaining:

-3 Calendar Days

Acknowledged for Android Construction Services, LLC:

Title

1-23-2

Harris County MUD No. 132 Water Plant No. 2 West Discharge Line BGE Job No. 4860-00 Pay Estimate No. 3-Final

	Pay Estimate No. 3-Final						1			Ī	
ltem	Description	Contract Quantity	Unit	 Unit Price	 Amount	Completed This Period	Amount his Period	Previous Period	Previous Amount	Total Completed	Total
<u>UNIT</u>	A: BASE BID ITEMS										
1.	Mobilization; Demobilization, Bonds; Insurance	1.00	LS	\$ 6,000.00	\$ 6,000.00	0.17	\$ 1,000.00	0.83 \$	5,000.00	1.00 \$	6,000.00
	Furnish and install 12-inch PVC Class 235, DR-18, AWWA C-900, including all fittings, valves and appurtenances in Open Cut, with standard bedding and backfill in accordance with the plans and specifications. Complete in Place.	1430.00	LF	\$ 59.00	\$ 84,370.00	0.00	\$ -	1255.00 \$	74,045.00	1,255.00 \$	74,045.00
	Furnish and install 12-inch PVC Class 235, DR-14, AWWA C-900, including all fittings, valves and appurtenances in Open Cut, with standard bedding and backfill in accordance with the plans and specifications. Complete in Place.	69.00	LF	\$ 64.00	\$ 4,416.00	0.00	\$ -	12.00 \$	768.00	12.00 \$	768.00
4.	Furnish and install 12-inch PVC Class 235, DR-18, AWWA C-900, including all fittings and appurtenances in by trenchless construction in accordance with the plans and specifications. Complete in Place.		LF	\$ 65.00	\$ 19,825.00	0.00	\$	530.00 \$	34,450.00	530.00 \$	34,450.00
5.	Furnish and install 12-inch PVC Class 235, DR-14, AWWA C-900, including all fittings and appurtenances in by trenchless construction in accordance with the plans and specifications. Complete in Place.		LF	\$ 65.00	\$ 2,600.00	0.00	\$ -	60.00 \$	\$ 3,900.00	60.00 \$	3,900.00
6.	Furnish and install service manhole, including air-vacuum valve assembly and bollards in accordance with the plans and specifications. Complete in Place.	2.00	EA	\$ 7,000.00	\$ 14,000.00	0.00	\$ -	2,00 :	\$ 14,000.00	2.00 \$	14,000.00

Harris County MUD No. 132 Water Plant No. 2 West Discharge Line BGE Job No. 4860-00

Pay Estimate No. 3-Final

Item	Description	Contract Quantity	Unit	Unit Price	Amount	Completed This Period	Amount is Period	Previous Period	Previous Amount	Total Completed	Total
7.	Furnish and install 12-inch by 12-inch tapping sleeve and valve with box in accordance with the plans and specifications. Complete in Place.		EA	\$ 5,000.00	\$ 20,000.00	0.00		4.00 \$		4.00 \$	20,000.00
3.	Furnish and install 12-inch wet connection in accordance with the plans and specifications. Complete in Place.	4.00	EΑ	\$ 1,200.00	\$ 4,800.00	0.00	\$ -	5.00 \$	6,000.00	5.00 \$	6,000.00
9.	Furnish and install 12" gate valve with box in accordance with the plans and specifications. Complete in Place.	2.00	EA	\$ 3,200.00	\$ 6,400.00	0.00	\$ ~	2.00 \$	6,400.00	2.00 \$	6,400.00
10.	Cut and plug 6-inch line. Complete in Place.	1.00	EΑ	\$ 400.00	\$ 400.00	1.00	\$ 400.00	0.00 \$	· -	1.00 \$	400.00
11.	Furnish and install trench safety system for water line construction in accordance with the plans and specifications. Complete in Place.	1.00	LS	\$ 1,500.00	\$ 1,500.00	1,00	\$ 1,500.00	0.00 \$		1.00 \$	1,500.00
12.	Furnish and install all materials and labor required for removal and replacement of 5" - 7" thick (see plans) concrete pavement in accordance with the plans and specifications. Complete in Place.	229.00	SY	\$ 22.00	\$ 5,038.00	96.00	\$ 2,112.00	0.00 \$	-	96.00 \$	2,112.00
13.	Furnish all materials and labor required for removal and replacement of concrete curb in accordance with the plans and specifications. Complete in Place.	105.00	LF	\$ 3.00	\$ 315.00	44.00	\$ 132.00	0.00 \$	-	44.00 \$	132.00

Harris County MUD No. 132 Water Plant No. 2 West Discharge Line BGE Job No. 4860-00 Pay Estimate No. 3-Final

	Pay Estimate No. 3-Final								1]	1
Item	Description	Contract Quantity	Unit	Unit Price	سيوسد	Amount	Completed This Period	-	rmount s Period	Previous Period	Previous Amount	Total Completed	Total
14.	Furnish all materials and labor required for removal and replacement of gravel road in accordance with the plans and specifications. Complete in Place.	36.00	SY	\$ 21.00	\$	756.00	0.00	\$	-	36.00 \$	\$ 756.00	36.00 \$	756.00
15.	Furnish all materials and labor required for removal and replacement of 4-foot sidewalk in accordance with the plans and specifications. Complete in Place.	12.00	LF	\$ 20.00	\$	240.00	0.00	\$	ī	0.00 s	5 -	0.00	-
16.	Furnish all materials and labor required for removal and replacement of Type "A" storm inlet in accordance with the plans and specifications. Complete in Place.	1.00	EA	\$ 1,000.00	\$	1,000.00	0.00	\$	-	0.00 :	\$ -	0.00	
17.	Furnish all materials and labor required for removal and replacement of 18" RCP in accordance with the plans and specifications. Complete in Place.	16.00	LF	\$ 50.00	\$	800.00	0.00	\$	•	0.00	\$	0.00	\$ -
18.	Furnish all materials and labor required to remove and salvage fire hydrant, and install a new fire hydrant in accordance with the plans and specifications. Complete in Place.	1.00	EA	\$ 100.00	\$	100.00	1.00	\$	100.00	0.00	\$ -	1.00	\$ 100.00
19.	Furnish all materials and labor required to remove and replace wood fence. Complete in Place.	20.00	LF	\$ 20.00	\$	400.00	0.00	\$	~	0.00	\$ -	0.00	\$ -
20.	Provide storm water pollution prevention measures in accordance with the plans and specifications. Complete in Place.	1.00	LS	\$ 3,000.00	\$	3,000.00	0.00	\$	-	1.00	\$ 3,000.00	1.00	\$ 3,000.00

Harris County MUD No. 132 Water Plant No. 2 West Discharge Line BGE Job No. 4860-00 Pay Estimate No. 3-Final

	Pay Estimate No. 3-Final						l			ļ		- 1
Item	Description	Contract Quantity	Unit		Unit Price	Amount	Completed This Period	Amount his Perlod	Previous Period	Previous Amount	Total Completed	Total
21.	Furnish and install 12" gate valve with box on Existing 12" water line in accordance with the plans and specifications. Complete in Place.	1.00	EΑ	\$	2,500.00	\$ 2,500.00	. 0.00	\$ -	1.00 \$	2,500.00	1.00 \$	2,500.00
22.	Spoil material disposal.	200.00	CY	\$	12.50	\$ 2,500.00	200.00	\$ 2,500.00	0.00 \$	i -	200.00 \$	2,500.00
	Unit A: Base Bid Items - Subtotal					\$ 180,960.00		\$ 7,744.00	\$	170,819.00	\$	178,563.00
UNI	T B: SUPPLEMENTAL BID ITEMS											
1.	"Extra" as directed, Excavation and Backfill for Structures, Complete In Place (\$5.00 per CY minimum)	50.00	CY	\$	5.00	\$ 250.00	0.00	\$ -	0.00 \$	-	0.00 \$	-
2.	"Extra" as directed, 12-inch PVC, Class 235, DR-18 (all depths), Complete in Place (\$25.00 per LF minimum)	100.00	LF	\$	29.00	\$ 2,900.00	0.00	\$ -	0.00 \$	-	0.00 \$	
3.	"Extra" as directed, 12-inch PVC, Class 235, DR-14 (all depths), Complete in Place (\$30.00 per LF minimum)	30.00	LF	\$	34.00	\$ 1,020.00	0.00	\$ -	0.00	-	0.00 \$	-
4.	"Extra" as directed, Excavation, Trenching, and Backfill for Utilities, Complete In Place (\$5.00 per CY minimum)	50.00	CY	\$	5.00	\$ 250.00	0.00	\$ -	0.00	-	0.00 \$	-
5.	"Extra" as directed, Reinforcing Steel, Complete in Place (\$1,000 per TON minimum		4OT	۷ \$	1,000.00	\$ 1,000.00	0.00	\$ -	0.00	\$ -	0.00 \$	~
6.	"Extra" as directed, Cast-in-Place Concrete, Complete in Place (\$200 per CY minimum)	10.00	CY	\$	200.00	\$ 2,000.00	0.00	\$ ű	10.00	\$ 2,000.00	10.00 \$	2,000.00

Harris County MUD No. 132 Water Plant No. 2 West Discharge Line BGE Job No. 4860-00 Pay Estimate No. 3-Final

	Pay Estimate No. 3-Final				•		l		. [: -	1	1	
ltem	Description	Contract Quantity	Unit	Unit Price		Amount	Completed This Period	Am This F	ount Period	Previous Period	Previous Amount	Total Completed	Total
	'Extra" as directed, Cement Stabilized Sand, Complete In Place (\$18.00 per CY minimum)	50.00	CY	\$ 18.00	\$	900.00	32.00	\$	576.00	0.00 \$	} •	32.00 \$	576.00
	"Extra" as directed, Ductile Iron Fittings, Complete In Place (\$1,500 per TON minimum)		TON	1 ,500.00	\$	3,000.00	0.00	\$	-	2.00	3,000.00	2.00 \$	3,000.00
	"Extra" as directed, 18-inch Reinforced Concrete Pipe (all depths), Complete in Place (\$50.00 per LF minimum)	50.00	LF	\$ 50.00	\$	2,500.00	0.00	\$	7	50.00	2,500.00	50.00 \$	2,500.00
	Unit B: Supplemental Bid Items - Subtotal				\$	13,820.00		\$	576.00	\$	7,500.00	\$	8,076.00
	Total Contract Amount:				\$	194,780.00							
Chan	ge Order No. 1			\$ -	\$	_	0.00	\$	-	0.00	-	0.00 \$	*
Chan	ge Order No. 2	mplanta, y y y monento del prima y menenda del prima più menel		\$ -	\$	_	0.00	\$		0.00	.	0.00 \$	-
Chan	ge Order No. 3			\$ -	\$		0.00	\$	<u>.</u>	0.00	\$ -	0.00 \$	-
	Totals:	**************************************		The second secon	\$	194,780.00		\$ 8	3,320.00		\$ 178,319.00	\$	186,639.00



February 6, 2020

Board of Directors Harris County MUD No. 132 c/o Norton Rose Fulbright US, LLP 1301 McKinney, Suite 5100 Houston, TX 77010

Re:

Atascocita 132 Water Plant Site

Humble, Texas 77346

Dear Board of Directors:

Thank you for the opportunity to provide professional surveying and subdivision platting services for the referenced property. Our services will be performed in coordination with you and your team. This proposal was prepared in accordance with the current Master Agreement for Engineering Services between The District and Brown & Gay Engineers, Inc. We will perform the following services generally in the order listed below.

PROJECT PARAMETERS

The subject property consists of approximately 1.59 acres of land and is located west of W. Lake Houston Parkway and north of FM 1960 within the City of Houston extra-territorial jurisdiction, Harris County, Texas. The property currently includes three separate tracts of land. The Client desires to replat the property as one reserve.

The known relevant local governmental authorities having jurisdiction over the project are City of Houston and Harris County, Texas.

SCOPE OF SERVICES

Boundary Verification/Legal Description Services

- 1. Consultant will verify property boundaries and locate property corners for the tracts and produce an AutoCAD base file to be used for platting purposes.
- 2. Consultant will prepare a legal description, also known as a metes & bounds, for the overall boundary of the tracts also being the proposed plat boundary.

Class II Final Plat Services

- 1. Based on the AutoCAD base file and directions from the client, consultant will prepare a Class II Final Plat for the property and submit the plat to the City of Houston for consideration by the Houston Planning Commission.
- 2. Consultant will represent the client at the Houston Planning Commission meeting(s) at which the final plat is considered.
- 3. Consultant will coordinate with the City of Houston, Harris County, and/or the project team to address applicable final plat review comments.

Record Plat Services

- 1. Consultant will prepare a Record Plat for the property and coordinate with the project team to obtain necessary documentation for recordation of the plat.
- 2. The consultant will coordinate with the applicable taxing jurisdictions to obtain original tax certificate(s) for the Record Plat.
- 3. Upon receipt of the necessary information, the consultant will prepare a plat recordation package for the plat meeting the City of Houston and Harris County requirements.
- 4. The consultant will attend one plat recordation review meeting with the City of Houston.
- 5. The consultant will attend one plat recordation review meeting with Harris County.
- 6. The consultant will coordinate with the Harris County Clerk's Office to have the plat and any supporting documents recorded.
- 7. The consultant will coordinate with the Harris County Clerk's Office to obtain a copy of the recorded plat and provide it to the client.

ADDITIONAL SERVICES

Any revisions due to changes by the client or changes in the scope of work beyond the original agreed upon scope of work shall be considered additional services. Any additional services will be performed on an hourly basis at the rates provided herein or under a separate work order if requested by the Client.

Atascocita 132 Water Plant Site February 6, 2020 Page 3

DATA TO BE PROVIDED BY THE CLIENT

- 1. Any deed restrictions or covenants.
- 2. Any existing or pending permits or approvals that may affect the development of the site.
- 3. Any additional information that the client has knowledge of that should be considered during the subdivision platting process or that could affect the development of the property.

COMPENSATION AND FEE

The Client shall compensate the Consultant as follows:

Consultant's compensation shall include the total for services at the amounts set forth below. The amounts indicated do not include amounts for Additional Services or resulting from substantial changes in the scope of the project or services. For your budgetary purposes, we estimate that the total for the services to be performed hourly is \$10,500.

Boundary Verification/Legal Description Services	\$ 4,500
Class II Final Plat Services	\$ Hourly
Record Plat Services	\$ Hourly
Additional Services	\$ Hourly

HOURLY RATES

The following hourly rates shall apply to all services performed on an hourly basis described herein:

Planning Director/Principal	\$ 175 - \$ 300
Project Manager	\$ 100 - \$ 175
Planner	\$ 85 - \$ 150
Production, Technical, Administrative	\$ 50 - \$ 120

REIMBURSABLE EXPENSES

Expenses incurred by the consultant during the course of the project will be billed on a monthly basis at 1.15 times the direct cost to the consultant. Reimbursable expenses may include such items as mileage, tolls, reprographics, photography, deliveries, permits, submittal fees, third party consultants, or other expenses incurred in the interest of the project.

For your budgetary purposes, we estimate that the total for reimbursable expenses will be \$4,000.

TERMS OF THE PROJECT

This proposal shall be valid for 60 days from this date, unless executed by all parties on or prior to the expiration date. The proposal may be extended upon approval by BGE.

Atascocita 132 Water Plant Site February 6, 2020 Page 4

APPROVED AND ACCEPTED

If this outlined proposal meets your acceptance, please approve by signing below and returning a copy for our files. A scanned copy of the original proposal and Standard Terms and Conditions will be effective as the original. We appreciate the opportunity to provide these services and look forward to working with you on this project.

BGE, Inc.	Harris County MUD No. 132
Sold of the second of the seco	
Tracy M. Youngblood	
Principal, Planning + Landscape Architecture	
February 6, 2020	
Date	Date



January 27, 2020

Board of Directors Harris County MUD No. 132 c/o Norton Rose Fulbright US, LLP 1301 McKinney, Suite 5100 Houston, Texas 77010

Re:

Engineering Services for Waterline Replacement - Phase 2

Harris County Municipal Utility District No. 132 (the "District")

Dear Sirs:

As per your request, we are submitting our proposal for your approval for the preparation of plans and specifications for the Phase 2 replacement of existing water lines and related appurtenances in the District. This proposal was prepared in accordance with the current Master Agreement for Engineering Services between The District and Brown & Gay Engineers, Inc.

Scope of Work

The scope of work for this project will include design and construction phase services, topographic and construction staking survey services, and project representation associated with the replacement of existing water lines and related appurtenances in the Pinehurst of Atascocita Section 2, Atascocita Villas Section 1, and Club Point at Pinehurst of Atascocita Section 3 platted subdivision sections. The design will involve evaluation of the existing improvements (i.e. driveways, trees, landscaping, etc.) throughout the sections and minimizing potential disruptions during construction by utilizing trenchless construction methods. Additional services and reimbursable expenses will be performed in accordance with the Additional Services section of the Agreement.

Data to be Supplied by the District

The District will need to provide the following:

None

Basis of Compensation and Fee

The basis of compensation for the basic services of this project will be based on a lump sum fee. The basis of compensation for additional services will be based on an hourly fee. The updated breakdown of the fee is as follows:

Waterline Replacement - Phase 2

Service	Fee Basis	Estimated Construction Cost	Estimated Fee
Design Phase Services	Lump Sum	\$ 1,600,000	\$ 92,500.00
Construction Administration	Lump Sum	\$ 1,600,000	\$ 30,000.00
Project Representation	Lump Sum	\$ 1,600,000	\$ 50,000.00
Topographic Survey	Lump Sum	\$ 1,600,000	\$ 52,500.00
Construction Staking	Lump Sum	\$ 1,600,000	\$ 16,000.00
Reimbursables (estimated)			\$ 3,500.00
Total District Fee			\$ 244,500.00

Terms of Project

The performance of the work associated with this project will be in accordance with the Agreement.

Project Manager

The project manager responsible for the execution of this project is:

Nick Bailey, P.E.

Harris County MUD No. 132 January 27, 2020 Page 3

Nicholas N. Bailey, P.E. Senior Project Manager

Please indicate acceptance of our proposal by signing below and returning a signed copy for our files. If you have any questions regarding this proposal, please do not hesitate to contact us. We appreciate the opportunity to perform this assignment and look forward to its completion.

Sincerely,	Agreed and Accepted by:
BGE, Inc.	Harris County MUD No. 132
MCFitzmll	
	Ву:
Michael C. Fitzgerald, P.E.	
Director	Name:
	Title:
	Date:
BGE, Inc.	

Stuckey's, LLC P.O. Box 1204 Magnolia, TX 77353 (281) 252-4727 info@4stuckeys.com



INVOICE

BILL TO HC MUD 132 1301 McKinney Street Houston, TX 77010-3031 PO#

Point #5 Pipe Additions

DATE	ACTIVITY	DESCRIPTION	QTY	RATE	AMOUNT
	IMPROVEMENTS	Drainage Improvements	1	48,000.00	48,000.00
		BALANCE DUE		\$	48.000.00



REVICSED PROPOSAL Point #5 Pipe Additions

December 23, 2019

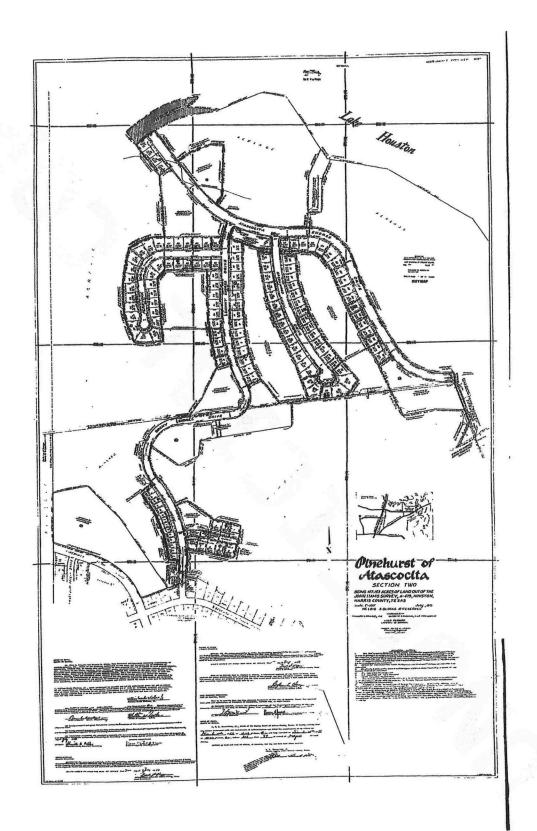
HC MUD 132 C/O: Norton Rose Fulbright

1301 McKinney St, STE 5100 Houston, TX 77010 - 3031 Demo existing cart path - Break into rip rap for downstream side of crossing Excavate and remove (2) existing 66" CMP Pipes - Set aside and save for replacement Use care not to damage during removal – If damaged – Additional cost for pipe is possible Breakout of CSS from original installation is possible to cause denting or some damage Breakout previous concrete from center of pipes to allow placement closer together Import (2) New 66" CMP Pipes (10' Each) - Stack onto existing 30' Pipes to extend out to 40' (+/-) Import (2) New 42" CMP Pipes (40' Each +/-) Reset pipes in side by side manner with 66" pipes double barrel & 42" pipes set on either side Reset all pipes to match existing flow line unless told otherwise Import up to 54 Tons (+/-) 1.5 Sac CSS to bed pipe spring line Recover pipe with existing stockpiled soils Use broken concrete as rip rap around pipe Lose any extra material in ditch areas downstream Re-pour 75' of concrete path to match existing Pour 5" slope paving around pipe with minimum 5' apron on either side of outside pipes Revegetate any disturbed areas Stuckey's not responsible for any repairs in this pricing for all irrigation/waterline etc. Total \$48,000.00 Sales Tax (Not Included) N/A Sincerely, SHANE STUCKEY President EXCLUDING ACTS OF UNCONTROLLABLE WEATHER, AND ASSUMING PROPER MAINTENANCE AFTER THE JOB, WE GUARANTEE OUR CLIENTS A SUCCESSFUL STAND OF GRASS *This proposal assumes ONE free mobilization, additional mobilizations at \$900.00* **Proposal does not include long-term watering or maintenance of the project unless otherwise noted** THIS PROPOSAL WILL BE HONORED BY STUCKEY'S IF ACCEPTED WITHIN THIRTY (30) CALENDAR DAYS ____YES Accepted this _____ day of _____ 2019 TAX EXEMPT

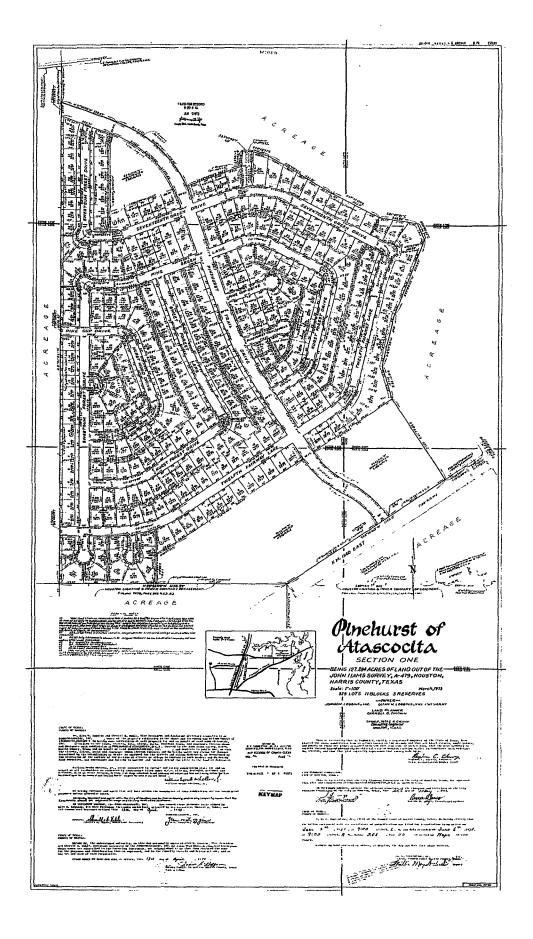
P.O. Box 1204

Signature:

Print Name:



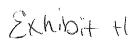
EXMOST I



. 1

Harris County Municipal Utility District No. 132 Capital Improvement Projects

				March 20, 2019												
	2019															
	Estimated	l	Total		L	Estimated										
Facility Projects	Construction Costs	Engineering and 15% Contingency	District Cost	Notes	Estimated Design		the second second second second second	EVE 2021	EVE anaa	EVE 2022	TOTAL GOOD	EVE 2025	TANKE SASK	173VE 2022	EVENOR	EVE 2020
Water Plant No. 1 (8502 Rehawood)	Custs	15% Contingency	Cust	Types	Duration	Duration	F Y E 2020	FAE 2021	F Y E. 2022	FXE 2023	FYE 2024	FYE 2025	FYE 2020	FYE 2027	FYE 2028	F Y E 2029
1A Replace Bolted Steel GST with New GST	\$680,000	\$204,000	\$884,000	420,000-gallon tank, installed 1996, interior recoated 2018. Dependent on annual tank inspections. Consider welded steel or concrete for new GST. Cost includes \$25,000 for demolishing existing tank and mobilization, and welded steel tank.	120	210		\$937,040								
B Recoat Interior of Bolted Steel GST	\$100,000	\$30,000	\$130,000	420,000-gallon tank. Interior recoated 2018. Dependent on annual tank inspection.	90	60					 				\$165,100	
Recoat Interior and Exterior of HPT No. 2	\$30,000	\$9,000	\$39,000	Installed 2011. Dependent on annual tank inspection.	90	60				\$43,680	 	-	 	 	1	
Recoat Interior & Exterior of Welded Steel GST	\$140,000	\$42,000	\$182,000	Installed 2011. Dependent on annual tank inspection.	90	90					 			\$225,680	 	
Recoat Interior and Exterior of HPT No. 1	\$30,000	\$9,000	\$39,000	20,000 gallon tank. Interior and exterior of both tanks recoated 2018. Dependent on annual tank inspections.	90	60										\$50,700
Recoat Interior and Exterior of HPT No. 3	\$30,000	\$9,000	\$39,000	20,000 gallon tank. Interior and exterior of both tanks recoated 2018. Dependent on annual tank inspections.	90	60										\$50,700
6 Replace Booster Pump No. 4	\$40,000	\$6,000	\$46,000	No current problems with pumps. Pump 1997, motor 2002 40HP, 750GPM. BP1-3 Replaced in 2011	0	30										\$59,800
7 Rehabilitate Water Well	\$200,000	\$60,000	\$260,000	Dependent on any noticed production issues and future well inspection.	60	90-120										\$338,000
Subtotal	\$1,050,000	\$309,000	\$1,359,000				80	\$937,040	80	\$43,680	50	80	80	\$225,680	\$165,100	80
Water Plant No. 2 (1944) West Lake Houston Parkway)	2111															
Recoat Exterior and Interior of Welded Steel GST	\$140,000	\$42,000	\$182,000	Installed 2012. 2017 Tank inspection: Poor overall inspection, corrosion present. Dependent on annual tank inspection.	90	90			\$198,380							
Recoat Above Ground Yard Piping	\$20,000	\$6,000	\$26,000	Yard piping near well is chipping. Would be combined with other rehab project.	15	30			\$28,340							
A Replace Bolted Steel GST with New GST	\$680,000	\$204,000	\$884,000	420,000-gallon tank, installed 1994. Interior recoated 2012. Dependent on annual tank inspections. Consider welded steel or concrete for new GST.Cost includes \$25,000 for demolishing existing tank and cost for welded steel tank.	120	210				\$990,080						
BB Recoat Interior of Bolted Steel GST	\$100,000	\$30,000	\$130,000	Interior recoated 2012. Dependent on annual tank inspection.	90	60				\$145,600						
Recoat Interior and Exterior of HPT No. 1	\$30,000	\$9,000	\$39,000	20,000 gallon tank. Dependent on annual tank inspections.	90	60						\$46,020				
Replace Booster Pumps (X3)	\$165,000	\$50,000	\$215,000	No current problems. No. 1: pump 2006 (rebuilt), motor 2005, 40 Hp, 750GPM; No. 2: pump 1995, motor 2005 (rebuilt), 40Hp, 750GPM; No. 3: pump and motor 2006, 40Hp, 750GPM. Cost includes review of headers for new pumps and electrical improvements.	0	30-60								\$266,600		
Replace Above Ground Yard Piping	\$80,000	\$24,000	\$104,000	Installed 1994	60	60	1	<u> </u>				\vdash		\$128,960		
7 Rehabilitate Water Well	\$200,000	\$60,000	\$260,000	Dependent on any noticed production issues and future well inspection.	60	90-120									\$330,200	
Subtotal	\$1,215,000	\$365,000	\$1,580,000			******	SO	SO.	\$226,720	\$1,135,680	SO	\$46,020	80	\$395,560	SO	SO
Vater Distribution System (Not Related to Rehabilitation)																
West Discharge Line	\$280,000	\$84,000	\$364,000	Recommend installing 3rd discharge line from WP2 for redundancy and pressure distribution. Estimate does not include easement acquisition. Based on 3,400 LF. (100 days)** Project may occur in 2019**		100	\$374,920									
HC132 & HC 151 Interconnects	\$220,499	\$67,000	\$287,499	Interconnects along Kings River Drive and Pinehurt Shadows Drive(Requested 50/50 split with 151)		60		\$296,124								
ubtotal	\$500,499	\$151,000	\$651,499				\$374,920	\$296,124	80	SO	50	\$0	80	80	S0	S0
FM 1960 Utility Relocation Project	\$853,771	\$129,000	\$982,771	TXDOT FM 1906 Utility Relocation			\$1,012,254							0.0		
ubtotal Vater Distribution System Rehabilitation	\$853,771	\$129,000	\$982,771				\$1,012,254	80	80	S0	SO	S0	S0	\$0	SO	SO]
Atascocita Shores, Section 1 and Pines of Atascocita, Sections 1 and 2	\$1,505,325	\$452,000	\$1,957,325	Approximately 17,850 LF	200	210	\$2,016,045	Γ	T				See See			
Pinehurst of Atascocita, Section 2	\$1,288,043			Approximately 9,700 LF			+-,,-	\$1,775,546	-							
Portion of Pinehurst of Atascocita, Sec. 3 Reserve "C" (Atascocita Villas, Section					1											
(Club Point Not Included) Near PHA Sec 2 Pinehurst of Atascocita, Sec. 3 Reserve "C" (Club Point) Near PHA sec 2	\$133,479	\$41,000	\$174 479	Approximately 900LF	1 200 1	210			l I		1 '	1 '			1	1
Atascocita Shores, Sections 2 and 3	\$148,416			1 COTT	200	210		\$184,948	ļ			-	L			
Pinehurst of Atascocita, Section 1 - Phase 1	\$1 336 739		\$193,416	Approximately 150 LF				\$184,948 \$205,021	\$1.805.226							
	\$1,336,739 \$1,002,580	\$402,000	\$193,416 \$1,738,739	Approximately 11,844 LF	200	120			\$1,895,226	\$1,460,009						
Pinehurst of Atascocita, Section 9 (Pinehurst Section 1, Reserve "C")		\$402,000 \$301,000	\$193,416 \$1,738,739						\$1,895,226	\$1,460,009 \$156,737						
Pinehurst of Atascocita, Section 9 (Pinehurst Section 1, Reserve "C") Pinehurst of Atascocita, Section 1 - Phase 2	\$1,002,580 \$106,944 \$1,002,580	\$402,000 \$301,000 \$33,000 \$301,000	\$193,416 \$1,738,739 \$1,303,580 \$139,944 \$1,303,580	Approximately 11,844 LF Approximately 14,493 LF Approximately 550 LF Approximately 14,493 LF	180	120 210			\$1,895,226		\$1,499,116					
Pinehurst of Atascocita, Section 9 (Pinehurst Section 1, Reserve "C") Pinehurst of Atascocita, Section 1 - Phase 2 Golf Villas of Atascocita (Pinehurst Section 3, Reserve "A")	\$1,002,580 \$106,944 \$1,002,580 \$312,708	\$402,000 \$301,000 \$33,000 \$301,000 \$94,000	\$193,416 \$1,738,739 \$1,303,580 \$139,944 \$1,303,580 \$406,708	Approximately 11,844 LF Approximately 14,493 LF Approximately 14,493 LF Approximately 14,493 LF Approximately 2,200 LF	180	120			\$1,895,226		\$467,714					
Pinehurst of Atascocita, Section 9 (Pinehurst Section 1, Reserve "C") Pinehurst of Atascocita, Section 1 - Phase 2 Golf Villas of Atascocita (Pinehurst Section 3, Reserve "A") 0 Pinehurst of Atascocita, Section 4	\$1,002,580 \$106,944 \$1,002,580 \$312,708 \$799,957	\$402,000 \$301,000 \$33,000 \$301,000 \$94,000 \$240,000	\$193,416 \$1,738,739 \$1,303,580 \$139,944 \$1,303,580 \$406,708 \$1,039,957	Approximately 11,844 LF Approximately 14,493 LF Approximately 14,493 LF Approximately 14,493 LF Approximately 14,493 LF Approximately 2,200 LF Approximately 8,200 LF	180 200 210	120 210 210			\$1,895,226		\$467,714	\$1,227,149				
Pinehurst of Atascocita, Section 9 (Pinehurst Section 1, Reserve "C") Pinehurst of Atascocita, Section 1 - Phase 2 Golf Villas of Atascocita (Pinehurst Section 3, Reserve "A") Pinehurst of Atascocita, Section 4 Kings River Drive	\$1,002,580 \$106,944 \$1,002,580 \$312,708 \$799,957 \$272,824	\$402,000 \$301,000 \$33,000 \$301,000 \$94,000 \$240,000 \$82,000	\$193,416 \$1,738,739 \$1,303,580 \$139,944 \$1,303,580 \$406,708 \$1,039,957 \$354,824	Approximately 11,844 LF Approximately 14,493 LF Approximately 505 LF Approximately 14,493 LF Approximately 2,200 LF Approximately 8,200 LF Approximately 1,738 LF	180	120 210			\$1,895,226		\$467,714	\$1,227,149 \$418,692				
Pinehurst of Atascocita, Section 9 (Pinehurst Section 1, Reserve "C") Pinehurst of Atascocita, Section 1 - Phase 2 Golf Villas of Atascocita (Pinehurst Section 3, Reserve "A") Pinehurst of Atascocita, Section 4	\$1,002,580 \$106,944 \$1,002,580 \$312,708 \$799,957 \$272,824 \$840,904	\$402,000 \$301,000 \$33,000 \$301,000 \$94,000 \$240,000 \$82,000 \$253,000	\$193,416 \$1,738,739 \$1,303,580 \$139,944 \$1,303,580 \$406,708 \$1,039,957 \$354,824 \$1,093,904	Approximately 11,844 LF Approximately 14,493 LF Approximately 550 LF Approximately 2,200 LF Approximately 2,200 LF Approximately 8,200 LF Approximately 1,738 LF Approximately 8,026 LF	200 210 100	120 210 210 120			\$1,895,226		\$467,714	\$1,227,149 \$418,692	\$1,323,624			
Pinehurst of Atascocita, Section 9 (Pinehurst Section 1, Reserve "C") Pinehurst of Atascocita, Section 1 - Phase 2 Golf Villas of Atascocita (Pinehurst Section 3, Reserve "A") 0 Pinehurst of Atascocita, Section 4 1 Kings River Drive 2 Atascocita Shores, Section 4 3 Atascocita Shores, Section 6	\$1,002,580 \$106,944 \$1,002,580 \$312,708 \$799,957 \$272,824 \$840,904 \$505,050	\$402,000 \$301,000 \$33,000 \$301,000 \$94,000 \$240,000 \$82,000 \$253,000 \$152,000	\$193,416 \$1,738,739 \$1,303,580 \$139,944 \$1,303,580 \$406,708 \$1,039,957 \$354,824 \$1,093,904 \$657,050	Approximately 11,844 LF Approximately 14,493 LF Approximately 505 LF Approximately 14,493 LF Approximately 2,200 LF Approximately 8,200 LF Approximately 1,738 LF	180 200 210	120 210 210			\$1,895,226		\$467,714	\$1,227,149 \$418,692	\$1,323,624 \$795,031	\$1,798,609		
Pinehurst of Atascocita, Section 9 (Pinehurst Section 1, Reserve "C") Pinehurst of Atascocita, Section 1 - Phase 2 Golf Villas of Atascocita (Pinehurst Section 3, Reserve "A") Pinehurst of Atascocita, Section 4 Kings River Drive Atascocita Shores, Section 4 Atascocita Shores, Section 6 Pinehurst of Atascocita, Section 7 Atascocita Shores, Section 5	\$1,002,580 \$106,944 \$1,002,580 \$312,708 \$799,957 \$272,824 \$840,904 \$505,050 \$1,115,491 \$302,765	\$402,000 \$301,000 \$33,000 \$331,000 \$94,000 \$240,000 \$82,000 \$253,000 \$152,000 \$335,000 \$91,000	\$193,416 \$1,738,739 \$1,303,580 \$139,944 \$1,303,580 \$406,708 \$1,303,580 \$406,708 \$1,093,957 \$354,824 \$1,093,904 \$657,050 \$1,450,491 \$393,765	Approximately 11,844 LF Approximately 44,493 LF Approximately 550 LF Approximately 14,493 LF Approximately 14,493 LF Approximately 2,200 LF Approximately 8,200 LF Approximately 1,738 LF Approximately 1,738 LF Approximately 8,026 LF Approximately 3,971 LF Approximately 11,341 LF Approximately 11,341 LF Approximately 1,600 LF	200 210 100	120 210 210 120			\$1,895,226		\$467,714	\$1,227,149 \$418,692	\$1,323,624 \$795,031	\$1,798,609		
Pinehurst of Atascocita, Section 9 (Pinehurst Section 1, Reserve "C") Pinehurst of Atascocita, Section 1 - Phase 2 Golf Villas of Atascocita (Pinehurst Section 3, Reserve "A") Pinehurst of Atascocita, Section 4 Kings River Drive Atascocita Shores, Section 4 Pinehurst of Atascocita, Section 7 Atascocita Shores, Section 7 Pinehurst of Atascocita, Section 5 Pinehurst of Atascocita, Section 1	\$1,002,580 \$106,944 \$1,002,580 \$312,708 \$799,957 \$272,824 \$840,904 \$505,050 \$1,115,491 \$302,765 \$444,594	\$402,000 \$301,000 \$330,000 \$330,000 \$301,000 \$94,000 \$240,000 \$82,000 \$152,000 \$335,000 \$91,000 \$134,000	\$193,416 \$1,738,739 \$1,303,580 \$139,944 \$1,303,580 \$406,708 \$1,039,957 \$354,824 \$1,093,904 \$657,050 \$1,450,491 \$393,765 \$578,594	Approximately 11,844 LF Approximately 14,493 LF Approximately 14,493 LF Approximately 14,493 LF Approximately 14,493 LF Approximately 2,200 LF Approximately 8,200 LF Approximately 1,738 LF Approximately 1,738 LF Approximately 8,026 LF Approximately 3,01 LF Approximately 11,341 LF Approximately 11,341 LF Approximately 1,600 LF Approximately 3,180 LF	200 210 100	120 210 210 120			\$1,895,226		\$467,714	\$1,227,149 \$418,692	\$1,323,624 \$795,031			
Pinehurst of Atascocita, Section 9 (Pinehurst Section 1, Reserve "C") Pinehurst of Atascocita, Section 1 - Phase 2 Golf Villas of Atascocita (Pinehurst Section 3, Reserve "A") Pinehurst of Atascocita, Section 4 Kings River Drive Atascocita Shores, Section 4 Atascocita Shores, Section 6 Pinehurst of Atascocita, Section 7 Atascocita Shores, Section 5 Pinehurst of Atascocita, Section 5 Atascocita Shores, Section 11 Atascocita Town Center, Section 1	\$1,002,580 \$106,944 \$1,002,580 \$312,708 \$799,957 \$272,824 \$840,904 \$505,050 \$1,115,491 \$302,765 \$444,594 \$587,689	\$402,000 \$301,000 \$33,000 \$33,000 \$301,000 \$94,000 \$240,000 \$82,000 \$253,000 \$152,000 \$335,000 \$91,000 \$134,000 \$177,000	\$193,416 \$1,738,739 \$1,303,580 \$139,944 \$1,303,580 \$406,708 \$1,093,954 \$1,093,954 \$1,093,904 \$657,050 \$1,450,491 \$393,765 \$578,594 \$764,689	Approximately 11,844 LF Approximately 14,493 LF Approximately 14,493 LF Approximately 14,493 LF Approximately 14,493 LF Approximately 2,200 LF Approximately 8,200 LF Approximately 1,738 LF Approximately 8,026 LF Approximately 8,026 LF Approximately 3,971 LF Approximately 11,341 LF Approximately 1,600 LF Approximately 3,180 LF Approximately 5,030 LF Approximately 6,230 LF	180 200 210 100 150	120 210 210 120 180			\$1,895,226		\$467,714	\$1,227,149 \$418,692	\$1,323,624 \$795,031	\$488,269	\$971,155	
Pinehurst of Atascocita, Section 9 (Pinehurst Section 1, Reserve "C") Pinehurst of Atascocita, Section 1 - Phase 2 Golf Villas of Atascocita (Pinehurst Section 3, Reserve "A") Pinehurst of Atascocita, Section 4 Kings River Drive Atascocita Shores, Section 4 Atascocita Shores, Section 6 Pinehurst of Atascocita, Section 7 Atascocita Shores, Section 5 Pinehurst of Atascocita, Section 1 Atascocita Town Center, Section 1 Atascocita Town Center, Section 1	\$1,002,580 \$106,944 \$1,002,580 \$312,708 \$799,957 \$272,824 \$840,904 \$505,050 \$1,115,491 \$302,765 \$444,594 \$587,689 \$858,677	\$402,000 \$301,000 \$33,000 \$33,000 \$301,000 \$94,000 \$2240,000 \$82,000 \$152,000 \$152,000 \$335,000 \$91,000 \$134,000 \$177,000	\$193,416 \$1,738,739 \$1,303,580 \$139,944 \$1,303,580 \$406,708 \$1,093,954 \$1,093,904 \$657,050 \$1,450,491 \$393,765 \$578,594 \$764,689 \$1,116,677	Approximately 11,844 LF Approximately 14,493 LF Approximately 14,493 LF Approximately 14,493 LF Approximately 14,493 LF Approximately 2,200 LF Approximately 8,200 LF Approximately 1,738 LF Approximately 8,026 LF Approximately 8,026 LF Approximately 1,031 LF Approximately 1,600 LF Approximately 1,600 LF Approximately 3,180 LF Approximately 5,180 LF Approximately 6,230 LF Approximately 6,260 LF	180 200 210 100 150	120 210 210 120 180			\$1,895,226		\$467,714	\$1,227,149 \$418,692	\$1,323,624 \$795,031	\$488,269		
Pinehurst of Atascocita, Section 9 (Pinehurst Section 1, Reserve "C") Pinehurst of Atascocita, Section 1 - Phase 2 Golf Villas of Atascocita (Pinehurst Section 3, Reserve "A") Pinehurst of Atascocita, Section 4 Kings River Drive Atascocita Shores, Section 4 Atascocita Shores, Section 6 Pinehurst of Atascocita, Section 7 Atascocita Shores, Section 5 Pinehurst of Atascocita, Section 1 Atascocita Town Center, Section 1 Atascocita Town Center, Section 1	\$1,002,580 \$106,944 \$1,002,580 \$312,708 \$799,957 \$272,824 \$840,904 \$505,050 \$1,115,491 \$302,765 \$444,594 \$587,689 \$858,677 \$270,418	\$402,000 \$301,000 \$3301,000 \$3301,000 \$94,000 \$240,000 \$82,000 \$152,000 \$152,000 \$335,000 \$91,000 \$134,000 \$177,000 \$258,000	\$193,416 \$1,738,739 \$1,303,580 \$139,944 \$1,303,580 \$406,708 \$1,039,957 \$354,824 \$1,093,904 \$657,050 \$1,450,491 \$393,765 \$578,594 \$764,689 \$1,116,677 \$352,418	Approximately 11,844 LF Approximately 14,493 LF Approximately 14,493 LF Approximately 14,493 LF Approximately 14,493 LF Approximately 2,200 LF Approximately 8,200 LF Approximately 8,026 LF Approximately 8,026 LF Approximately 8,026 LF Approximately 1,338 LF Approximately 1,301 LF Approximately 1,000 LF Approximately 3,180 LF Approximately 6,230 LF Approximately 6,260 LF Approximately 6,260 LF Approximately 1,330 LF	180 200 210 100 150	120 210 210 120 180			\$1,895,226		\$467,714	\$1,227,149 \$418,692	\$1,323,624 \$795,031	\$488,269	\$971,155	\$458,143
Pinehurst of Atascocita, Section 9 (Pinehurst Section 1, Reserve "C") Pinehurst of Atascocita, Section 1 - Phase 2 Golf Villas of Atascocita (Pinehurst Section 3, Reserve "A") Pinehurst of Atascocita, Section 4 Kings River Drive Atascocita Shores, Section 4 Atascocita Shores, Section 6 Pinehurst of Atascocita, Section 7 Atascocita Shores, Section 7 Atascocita Shores, Section 11 Atascocita Town Center, Section 11 Atascocita Town Center, Section 1 Atascocita Town Center, Section 2 Island Greens Water Main to Serve Pinehurst of Atascocita and Atascocita Shores	\$1,002,580 \$106,944 \$1,002,580 \$312,708 \$799,957 \$272,824 \$840,904 \$505,050 \$1,115,491 \$302,765 \$444,594 \$587,689 \$858,677 \$270,418 \$328,722	\$402,000 \$301,000 \$3301,000 \$3301,000 \$94,000 \$240,000 \$82,000 \$152,000 \$335,000 \$152,000 \$335,000 \$177,000 \$258,000 \$82,000	\$193,416 \$1,738,739 \$1,303,580 \$139,944 \$1,303,580 \$406,708 \$1,039,957 \$354,824 \$1,093,904 \$657,050 \$1,450,491 \$393,765 \$578,594 \$764,689 \$1,116,677 \$352,418 \$427,722	Approximately 11,844 LF Approximately 14,493 LF Approximately 14,493 LF Approximately 14,493 LF Approximately 12,200 LF Approximately 2,200 LF Approximately 8,200 LF Approximately 8,206 LF Approximately 8,026 LF Approximately 8,026 LF Approximately 1,338 LF Approximately 1,341 LF Approximately 11,341 LF Approximately 1,600 LF Approximately 3,600 LF Approximately 6,230 LF Approximately 6,230 LF Approximately 6,250 LF Approximately 1,330 LF Approximately 1,330 LF Approximately 1,357 LF	180 200 210 100 150 200	120 210 210 120 180 210			\$1,895,226		\$467,714	\$1,227,149 \$418,692	\$1,323,624 \$795,031	\$488,269	\$971,155	\$556,039
Pinehurst of Atascocita, Section 9 (Pinehurst Section 1, Reserve "C") Pinehurst of Atascocita, Section 1 - Phase 2 Golf Villas of Atascocita (Pinehurst Section 3, Reserve "A") D Pinehurst of Atascocita, Section 4 Kings River Drive Atascocita Shores, Section 4 Atascocita Shores, Section 6 Pinehurst of Atascocita, Section 7 Atascocita Shores, Section 5 Pinehurst of Atascocita, Section 11 Atascocita Town Center, Section 1 Atascocita Town Center, Section 2 Island Greens Water Main to Serve Pinehurst of Atascocita and Atascocita Shores Water Plant No. 2 (12" Water Line to West Lake Houston Parkway)	\$1,002,580 \$106,944 \$1,002,580 \$312,708 \$799,957 \$272,824 \$840,904 \$505,050 \$1,115,491 \$302,765 \$444,594 \$587,689 \$858,677 \$270,418 \$328,722 \$181,586	\$402,000 \$301,000 \$3301,000 \$33,000 \$340,000 \$240,000 \$82,000 \$152,000 \$152,000 \$335,000 \$114,000 \$177,000 \$2528,000 \$82,000 \$355,000	\$193,416 \$1,738,739 \$1,303,580 \$139,944 \$1,303,580 \$406,708 \$1,039,957 \$354,824 \$1,039,904 \$657,050 \$1,450,491 \$393,765 \$578,594 \$764,689 \$1,116,677 \$352,418 \$427,722 \$236,586	Approximately 11,844 LF Approximately 14,493 LF Approximately 14,493 LF Approximately 14,493 LF Approximately 14,493 LF Approximately 2,200 LF Approximately 8,200 LF Approximately 8,026 LF Approximately 8,026 LF Approximately 8,026 LF Approximately 1,338 LF Approximately 1,301 LF Approximately 1,000 LF Approximately 3,180 LF Approximately 6,230 LF Approximately 6,260 LF Approximately 6,260 LF Approximately 1,330 LF	180 200 210 100 150	120 210 210 120 180		\$205,021		\$156,737	\$467,714	\$1,227,149 \$418,692	\$1,323,624	\$488,269 \$717,457	\$971,155	\$556,039 \$307,562
Pinehurst of Atascocita, Section 9 (Pinehurst Section 1, Reserve "C") Pinehurst of Atascocita, Section 1 - Phase 2 Golf Villas of Atascocita (Pinehurst Section 3, Reserve "A") D Pinehurst of Atascocita, Section 4 Kings River Drive Atascocita Shores, Section 4 Atascocita Shores, Section 6 A Pinehurst of Atascocita, Section 7 Atascocita Shores, Section 5 Pinehurst of Atascocita, Section 1 Atascocita Town Center, Section 1 Atascocita Town Center, Section 1 Atascocita Town Center, Section 2 D Island Greens Water Main to Serve Pinehurst of Atascocita and Atascocita Shores Water Plant No. 2 (12" Water Line to West Lake Houston Parkway)	\$1,002,580 \$106,944 \$1,002,580 \$312,708 \$799,957 \$272,824 \$840,904 \$505,050 \$1,115,491 \$302,765 \$444,594 \$587,689 \$587,689 \$270,418 \$328,722 \$181,586 \$13,345,490	\$402,000 \$301,000 \$3301,000 \$3301,000 \$94,000 \$240,000 \$82,000 \$152,000 \$152,000 \$134,000 \$177,000 \$258,000 \$99,000 \$99,000 \$55,000 \$4,014,000	\$193,416 \$1,738,739 \$1,303,580 \$139,944 \$1,303,580 \$406,708 \$1,039,957 \$354,824 \$1,093,904 \$657,050 \$1,450,491 \$393,765 \$578,594 \$764,689 \$1,116,677 \$352,418 \$427,722	Approximately 11,844 LF Approximately 14,493 LF Approximately 14,493 LF Approximately 14,493 LF Approximately 12,200 LF Approximately 2,200 LF Approximately 8,200 LF Approximately 8,206 LF Approximately 8,026 LF Approximately 8,026 LF Approximately 1,338 LF Approximately 1,341 LF Approximately 11,341 LF Approximately 1,600 LF Approximately 3,600 LF Approximately 6,230 LF Approximately 6,230 LF Approximately 6,250 LF Approximately 1,330 LF Approximately 1,330 LF Approximately 1,357 LF	180 200 210 100 150 200	120 210 210 120 180 210	\$2,016,045	\$205,021		\$156,737	\$467,714	\$1,227,149 \$418,692	\$1,323,624	\$488,269	\$971,155	\$556,039
Pinehurst of Atascocita, Section 9 (Pinehurst Section 1, Reserve "C") Pinehurst of Atascocita, Section 1 - Phase 2 Golf Villas of Atascocita (Pinehurst Section 3, Reserve "A") Pinehurst of Atascocita (Pinehurst Section 3, Reserve "A") Pinehurst of Atascocita, Section 4 Kings River Drive Atascocita Shores, Section 4 Atascocita Shores, Section 6 Pinehurst of Atascocita, Section 7 Atascocita Shores, Section 5 Pinehurst of Atascocita, Section 11 Atascocita Town Center, Section 1 Atascocita Town Center, Section 1 Atascocita Town Center, Section 2 Island Greens Water Main to Serve Pinehurst of Atascocita and Atascocita Shores Water Plant No. 2 (12" Water Line to West Lake Houston Parkway) Abtotal Reserve "C") Atascocita Town Center, Section 7 Atascocita Town Center, Section 11 Atascocita Town Center, Section 1 Water Plant No. 2 (12" Water Line to West Lake Houston Parkway)	\$1,002,580 \$106,944 \$1,002,580 \$312,708 \$799,957 \$272,824 \$840,904 \$505,050 \$1,115,491 \$302,765 \$444,594 \$587,689 \$858,689 \$858,677 \$270,418 \$328,722 \$181,586 \$13,345,490 \$1,002,580	\$402,000 \$301,000 \$3301,000 \$3301,000 \$3301,000 \$94,000 \$240,000 \$82,000 \$152,000 \$152,000 \$134,000 \$177,000 \$258,000 \$99,000 \$99,000 \$55,000 \$4,014,000 \$153 34,64%)	\$193,416 \$1,738,739 \$1,303,580 \$139,944 \$1,303,580 \$406,708 \$1,039,957 \$354,824 \$1,093,904 \$657,050 \$1,450,491 \$93,765 \$578,594 \$764,689 \$1,116,677 \$352,418 \$427,722 \$236,586 \$17,359,490	Approximately 11,844 LF Approximately 14,493 LF Approximately 2,200 LF Approximately 2,200 LF Approximately 2,200 LF Approximately 1,738 LF Approximately 3,73 LF Approximately 3,071 LF Approximately 3,071 LF Approximately 11,341 LF Approximately 1,600 LF Approximately 3,180 LF Approximately 3,180 LF Approximately 6,230 LF Approximately 6,200 LF Approximately 6,200 LF Approximately 1,330 LF Approximately 1,557 LF Approximately 1,557 LF Approximately 5,50 LF	180 200 210 100 150 200 150	120 210 210 120 180 210 180	\$2,016,045	\$205,021		\$156,737	\$467,714	\$1,227,149 \$418,692 \$1,645,842	\$1,323,624 \$795,031 \$795,031	\$488,269 \$717,457	\$971,155	\$556,039 \$307,562
Pinehurst of Atascocita, Section 9 (Pinehurst Section 1, Reserve "C") Pinehurst of Atascocita, Section 1 - Phase 2 Golf Villas of Atascocita (Pinehurst Section 3, Reserve "A") Pinehurst of Atascocita (Pinehurst Section 3, Reserve "A") Pinehurst of Atascocita, Section 4 Kings River Drive Atascocita Shores, Section 4 Atascocita Shores, Section 6 Pinehurst of Atascocita, Section 7 Atascocita Shores, Section 5 Pinehurst of Atascocita, Section 11 Atascocita Town Center, Section 1 Atascocita Town Center, Section 1 Atascocita Town Center, Section 2 Island Greens Water Main to Serve Pinehurst of Atascocita and Atascocita Shores Water Plant No. 2 (12" Water Line to West Lake Houston Parkway) Athotal Iff Station No. 1 (8411 FM 1960 East; HCMUD 132 = 55.18%, HCMUD 151 = 10 Recoat wet well, piping and valve vault	\$1,002,580 \$106,944 \$1,002,580 \$312,708 \$799,957 \$272,824 \$840,904 \$505,050 \$1,115,491 \$302,765 \$444,594 \$587,689 \$858,677 \$270,418 \$328,722 \$181,586 \$13,345,490 \$82,770	\$402,000 \$301,000 \$33,000 \$33,000 \$3301,000 \$94,000 \$240,000 \$82,000 \$152,000 \$335,000 \$91,000 \$177,000 \$177,000 \$258,000 \$99,000 \$55,000 \$4,014,000 \$4,014,000 \$25,000	\$193,416 \$1,738,739 \$1,303,580 \$139,944 \$1,303,580 \$406,708 \$1,039,957 \$354,824 \$1,093,904 \$657,050 \$1,450,491 \$393,765 \$578,594 \$764,689 \$1,116,677 \$352,418 \$427,722 \$236,586 \$17,359,490 \$107,770	Approximately 11,844 LF Approximately 14,493 LF Approximately 14,493 LF Approximately 14,493 LF Approximately 12,200 LF Approximately 2,200 LF Approximately 8,200 LF Approximately 8,206 LF Approximately 8,026 LF Approximately 8,026 LF Approximately 1,338 LF Approximately 1,341 LF Approximately 11,341 LF Approximately 1,600 LF Approximately 3,600 LF Approximately 6,230 LF Approximately 6,230 LF Approximately 6,250 LF Approximately 1,330 LF Approximately 1,330 LF Approximately 1,357 LF	180 200 210 100 150 200	120 210 210 120 180 210 180		\$205,021	\$1,895,226	\$156,737	\$467,714	\$1,227,149 \$418,692 \$418,692 \$1,645,842	\$1,323,624 \$795,031 \$795,031	\$488,269 \$717,457 \$3,004,334	\$971,155 \$1,418,180 \$2,389,335	\$556,039 \$307,562 \$1,321,744
Pinehurst of Atascocita, Section 9 (Pinehurst Section 1, Reserve "C") Pinehurst of Atascocita, Section 1 - Phase 2 Golf Villas of Atascocita (Pinehurst Section 3, Reserve "A") Pinehurst of Atascocita, Section 4 Kings River Drive Atascocita Shores, Section 4 Atascocita Shores, Section 6 Pinehurst of Atascocita, Section 7 Atascocita Shores, Section 5 Pinehurst of Atascocita, Section 11 Atascocita Town Center, Section 13 Atascocita Town Center, Section 1 Atascocita Town Center, Section 2 Island Greens Water Main to Serve Pinehurst of Atascocita and Atascocita Shores Water Plant No. 2 (12" Water Line to West Lake Houston Parkway) Absoluted If Station No. 1 (8411-FM 1960 East; HCMUD 132 = 55.18%, HCMUD 151 = 10 Recoat wet well, piping and valve vault	\$1,002,580 \$106,944 \$1,002,580 \$312,708 \$799,957 \$272,824 \$840,904 \$505,050 \$1,115,491 \$302,765 \$444,594 \$587,689 \$858,689 \$858,677 \$270,418 \$328,722 \$181,586 \$13,345,490 \$1,002,580	\$402,000 \$301,000 \$33,000 \$33,000 \$3301,000 \$94,000 \$240,000 \$82,000 \$152,000 \$335,000 \$91,000 \$177,000 \$177,000 \$258,000 \$99,000 \$55,000 \$4,014,000 \$4,014,000 \$25,000	\$193,416 \$1,738,739 \$1,303,580 \$139,944 \$1,303,580 \$406,708 \$1,039,957 \$354,824 \$1,093,904 \$657,050 \$1,450,491 \$93,765 \$578,594 \$764,689 \$1,116,677 \$352,418 \$427,722 \$236,586 \$17,359,490	Approximately 11,844 LF Approximately 14,493 LF Approximately 2,200 LF Approximately 2,200 LF Approximately 2,200 LF Approximately 1,738 LF Approximately 3,73 LF Approximately 3,071 LF Approximately 3,071 LF Approximately 11,341 LF Approximately 1,600 LF Approximately 3,180 LF Approximately 3,180 LF Approximately 6,230 LF Approximately 6,200 LF Approximately 6,200 LF Approximately 1,330 LF Approximately 1,557 LF Approximately 1,557 LF Approximately 5,50 LF	180 200 210 100 150 200 150	120 210 210 120 180 210 180	\$2,016,045 \$0	\$205,021		\$156,737	\$467,714	\$1,227,149 \$418,692 \$1,645,842	\$1,323,624 \$795,031 \$795,031	\$488,269 \$717,457	\$971,155	\$556,039 \$307,562
Pinehurst of Atascocita, Section 9 (Pinehurst Section 1, Reserve "C") Pinehurst of Atascocita, Section 1 - Phase 2 Golf Villas of Atascocita (Pinehurst Section 3, Reserve "A") Pinehurst of Atascocita, Section 4 Kings River Drive Atascocita Shores, Section 4 Atascocita Shores, Section 6 Pinehurst of Atascocita, Section 7 Atascocita Shores, Section 5 Pinehurst of Atascocita, Section 11 Atascocita Town Center, Section 11 Atascocita Town Center, Section 1 Atascocita Town Center, Section 2 Island Greens Water Main to Serve Pinehurst of Atascocita and Atascocita Shores Water Plant No. 2 (12" Water Line to West Lake Houston Parkway) Abbotal Recoat wet well, piping and valve vault	\$1,002,580 \$106,944 \$1,002,580 \$312,708 \$799,957 \$272,824 \$840,904 \$505,050 \$1,115,491 \$302,765 \$444,594 \$587,689 \$858,677 \$270,418 \$328,722 \$181,586 \$13,345,490 \$82,770	\$402,000 \$301,000 \$3301,000 \$3301,000 \$3301,000 \$3301,000 \$94,000 \$240,000 \$82,000 \$253,000 \$152,000 \$335,000 \$91,000 \$134,000 \$134,000 \$177,000 \$258,000 \$99,000 \$55,000 \$4,014,000 \$153,34,64%) \$25,000 \$25,000	\$193,416 \$1,738,739 \$1,303,580 \$139,944 \$1,303,580 \$406,708 \$1,039,957 \$354,824 \$1,093,904 \$657,050 \$1,450,491 \$393,765 \$578,594 \$764,689 \$1,116,677 \$352,418 \$427,722 \$236,586 \$17,359,490 \$107,770	Approximately 11,844 LF Approximately 14,493 LF Approximately 14,493 LF Approximately 12,200 LF Approximately 2,200 LF Approximately 8,200 LF Approximately 8,206 LF Approximately 8,026 LF Approximately 3,971 LF Approximately 1,134 LF Approximately 11,341 LF Approximately 1,600 LF Approximately 3,180 LF Approximately 6,230 LF Approximately 6,230 LF Approximately 6,250 LF Approximately 1,330 LF Approximately 1,357 LF Approximately 1,557 LF Approximately 550 LF	180 200 210 100 150 200 150	120 210 210 120 180 210 180	\$0	\$205,021	\$1,895,226	\$156,737	\$467,714	\$1,227,149 \$418,692 \$418,692 \$1,645,842	\$1,323,624 \$795,031 \$795,031	\$488,269 \$717,457 \$3,004,334	\$971,155 \$1,418,180 \$2,389,335	\$556,039 \$307,562 \$1,321,744
Pinehurst of Atascocita, Section 9 (Pinehurst Section 1, Reserve "C") Pinehurst of Atascocita, Section 1 - Phase 2 Golf Villas of Atascocita (Pinehurst Section 3, Reserve "A") Pinehurst of Atascocita (Pinehurst Section 3, Reserve "A") Pinehurst of Atascocita, Section 4 Kings River Drive Atascocita Shores, Section 4 Atascocita Shores, Section 6 Pinehurst of Atascocita, Section 7 Atascocita Shores, Section 5 Pinehurst of Atascocita, Section 11 Atascocita Town Center, Section 1 Atascocita Town Center, Section 1 Atascocita Town Center, Section 2 Island Greens Water Main to Serve Pinehurst of Atascocita and Atascocita Shores Water Plant No. 2 (12" Water Line to West Lake Houston Parkway) Absolute Iff Station No. 1 (8411 FM 1960 East; HCMUD 132 = 55.18%, HCMUD 151 = 10 Recoat wet well, piping and valve vault Absolute Iff Station No. 2 (7603 Kings River Drive) Recoat wet well, piping and valve vault Absolute Recoat wet well, piping and valve vault	\$1,002,580 \$106,944 \$1,002,580 \$312,708 \$799,957 \$272,824 \$840,904 \$505,050 \$1,115,491 \$302,765 \$444,594 \$587,689 \$858,677 \$270,418 \$328,722 \$181,586 \$ <i>J</i> 3,345,490 \$82,770	\$402,000 \$301,000 \$3301,000 \$3301,000 \$3301,000 \$3301,000 \$94,000 \$240,000 \$82,000 \$152,000 \$152,000 \$134,000 \$177,000 \$258,000 \$99,000 \$55,000 \$4,014,000 \$153 = 34,64%) \$25,000 \$25,000	\$193,416 \$1,738,739 \$1,303,580 \$139,944 \$1,303,580 \$406,708 \$1,039,957 \$354,824 \$1,093,904 \$657,050 \$1,450,491 \$393,765 \$578,594 \$764,689 \$1,116,677 \$352,418 \$427,722 \$236,586 \$17,359,490 \$107,770 \$107,770	Approximately 11,844 LF Approximately 14,493 LF Approximately 2,200 LF Approximately 2,200 LF Approximately 2,200 LF Approximately 1,738 LF Approximately 3,73 LF Approximately 3,071 LF Approximately 3,071 LF Approximately 11,341 LF Approximately 1,600 LF Approximately 3,180 LF Approximately 3,180 LF Approximately 6,230 LF Approximately 6,200 LF Approximately 6,200 LF Approximately 1,330 LF Approximately 1,557 LF Approximately 1,557 LF Approximately 5,50 LF	180 200 210 100 150 200 150 90	120 210 210 120 180 210 180 150		\$205,021	\$1,895,226	\$156,737	\$467,714	\$1,227,149 \$418,692 \$418,692 \$1,645,842	\$1,323,624 \$795,031 \$795,031	\$488,269 \$717,457 \$3,004,334	\$971,155 \$1,418,180 \$2,389,335	\$556,039 \$307,562 \$1,321,744
Pinehurst of Atascocita, Section 9 (Pinehurst Section 1, Reserve "C") Pinehurst of Atascocita, Section 1 - Phase 2 Golf Villas of Atascocita (Pinehurst Section 3, Reserve "A") Pinehurst of Atascocita, Section 4 Kings River Drive Atascocita Shores, Section 4 Pinehurst of Atascocita, Section 7 Atascocita Shores, Section 6 Pinehurst of Atascocita, Section 7 Atascocita Shores, Section 5 Pinehurst of Atascocita, Section 11 Atascocita Town Center, Section 1 Atascocita Town Center, Section 1 Atascocita Town Center, Section 2 Island Greens Water Main to Serve Pinehurst of Atascocita and Atascocita Shores Water Plant No. 2 (12" Water Line to West Lake Houston Parkway) Autotal Fit Station No. 1 (8411-FM 1960 East; HCMUD 132 = 55.18%, HCMUD 151 = 10 Recoat wet well, piping and valve vault Abtotal Hit Station No. 2 (7603 Kings River Drive) Recoat wet well, piping and valve vault Abtotal Hit Station No. 3 (21305 Atascocita Point Drive)	\$1,002,580 \$106,944 \$1,002,580 \$312,708 \$799,957 \$272,824 \$840,904 \$505,050 \$1,115,491 \$302,765 \$444,594 \$587,689 \$858,677 \$270,418 \$328,722 \$181,586 \$13,345,490 \$82,770 \$82,770 \$80,000 \$80,000	\$402,000 \$301,000 \$3301,000 \$3301,000 \$3301,000 \$3301,000 \$94,000 \$240,000 \$82,000 \$152,000 \$152,000 \$152,000 \$177,000 \$258,000 \$177,000 \$258,000 \$174,000 \$177,000 \$258,000 \$25,000 \$25,000 \$25,000 \$25,000 \$25,000	\$193,416 \$1,738,739 \$1,303,580 \$139,944 \$1,303,580 \$406,708 \$1,039,957 \$354,824 \$1,093,904 \$657,050 \$1,450,491 \$393,765 \$764,689 \$1,116,677 \$352,418 \$427,722 \$236,586 \$17,359,490 \$107,770 \$107,770 \$104,000 \$104,000 \$104,000	Approximately 11,844 LF Approximately 14,493 LF Approximately 14,493 LF Approximately 12,200 LF Approximately 2,200 LF Approximately 8,200 LF Approximately 8,026 LF Approximately 8,026 LF Approximately 8,026 LF Approximately 1,338 LF Approximately 1,341 LF Approximately 1,000 LF Approximately 3,180 LF Approximately 5,250 LF Approximately 6,260 LF Approximately 6,250 LF Approximately 1,330 LF Approximately 1,357 LF Approximately 1,557 LF Approximately 550 LF	180 200 210 100 150 200 150 90	120 210 210 120 180 210 180 150	\$0	\$205,021 \$205,021 \$2,165,514 \$0	\$1,895,226	\$156,737 \$1,616,746 \$0	\$467,714 \$1,966,831	\$1,227,149 \$418,692 \$418,692 \$1,645,842 \$127,169 \$127,169	\$1,323,624 \$795,031 \$795,031 \$2,118,654	\$488,269 \$717,457 \$3,004,334	\$971,155 \$1,418,180 \$2,389,335	\$556,039 \$307,562 \$1,321,744
Pinehurst of Atascocita, Section 9 (Pinehurst Section 1, Reserve "C") Pinehurst of Atascocita, Section 1 - Phase 2 Golf Villas of Atascocita (Pinehurst Section 3, Reserve "A") Pinehurst of Atascocita (Pinehurst Section 3, Reserve "A") Pinehurst of Atascocita, Section 4 Kings River Drive Atascocita Shores, Section 4 Pinehurst of Atascocita, Section 7 Atascocita Shores, Section 5 Pinehurst of Atascocita, Section 17 Atascocita Town Center, Section 13 Atascocita Town Center, Section 1 Atascocita Town Center, Section 2 Island Greens Water Main to Serve Pinehurst of Atascocita and Atascocita Shores Water Plant No. 2 (12" Water Line to West Lake Houston Parkway) Abtotal Iff Station No. 1 (8411 FM 1960 East; HCMUD 132 = 55.18%, HCMUD 151 = 10 Recoat wet well, piping and valve vault Abtotal Iff Station No. 2 (7603 Kings River Drive) Recoat wet well, piping and valve vault	\$1,002,580 \$106,944 \$1,002,580 \$312,708 \$799,957 \$272,824 \$840,904 \$505,050 \$1,115,491 \$302,765 \$444,594 \$587,689 \$587,689 \$587,677 \$270,418 \$322,722 \$181,586 \$13,345,490 \$82,770 \$82,770 \$82,770	\$402,000 \$301,000 \$3301,000 \$3301,000 \$3301,000 \$3301,000 \$340,000 \$240,000 \$82,000 \$152,000 \$152,000 \$152,000 \$177,000 \$258,000 \$99,000 \$55,000 \$40,14,000 \$153 = 34,64%) \$25,000 \$24,000 \$24,000 \$17,000	\$193,416 \$1,738,739 \$1,303,580 \$139,944 \$1,303,580 \$406,708 \$1,039,957 \$354,824 \$1,093,904 \$657,050 \$1,450,491 \$764,689 \$1,116,677 \$352,418 \$427,722 \$236,586 \$17,359,490 \$107,770 \$107,770	Approximately 11,844 LF Approximately 14,493 LF Approximately 14,493 LF Approximately 12,200 LF Approximately 2,200 LF Approximately 8,200 LF Approximately 8,206 LF Approximately 8,026 LF Approximately 3,971 LF Approximately 1,134 LF Approximately 11,341 LF Approximately 1,600 LF Approximately 3,180 LF Approximately 6,230 LF Approximately 6,230 LF Approximately 6,250 LF Approximately 1,330 LF Approximately 1,357 LF Approximately 1,557 LF Approximately 550 LF	180 200 210 100 150 200 150 90	120 210 210 120 180 210 180 150	\$0 \$107,120 \$107,120	\$205,021 \$2,165,514 \$0	\$1,895,226	\$156,737 \$1,616,746 \$0	\$467,714 \$1,966,831	\$1,227,149 \$418,692 \$418,692 \$1,645,842 \$127,169 \$127,169	\$1,323,624 \$795,031 \$795,031 \$2,118,654	\$488,269 \$717,457 \$3,004,334	\$971,155 \$1,418,180 \$2,389,335	\$556,039 \$307,562 \$1,321,744



Harris County Municipal Utility District No. 132 Capital Improvement Projects March 20, 2019

				March 20, 2019												
	Estimated Construction				Estimated Design	Estimated Construction										
Facility Projects	Costs	15% Contingency	Cost	Notes	Duration	Duration	FYE 2020	FYE 2021 FY	Æ 2022 F	YE 2023	FYE 2024	FYE 2025	FYE 2026	FYE 2027	FYE 2028	FYE 20
anitary Sewer Collection System			-	16 1 1 200 CH 70 FH				times.								
Manhole Survey and Rehabilitation	\$642.880	\$193,000	#825 000	Manhole coating assumes 30% of the 784 MHs at 12 ft of depth at \$200/VF. Can be combined with		100 150			1.						ļ	ŀ
Cleaning and TV Inspection of Collection System	\$386,400	\$58,000	\$633,860	collection system rehab based on TV inspection. MH inspection at \$100/MH Approx 138,000 LF of Sanitary Sewer TV approx 15,000/yr	0	120-150					\$167,176		\$167,176	\$167,176	\$92,876	\$92,876
Collection System Rehabilitation			3444,400	of repairs/7000 ft. and 10ff of CIPP/ 7,000 LF point repairs @ \$500/ea and CIPP @ 40/LF.	U	30	-		\$4	19,377.78	\$49,378	\$49,378	\$49,378	\$49,378	\$49,378	\$49,37
Atascocita Shores Sections, 1, 2, and 3	\$25,265	\$8.000	\$33,265		120	150										
Atascocita Shores Sections, 1, 2, and 5	\$21,365	\$7,000	\$28,365	14,380 LF	120	120	+		- 8	\$37,256	M30 (10					
Pines of Atascocita Sections 1 and 2	\$23,437	\$8,000	\$31,437	15,775 LF	120	150					\$32,619	\$37.096				
Atascocita Town Center Section 1 and 2	\$11,786	\$4,000	\$15,786	7,933 LF	1.20	150	1					337,090	\$19,101			
Parkside at Kingwood Glen	\$2,373	\$1,000	\$3,373	1,597 LF	-								\$4,081			+
Golf Villas of Atascocita (Pinehurst Section 3, Reserve "A")	\$2,928	\$1,000	\$3,928	1,971 LF	1								\$4,753			+
West Lake Houston Parkway	\$2,344	\$1,000	\$3,344	1,578 LF	120	120							\$4,047	-		+
Pinehurst of Atascocita Section 1	\$32,637	\$10,000	\$42,637	21,967 LF	120	180								\$52,869	·	+
Pinehurst of Atascocita Section 2	\$17,956	\$6,000	1 9-0,700	12,086 LF											\$30,425	
2 Atascocita Villas Section 1/Pinehurst of Atascocita Section 3	\$2,147	\$1,000	95,117	1,445 LF											\$3,997	
3 Island Greens	\$1,755	\$1,000	\$2,755	1,181 LF	120	150									\$3,498	
Kings River Estates Pinehurst of Atascocita Section 4	\$22,217 \$8,448	\$7,000	\$29,217 \$11,448	[4,934 LF	120	150										\$37,983
6 Pinehurst of Atascocita Section 7	\$15,177	\$3,000 \$5,000	\$11,448	10.215 LF												
Pinehurst of Atascocita, Section 11	\$6,776	\$3,000	\$20,177	10,213 LF			 									
Trunkmains for PHS and AS North of 1960	\$3,612	\$2,000	\$5,612	2 431 LF	 		<u> </u>									1
12" Trunkmain for PHS and AS on 1960 and Ata. Shores	\$2,287	\$1,000	\$3,287	1,539 LF												
ubtotal	\$1,029,280	\$251,000	\$1,280,280				50	\$0	S0 S2	253.870	\$240 172	\$252.650	£240 526	\$269,423	C10/1173	C / O/1 2 2
fascocita Regional Wastewater Treatment Plant (17.11% Share)							1 00 1		00 02	233,610	3249,173	3233,030	8470,330	3209,423	3100,173	1 0100,230
Non-potable HPT Rehab (2-5,000 gallon)	\$7,871	\$1,181	\$9,051		60	90	T T	\$9,594	A STATE OF THE PARTY OF THE PAR					000000000000000000000000000000000000000		T
WWTP Recoating	\$68,440	\$10,266	\$78,706		60	120	 		85,790							-
Aeration Basin Diffuser Head Replacement	\$40,209	\$6,031	\$46,240		60	90			\$50.401							+
Sludge Pump	\$4,534	\$680	\$5,214		0	30	+		20,401	\$5,840						
Replace Belt Press & Polymer Feed System	\$114,124	\$17,119	\$131,242		60	60	+			\$3,840						-
Knife Gates between Digester Basins	\$13,945	\$2,092	\$16,036		 		-					\$150,929				
					60	60								\$19,404		
ibtotal	S249,122	S37,368	\$286,490				\$0	\$9,594 \$13	36,191 S	\$5,840	S0	\$150,929	80	\$19,404	SO	\$0
CMUD 151 Shared 15" Sanitary Sewers (HCMUD 132 share varies)	TDD	TDD	TDD	4 CL 2010 1177 1												
Line A Rehabilitation (Kings Park Way, HCMUD 132 = 79.8%)	TBD	TBD	TBD	As of Jan 2019, no rehabilitation project currently planned per HCMUD 151 engineer.			TBD									
Line B Rehabilitation (Kings Park Way, HCMUD 132 = 74.6%) Line C Rehabilitation (Kings Park Way, HCMUD 132 = 71.6%))	TBD	TBD		As of Jan 2019, no rehabilitation project currently planned per HCMUD 151 engineer.			TBD									
Line E Rehabilitation (Texas Laurel Trail; HCMUD 132 = 71.6%)	TBD	TBD	TBD	As of Jan 2019, no rehabilitation project currently planned per HCMUD 151 engineer. As of Jan 2019, no rehabilitation project currently planned per HCMUD 151 engineer.			TBD									
ablotal	\$0	\$0	\$0	As or fair 2017, no renaumitation project currently planned per Fig. MOD 151 engineer.			TBD									
CMUD 151 Shared 30" Sanitary Sewer on West Lake Houston Parkway (HC		30	30				\$0							STATE OF THE STATE	77.000.000.000.000	
Sanitary Sewer Rehabilitation	TBD	TBD	TBD	As of Jan 2019, no rehabilitation project currently planned per HCMUD 151 engineer.	I		TBD		- <u>- </u>							1
thiolal	\$0	\$0	\$0	no or our 2017, no remainment project currently planned per richtop 131 engineer.	 		\$0									-
CMUD 151 Lift Station No. 3 (Kings River Village; HCMUD 132 = 71.6%)		90	20				T 20]				(0.746) (0.516) (0.516)					100000000000000000000000000000000000000
Lift Station Improvements and Rehabilitation	TBD	TBD	TBD	As of Jan 2019, no rehabilitation project currently planned per HCMUD 151 engineer.	T		TBD	20 x - 10 20 20 00 00 00 00 00 00 00 00 00 00 00				T	I			T
Force Main Rehabilitation (Line D)	TBD	TBD	TBD	As of Jan 2019, no rehabilitation project currently planned per HCMUD 151 engineer.			TBD									
ibiotal	\$0	\$0	\$0				\$0					-				
CMUD 151 Lift Station No. 4 (Parkside at Kingwood Glen; HMCUD 132 = 7	(5,58%)			i, para			+		<u> </u>							1
Lift Station Improvements and Rehabilitation	TBD	TBD	TBD	As of Jan 2019, no rehabilitation project currently planned per HCMUD 151 engineer.			TBD	T T				50-101-0021-00-0030-00-00-00-00-00-00-00-00-00-00-0	anamentaria di dida ya	**************************************		200000000000000000000000000000000000000
biotal	\$0	\$0	\$0				\$0									
CMUD 132 Storm Sewer Rehab & Maintenance							I									1
No projects currently identified	TBD	TBD	TBD				TBD					en ottomorania stalide 9224	sanger annang salah salah salah			240000000000000
btotal	\$0	\$0	\$0				\$0									
Totals	\$17,607,161	\$5,193,368	\$22,800,529				64 400 005 03	101 500 00 0	70.104 624	055.556	20000				22 - 24 - 44 -	\$1,501,980

Notes:

1 GST interior (via hatch) and exterior are inspected annually. GST drained and interior inspected at least every 5 years.

2 HPT exterior inspected annually. HPT drained and interior inspected at least every 5 years.

3 Cost for shared facilities projects reflect HCMUD 132's share.

GATXH Projects Districts HCMUD1320_General_District_Services 02_Engineering 04_District_Information 01_CIP4ICMR 20132_CIP_20194 HCMUD132_Capital Projects Summary xlsx|CIP list & Cash Flow

DRAFT Page 2 of 2



HC MUD No. 132 1st Quarter Report 2020

February 20, 2020

Repairs to the drainage structure at Point No. 5 have been fully completed and looking very good. The slope paving has greatly improved the slopes and will benefit the area for long term maintenance. The two additional drainage pipes will also have dramatic impact on the drainage from all upstream areas as the converge with run off from 1960.

During this repair, we were able to utilize access off 1960 from Mr. David Francis. Mr. Francis was very kind and helpful throughout this process. The photos at the end or the report are directly behind is business and the board will likely need to access through his property in the future for these repairs.

The headwall structure has been completely cleared of all debris and overgrowth. The silt built up along the front of the structure has also been removed and replaced on the slopes adjacent to either side.

Due to rain for the past two weeks, we have been unable to make any progress on the small drainage repairs behind Rebawood (DeRamo). We have had pipe dropped onsite and 811 locates were completed nearly 3 weeks ago. Photo No. shows ruts caused by lighter golf course equipment in the overly saturated area. We hope we can proceed with this repair sometime next week based on the current rain forecast.

The rehab of the ditch at Rebawood/Atascosita Shores is 95% complete. There are some marshy areas on the west side of the ditch as it opens into the pond area. We have removed all of the trees and such as per the approved proposal. There are some additional areas which cannot be accessed with compact equipment since the ground is too unstable. It is recommended that any additional silt in these areas be removed with a long reach excavator.

All trees dead trees and vegetation with significant flow blockages have been fully removed along the drainage channels. This has improved the areas greatly but has also reviled some issues previously unseen.

We would recommend a spring clean up and mulching of the flowerbeds in front of Water Plant No. 1.

Sincerely,

SHANE STUCKEY
President

Ditch Rehab









8411 Rebawood Dr. (DeRamo)





Headwall Clean Up










Point No. 5 Repairs













Wooden Bridge Slope Paving







CHANGE ORDER Ditch Rehab South Rebawood @ Atascosita Shores

February 20, 2020

Harris County MUD 132 C/O: Norton Rose Fulbright 1301 McKinney St, STE 5100 Houston, TX 77010 - 3031

Use mini excavator along west slopes to reshape and transition to new grade Place desilted material primarily on Northeast slope (Blue Areas) Hydromulch disturbed slopes (Already costed into original rehab work)

Green areas in aerial depict where flow lines have already been cleared/rehabbed

Sincerely,

SHANE STUCKEY
President

EXCLUDING ACTS OF UNCONTROLLABLE WEATHER, AND ASSUMING PROPER MAINTENANCE AFTER THE JOB, WE GUARANTEE OUR CLIENTS A SUCCESSFUL STAND OF GRASS

This proposal assumes ONE free mobilization, additional mobilizations at \$1,500.00

Proposal does not include long-term watering or maintenance of the project unless otherwise noted

THIS PROPOSAL WILL BE HONORED BY STUCKEY'S IF ACCEPTED WITHIN THIRTY (30) CALENDAR DAYS

Accepted this	day of	2020	TAX EXEMPT	YES _	NO				
Firm:			Title:						
Signature:			Print Name:						

P.O. Box 1204 Magnolia, Texas 77353 281-252-4727 office

www.4stuckeys.com

